

SEATTLE URBAN FORESTRY COMMISSION

Weston Brinkley (Position #3 – University), Chair • Sarah Rehder (Position #4 – Hydrologist), Vice-chair

Julia Michalak (Position #1 – Wildlife Biologist) • Elby Jones (Position #2 – Urban Ecologist - ISA)

Stuart Niven (Position #5 – Arborist – ISA) • Michael Walton (Position #6 – Landscape Architect – ISA)

Joshua Morris (Position #7 – NGO) • Blake Voorhees (Position #9 – Realtor)

Elena Arakaki (Position #10 – Get Engaged) • Whit Bouton (Position #11 – Environmental Justice - ISA)

Jessica Jones (Position #12 – Public Health) • Shari Selch (Position #13 – Community/Neighborhood)

The Urban Forestry Commission was established to advise the Mayor and City Council concerning the establishment of policy and regulations governing the protection, management, and conservation of trees and vegetation in the City of Seattle

Meeting notes

December 2, 2020, 3:00 p.m. – 5:00 p.m. Via Webex call (206) 207-1700 Meeting number: 146-794-2731

Meeting password: 1234

In-person attendance is currently prohibited per the Washington Governor's Proclamation 20-28. Meeting participation is limited to access by joining the meeting through a computer or telephone conference line.

Attending

<u>Commissioners</u> <u>Staff</u>

Weston Brinkley – Chair Sandra Pinto Urrutia - OSE

Sarah Rehder - Vice-Chair Patti Bakker - SPR

Elena Arakaki Mike Schwindeller - SPR Whit Bouton Christopher Williams - SPR

Julia Michalak

Josh Morris Public

Stuart Niven Steve Zemke

Shari Selch

Michael Walton

Absent- Excused

Elby Jones

Jessica Jones

Blake Voorhees

NOTE: Meeting notes are not exhaustive. For more details, listen to the digital recording of the meeting at: http://www.seattle.gov/urbanforestrycommission/meetingdocs.htm

Call to order: Weston called the meeting to order; read the land acknowledgement; the agenda and did roll call.

Land acknowledgement:

The UFC acknowledges that Seattle occupies traditional unceded lands of the Coast Salish peoples past and present. The UFC also acknowledges the Coast Salish people's stewardship of the area's trees and vegetation. We respect and honor their kinship with our urban forest and environment.

Public comment:

Steve Zemke: He sent to Sandra his comments on the UFMP to forward to the UFC. He also sent two links having to do with tree canopy. The tools he mentions helps analyze data related to the urban forest. Measures tree density and helps extract more information about Seattle's canopy cover. The technology also creates a height map which would allow to capture canopy volume. Very exciting technologies advancements having to do with urban tree canopy.

Adoption of November 4 and November 18 meeting notes - MOVED TO NEXT MEETING

Seattle Parks and Recreation updates: Cheasty, Viewpoints, Colman Park, and GSP

Christopher Williams, deputy Super-Intendent of Parks and Recreation provided a high-level update on SPR's current situation. SPR has been engaged in an effort to keep parks open and accessible to the public. They modified day-to-day operations as part of emergency response to COVID-19. Almost half of SPR staff has been focused on activities designed to keep Seattle's parks open and safe for community.

SPR before the outbreak:

- Mission: Seattle Parks and Recreation provides welcoming and safe opportunities to play, learn, contemplate and build community, and promotes responsible stewardship of the land. We promote healthy people, a healthy environment, and strong communities.
- Vision: healthy people, healthy environment, strong communities.
- 6,400 acres
- 485 parks
- 26 community centers, 8 indoor pools, 4 golf courses and much more
- Robust and vital recreation programs for people of all ages
- 900 full time employees organized in 7 divisions

SPR responding to the outbreak:

- New a sudden focus on City and region's response to impacts of COVID-19
- Activated already existing Incident Command team and Continuity of Operations Plan (emergency management).
- Normal functions transformed to Mission Essential Functions
- Part of citywide team, headed by Mayor, guided by public health data

Mission essential functions:

- Providing emergency shelter facilities and staffing
- Supporting emergency food programs
- Supporting emergency childcare for essential workers
- Financial management, including payroll, vendor payment
- Comfort station maintenance and cleaning
- Landslide/environmental hazard response
- HR support for all SPR employees
- Maintaining essential life safety systems
- Daily cleaning, litter and garbage removal
- Providing agency leadership/situational awareness
- Active asset management and maintenance
- Navigation Team outreach (homeless individuals).

SPR Viewpoints:

SPR provided a briefing to the UFC back in 2019. The department has a viewpoint designation policy (2006) and a vegetation management plan for 16 official viewpoints (2005). There is no current funding to maintain viewpoints. SPR convened a task force and they produced a set of recommendations in 2018. The recommendations included developing a plan to restore and maintain the viewpoints as well as develop a project to fund this work. This is going to be part future District funding. This is difficult, expensive work with significant safety considerations. Status of different viewpoints vary from those that are in good shape to those that have grown vegetation that is blocking views. An example of a viewpoint that has been well maintained over time is Kerry Viewpoint in Queen Anne. An example of a viewpoint that currently has overgrown vegetation is Belvedere Park in West Seattle. The Park District funding process is on hold for two years.

Cheasty Mountain Bike and Pedestrian Trail Project:

Mike Schwindeller is the manager for this project. The project has a long timeline. They are moving forward to obtain construction permits to begin building the trail in 2021. This is a pilot project and in order to address community concerns what was going to be a single-phase approach has been broken into two phases with both pedestrian and mountain bike trails:

- South Loop phase
 - o Plan finalized; SDCI permit pending
 - o Construction to begin Spring 2021
- North Loop phase
 - o Finalize plan in 2020-21
 - Construction likely to take place in 2022

There have been SEPA appeals to the North loop piece. They had a facilitated design session with community and will likely go into mediation to finalize alignment.

Colman Park

There have been several briefings on this project for the UFC both from the community group that began the work on a vegetation management plan for the park and from SPR staff. It took some time to reach agreement on management of the park, especially the upper slope. Most of this park is included in the Green Seattle Partnership program which is actively restoring several zones throughout the park. Invasive removal for the upper slope restoration began in the fall of 2018. Planting of native species began in 2019 and there will be ongoing slope protection efforts.

Green Seattle Partnership:

The team briefed the UFC in late 2017 as the team was finalizing the Strategic Plan update effort. At the time, the analysis showed that the project was on track to bring into the restoration process all the acres originally planned for by the original target timeline of 2025. During the first 10 years of the project, the partners had learned a lot about the effort required to complete restoration. The effort identified the need for additional analysis. In 2019 staff began to perform such additional analysis and respond to budget shifts. At that point, staff briefed the UFC and shared Council's SLI request on the program.

Statement of Legislative intent report:

In order to develop the report, SPR considered lessons learned and current challenges. This was also an opportunity to re-evaluate the program's components, consider the City and community investments and consider new priorities and long-term planning. This was also an opportunity to re-visioning, engaging with partners and community to identify and maximize full program benefits including increased focus on equity and job training programs.

The new analysis found that with baseline funding all acres could be enrolled in phase 1 of restoration by 2042 and reach phase 4 by 2048. The original plan included only 2,500 acres. The program has updated that number to 2,754 acres.

Program current outlook:

- Covid-19 has been a big impact in 2020 resulting in budget reductions
- 2021-2023 will continue to be impacted by the pandemic including volunteer engagement and ongoing reduced funding levels.

NOTE: Meeting notes are not exhaustive. For more details, especially the Q&A portion, please listen to the digital recording of the meeting at: http://www.seattle.gov/urbanforestrycommission/meetingdocs.htm

Chair and Vice-chair nominees

Weston and Sarah addressed the group. Weston encouraged people to consider running for either position. Elections will be held at the 12/9 meeting.

UFMP letter of recommendation - discussion continues and potential vote

The Commission discussed a first draft letter of recommendation about the draft Urban Forest Management Plan. Comments will be incorporated into a second draft by Josh with support from Julia and Elena. The new draft will be discussed at the 12/9 meeting.

Thank you letter to SDCI on RET presentation – MOVED TO NEXT MEETING

Public comment:

Steve Zemke: Would like to ask Sandra to share the email he sent today with comments on the UFMP. People don't read the past reports and he things that the current plan should include more details on the benefits of trees (they way the 2013 document did). He liked the action priorities mentioned on the 2013 plan and would recommend bringing that piece back. Terminology to support maximizing tree protection as the City works on updating the tree protection ordinance. Would urge that the UFC pushes for increasing the canopy cover goal and bring the date forward. Would also like to know if Sandra could share all the input received with the UFC so that they see what people are commenting on.

Sandra reiterated that the team's intention is to be fully transparent and post all the comments online besides producing a summary.

Adjourn: Weston adjourned the meeting.

Public input: (see next page and posted notes)

From: David Moehring <dmoehring@consultant.com>

Sent: Friday, November 27, 2020 7:40 AM

To: SCI_Code_Compliance <SCI_Code_Compliance@seattle.gov>; PRC <PRC@seattle.gov>

Cc: Pinto Urrutia, Sandra <Sandra.PintoUrrutia@seattle.gov>

Subject: Covering up the tree-crime scene 6754334-CN and 005294-19PA

CAUTION: External Email

Near completion in Seattle is a single-family lot with 1 house, 1 attached dwelling, and 1 backyard house just 8 feet away in Phinney at 536 N 67th St.

- This house+2 ADU is the same site TreePAC was contacted about on Oct 1, 2019 concerning a large tree in the process of being removed.
- Revealing the freshly cut large tree stump, the City of Seattle photographed the entire site with the permit application on Oct 10, 2019
- A few days later on October 18, an application for a permit was recorded.
- Months later, on January 9, 2020, Tony Shoffner ISA Certified Arborist #PN-0909A, wrote a report stating "No trees on site, so no tree protections are necessary."

This process of tree-removal-cover-up and post-documentation that no trees exist is a real travesty to the idea the building and land-use codes matter in Seattle. There are just good-ol-boyz laughing at what they can get away with.

An explanation from anyone involved in this would be appreciated.

Records show that no tree review was conducted.

David Moehring 312-965-0634

Public comments on October 2019 about large tree removed 3 days before a permit application was submitted for three dwellings on one single-family lot. Today, 2 car parking spaces are provided where the tree once stood. Permit #6754334-CN

Public Comment: D. Moehring 10-20- 2019	30 KB		CN Construction Permit
Public Comment: Niven 10282019	46	10/30/19 005294-	Building & Land Use Pre-
	KB	19PA	Application
Public Comment: Siems 10282019	47	10/30/19 005294-	Building & Land Use Pre-
	KB	19PA	Application
Public Comment: Thaler_10282019	48	10/30/19 005294-	Building & Land Use Pre-
	KB	19PA	Application
Public Comment: Thoe 10282019	49	10/30/19 005294-	Building & Land Use Pre-
	KB	19PA	Application

From Jan 9, 2020, Tony Shoffner ISA Certified Arborist #PN-0909A

<u>Arborist Report Cycle2</u> 105 KB 02/25/20 <u>6754334-CN-003</u> Upload Documents

SHOFFNER CONSULTING

6741 NE 182ND ST. UNIT C414 KENMORE, WA 98028 MOBILE: (206)755-9407 EMAIL: TONY@TONYSHOFFNER.COM

January 9, 2020

Roque Deherrera Phinney Cooper, LLC 400 112th Ave. NE. #400. Bellevue, WA 98004

RE: Tree Inventory report - 536 N. 67th, Seattle.

Roque:

This report is provided to address the recent inventory I conducted of the tree on the property at the address of 536 N. 67th St. in Seattle, WA. I visited the property recently to gather information on the trees. There are no trees off-site with drip lines that extend onto the property.

1.0 Tree Assessment Methods

I conducted visual, level 2 basic evaluations of all the trees according to ISA standards and based upon many years conducting such evaluations on trees in the Pacific Northwest. I oberserved trees up close to inspect conditions of the trunk and from afar to inspect conditions in the crowns. All assessments were conducted according to the methods specified in the ISA Tree Risk Assessment Manual and on nearly 20 years experience conducting such evaluations.

The investigations involved the gathering of the following information:

- Tree species
- Trunk diameter
- Crown spread diameter
- Location factors
- Health and condition notes (general level of vigor, defects, disease or pest problems)

The City of Seattle's regulations of trees are provided in DPD Director's Rule 16-2008 and in chapter 19.25 of the SMC.

2.0 Tree Inventory

There is currently no trees on this property, therefore, no tree retention or protection is required.

3.0 Use of This Report and Limitations

This report is provided to MGT Builders to address the City of Seattle's requirements for tree inventories on lots proposed for development. Natural decline and failure of trees

1

following development is not predictable, therefore, Shoffner Consulting and Tony Shoffner cannot be held liable for retained trees that die or fail prior to or following development of the property.

Cordially,

Tossil-

Tony Shoffner ISA Certified Arborist #PN-0909A

TRAQ



From: Stuart Niven To:

Cc: O"Brien, Mike; PRC; Pacheco, Abel; neighborhoodtreekeepers@gmail.com; seattle-tree-ordinance-working-

grouplists riseup.net; treepac, seattle@lists.riseup.net; Carolyn Rodenberg; Lynn Fitz-Hugh; Jessica Dixon-Horton; Anne Siems; Jan Katzenberger; Kaplan, Martin; sabrosio@comcast.net; ediebirk@gmail.com; carriefrankenburg@gmail.com; chuckaross@gmail.com; Betsyl.Ross@gmail.com; sarahconeill@gmail.com; Dihong Shao; sdeforest@fovrothschild.com; ilsnider2000@yahoo.com; Kim@kim-mulligan.com; mblums@gmail.com; judi@writeguru.com; astanko@comcast.net; carldahlman1@comcast.net;

browmail@nulifson.com; patti.loesche@gmail.com; bspinazze@sbcglobal.net; "Barbara Bernard" via Magnolia Tree Keepers - All messages; Pinto de Bader, Sandra; Durkan, Jenny; LEG. CouncilMembers; Bagshaw, Sally; Harrell, Bruce Gonzalez, Jorena; Herbold, Lisa; Juarez, Debora; Mosqueda, Teres; Sawant, Kshama; Holmes, Peter; Emery, Chanda; Pederson, Art; SCI. Code. Compilance; Humphries, Paul

Re: Oct 1 massive tree removed before DADU application 3 days later Subject:

Date: Monday, October 28, 2019 2:47:28 PM

CAUTION: External Email

I second David's comments and remain shocked at the number of 'exceptional' trees being removed illegally and without punishment, as well as how many trees are permitted for removal without question simply to allow developers to raze properties without having to create tree protection zones, or consider existing trees in their plans.

Trees do not need humans but humans need trees. No trees; humans die. It is that simple.

Since SDCI is managed by complaints, I submitted a complaint about the removal of the exceptional tree which is visible in David's attached photographs, and on Google Maps street view. It was a large native Western red cedar which was a valuable asset to the neighbourhood and it is now gone, forever. Seemingly the inspector who looked at the property could not see the tree. SDCI really needs to improve the way it looks at plans for development so that all sites are checked for trees or evidence of tree removals related to the development so that property owners can be punished for removing trees and encouraged to retain trees as per SMC 25.11 and DR16-2008.

Please hire more arborists that know what trees are and how important they are, so that arborists look at plans involving trees and can work with developers to protect trees rather than having reviewers who know nothing about trees rubber stamp every plan without regard for the trees on a site. The current management of development in Seattle is not sustainable.

Since SDCI is funded by fees for permits; may I suggest attaching a considerable fee for the removal of trees, so much so that developers will want to remove fewer or those who can afford to remove them, are at least paying back into the department so these fees can pay for more arborists and a better system of tree protection?!

Thank you and kind regards,

Stuart Niven, BA(Hons) PanorArborist ISA Certified Arborist PN-7245A & Tree Risk Assessment Qualification (TRAQ) Arborist on Seattle's Urban Forestry Commission www.panorarbor.com Tel/Text: 206 501 9659 WA Lic# PANORL*852P1

On Sun, Oct 20, 2019 at 8:45 AM David Moehring dmoehring@consultant.com wrote:

Yet another example that Seattle residents have been deceived and why a stronger tree ordinance and stronger enforcement are long overdue:

536 N 67TH ST

On Oct 1st 2019, TreePAC reported a massive tree in the process of being removed without a permit or any sign of a development. No reaction from the city except 'not my problem'.

Surprise, what shows up at the Department of Construction and Inspections just 3 days later after the tree chopping on October 4th is an DADU application along with several parking spaces being including within the area where the once massive environmental workhorse stood. In fact, the Department's recent EDMS record now clearly shows the stump of the removed casualty.

Primary Applicant: Akasha Whoolery has done many of these projects in the city of Seattle. Is this okay for our City stewards to look the other way? How will this be remedied for urban heat island, carbon sequestration, and natural habitats/ pathways?

This is an embarrassment.

David Moehring TreePAC Board member

Per http://web6.seattle.gov/dpd/edms/

Check out the Record 005294-19PA:

Preliminary Assessment Report 136 KB 10/17/19 005294-19PA Building & Land Use Pre-Application

Site Photos 36 MB 10/11/19 005294-19PA Building & Land Use Pre-Application

PASV Authorization Letter 18 KB 10/08/19 005294-19PA Building & Land

Use Pre-Application

PASV Authorization Letter 18 KB 10/08/19 005294-19PA Building & Land

Use Pre-Application

PASV Authorization Letter 18 KB 10/08/19 005294-19PA Building & Land

Use Pre-Application

Site Plan 105 KB 10/04/19

From: dmoehring@consultant.com <dmoehring@consultant.com>

Sent: Sunday, November 29, 2020 11:44 AM

To: PRC <PRC@seattle.gov>

Cc: Pinto Urrutia, Sandra <Sandra.PintoUrrutia@seattle.gov>; Treepac <Treepac@groups.outlook.com>

Subject: 2521 29TH AVE S

CAUTION: External Email

Thank you to SDCI, the owner and the architect for a design that retains at least 2 large trees on the parking lot site on 2521 29TH AVE S!

The only thing the arborist report seemed to mid is whether a combination of 8 trees 1-10 qualified as a tree grove. It also appears a cluster including an adjacent lot to the northeast might be considered for a grove.

David Moehring
TreePAC A Board member

T-Mobile 🖘 11:26 AM



Not Secure - web6.seattle.gov

MOUNT BAKERSVILLE ASSSSSSSSSSS EXCEPTIONAL TREE 250 BIKE ACCESS TO PROJECT SITE PEDESTRIAN VEHICULAR APPROACH FROM THE END OF 29TH AVE S

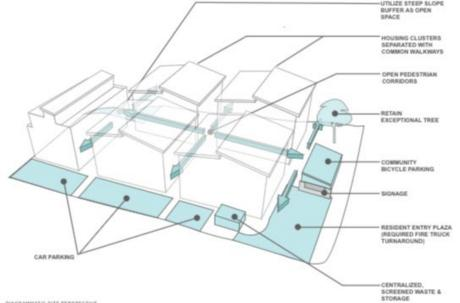
MOUNT BAKERSVILLE #3033511-LU inc

PROJECT SITE

CING

PUBLIC REALM:

is trash and recycle storage rehicular parking are located of use for all units. The site intrated is supported (Option 2G packet), CS1-B, CS1-D,



DIAGRAMMATIC SITE PERSPECTIVE

John Kenney

ISA Certified Arborist/ Municipal Specialist # PN-6601AM
ISA Tree Risk Qualified
Certificate in Stream Restoration
Certificate in Project Management
(206) 547-1177

John.kennev123@gmail.com





Tree Inventory

To: Dave Biddle

Blueprint Capital Services, LLC

Job Site: 2521 29th Ave S, Seattle WA Date: 12/19/2018 updated 4/9/19

Prepared By: John Kenney, Owner, Steep Slope Tree Consulting ISA Certified Arborist/ Municipal Specialist # PN-6601AM

Contents

Summary Assignment & Scope of Report Observations Conclusions Methods

Assumptions and Limiting Conditions

Summary

I was asked to produce a tree inventory report before proposed development. No site plan was reviewed. One exceptional tree (tree 10) and no exceptional grove onsite. One exceptional tree on adjacent property with encroaching dripline (tree 12). No trees over 24° in diameter onsite. No known street trees adjacent. The survey was updated and I went back on site to determine if any other trees were on site or adjacent encroaching 4/9/19

Assignment & Scope of Report

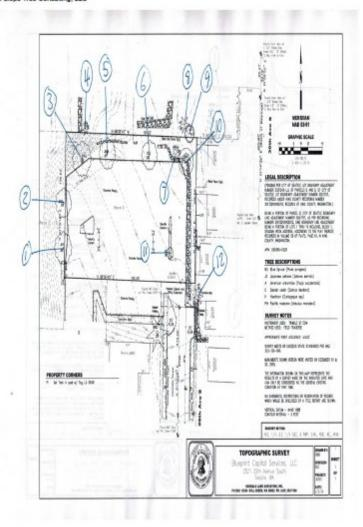
This report outlines the site inspections by John A. Kenney, of Steep Slope Tree Consulting, LLC. Observations

12/19/2018 Steep Slope Tree Consulting, LLC Tree # Species Size Inches Exceptional Drip line radius all sides unless noted in Condition (Poor, fair, good, excellent) 18 Fair Adjacent property's tree No Japanese zelkova Exceptional at 21 Zelkova serrata Japanese zelkova Zelkova serrata Fair Adjacent property's tree Exceptional at 21" No Fair Surface roots Japanese zelkova Exceptional at 21" Zelkova serrata Adjacent property's tree No Fair Estimate American arborvitae, Exceptional Thuja occcidentalis at 30° No Some twlg dieback Fair Japanese zelkova Exceptional at 21" Zelkova serrata No Exceptional at 21 Japanese zelkova Fair Zelkova serrata deodar cedar, Cedrus 8.8 No Fair Exceptional deodara at 30° Adjacent property's tree No Fair deodar cedar, Cedrus Exceptional at 30" deodara No Exceptional at 16" Estimate 13 Fair Adjacent property's tree hawthom, Cratagegus spp 10.1 At least 20% leaf Yes Fair Pacific madrone, 10 Exceptional at 6" dieback. Discarded oil from car maintenance Arbutus menziesti near tree. Old tree tag #9170. Ivy at base, remove and mulch. 11 Japanese zelkova Zelkova Fair Inadequate soil No Exceptional at 21" volume. Surface roots serrata 12 atlas cedar, 32 Yes Fair Adiacent tree. Exceptional at 30 Typical branch rip outs.

Conclusions

Cedrus atlanticaatlas

One exceptional tree (tree 10) and no exceptional grove onsite. One exceptional tree on adjacent property with encroaching dripline (tree 12). No trees over 24" in diameter onsite. No known street trees adjacent.



2521 29th Ave S

12/19/2018 Steep Slope Tree Consulting, LLC

John Kenney

Owner, Steep Slope Tree Consulting

ISA Certifled Arborist/ Municipal Specialist # PN-6601AM

ISA Tree Risk Qualified

Certificate in Stream Restoration

Certificate in Project Management

Methods

What I did do

I measured each numbered tree with a diameter tape. Tree height is only obtained for tree assessment, not for the tree inventory's. I did however note any observed defects, this includes

- The main stem or stems is inspected for decay, cavities, cracks, wounds and fruiting hodies
- The crown of the tree and branches were observed with the eye and if an abnormality was noticed I use binoculars.
- The root collar and area around the roots were observed. I look for damage and fruiting bodies. And if the original grade was recently changed.

Based on these factors a determination of condition is made. Four condition categories are described below, based on species traits.

- Excellent= free of defects and disease. Excellent structure and form for that species.
 The right tree for the location. Will be wind firm if isolated.
- Good=No significant structural defects, no disease concerns. Normal structure and canopy color. Suitable for location. Will be wind firm if isolated.
 Fair=Minor structural defects, not expected to contribute to failure in the near future, no
- Fair=Minor structural defects, not expected to contribute to failure in the near future, no disease concerns, moderate foliage density, cannot be isolated if in group, mostly suitable for location.
- Poor= major structural defects expected to fail in the near future, in decline, significant issues. Wrong species for space.

I followed City of Seattle regulations cited below.

Tree Measurement

"Measurement of Tree Diameter Diameter at breast height (dbh), which means the diameter of a tree trunk measured at 4.5 feet above average grade, is used in determining the diameter of existing trees. Where a tree has a branch(es) or swelling that interferes with measurement at 4.5 feet above average grade or where a tree tapers below this point, the diameter is measured at the most narrow point below 4.5 feet. For trees located on a slope, the 4.5 feet is measured from the average of the highest and lowest ground points or, on very steep slopes where this is not possible, the lowest practical point on the uphill side. Where a tree splits into several trunks close to ground level, the dbh for the tree is the square root of the sum of the dbh for each individual stem squared (example with 3 stems: dbh = square root [(stem1)2 +

2521 29th Ave S

12/19/2018 Steep Slope Tree Consulting, LLC

(stem2)2 +(stem3)2])*.(DPD 3)

Size Threshold

"I documented the diameter and species of each significant tree on site or close border tree. I then referenced The City of Seattle Director's rule 16-2008 and noted if any trees measured are Exceptional. I also followed the directors rule following statement.

5 of 6

"Trees with a diameter at breast height (dbh), defined in this rule, that is equal to or greater than the threshold diameters listed in Table 1 are considered exceptional unless they fail to meet the risk criteria discussed in the following section. For all species not listed in Table 1, the threshold diameter is 30" or 75% of the largest documented diameter for a tree of that species in Seattle, whichever is less, as noted in Trees of Seattle, 2nd edition by Arthur Lee Jacobson. If no tree diameter or circumference is listed in this source, the threshold diameter is 30" or 65% of the largest documented diameter for a tree of that species in Washington, whichever is less, as noted in Champion Trees of Washington State by Robert Van Pelt". (DPD 2)

Tree Grove

"A grove means a group of 8 or more trees 12" in diameter or greater that form a continuous canopy. Trees that are part of a grove shall also be considered exceptional unless they fail to meet the risk criteria discussed in the following section. Trees that are less than 12" in diameter that are part of a grove's continuous canopy cannot be removed if their removal may damage the health of the grove. Street trees shall not be included in determining whether a group of trees is a grove'. (DPD 2)

Risk Assessment

"Trees that meet the size threshold or grove definition discussed above shall be considered exceptional unless DPD finds that the tree or trees should be removed based on a risk assessment produced by a qualified professional. In making this determination, a qualified professional will consider crown size, structure, disease, past maintenance practice, potential damage to existing or future targets, risk mitigation options, and, when development is proposed, the likelihood of survival after construction. Red alders, black cottonwoods, and bitter cherries shall not be considered exceptional trees except as part of a grove".(DPD 3)

I then documented the diameter and species of each significant tree on site or close border tree. Border trees and trees on adjacent property's from the work site were estimated. Previous tree measurements and ID from the surveyor were ignored, locations were used.

I measured the drip lines of all Exceptional trees and most border trees. All tree diameter measurement in inches.

What I did not do

Shrubs defined in the book Trees and Shrubs by Philip Edinger and published by Sunset Books, were not measured because they are not considered trees. I did not use GPS or GIS.

I did not trespass.

I did not assess any tree for risk.

Assumptions and Limiting Conditions

 A Field examination of the site was made 12/19/2018. My observations and conclusions are as of that date. 2521 29th Ave S 6 of 6 12/19/2018

Steep Slope Tree Consulting, LLC

Any legal description provided to the consultant is assumed to be correct. It is assumed that this property is not in violation of any codes, statutes, ordinances, or other governmental regulations. No responsibility is assumed for legal matters.

- Care has been taken to obtain all information from reliable sources. However, the consultant can neither guarantee nor be responsible for the accuracy of information provided by others.
- The consultant shall not be required to give testimony or attend court by reason of this
 report unless subsequent contractual arrangements are made, including additional
 fees.
- This report and any values expressed herein represent the opinion of the consultant, and the consultant fee is in no way contingent upon the reporting of a specified value, a stipulated result, the occurrence of a subsequent event, nor upon any finding to be reported.
- All trees possess the risk of failure. Trees can fail at any time, with or without obvious defects, and with or without applied stress.
- 7. Drawings and information contained in this report may not be to scale and are intended to be used as points of reference only. The reproduction of information generated by other consultants is for coordination and ease of reference. Inclusion of such information does not constitute a representation by the consulting arborist, as to the sufficiency or accuracy of the information.
- Unless expressed otherwise, information in this report covers only items that were examined, and reflects the condition of those items at the time of inspection. The inspection is limited to visual examination of accessible items without laboratory analysis, dissection, excavation, probing, or coring, unless otherwise stated.
- There is no warranty or guarantee, expressed or implied, that problems or deficiencies of the plants or property in question may not arise in the future.
- 10. The consultant's role is only to make recommendations; actions or inaction's on the part of the client are not the responsibility of the consultant.
- 11. Loss or alteration of any part of this report invalidates the entire report.

From: David Moehring <dmoehring@consultant.com>

Sent: Sunday, November 29, 2020 1:53 PM

To: SCI_Code_Compliance <SCI_Code_Compliance@seattle.gov>; PRC <PRC@seattle.gov> **Cc:** Treepac@groups.outlook.com>; mattloharris@gmail.com; Pinto Urrutia, Sandra

<Sandra.PintoUrrutia@seattle.gov>; bakerstreetcommunitygroup@gmail.com

Subject: 1140 and 1142 NW 59TH ST

CAUTION: External Email

That's not the Seattle building code prohibit the removal of exceptional trees without a permit?

If so, it does not appear to be enforced for the address listed in the subject line within Ballard. Notices of Applications - 4 unit lots on parent lot of with 2 of 3 trees removed just before permit application. Address:1140 NW 59TH ST

Project:3037308-LU Area: North/Northwest Notice Date:11/23/2020

Project Description Land Use Application to subdivide one development site into two unit lots. The construction of residential units is under Project #6790325-CN. This subdivision of property is only for the purpose of allowing sale or lease of the unit lots. Development standards will be applied to the original parcel and not to each of the new unit lots. Comments may be submitted through:12/07/2020

with

Application for project 3037309-LU(Click for complete notice information)
Address:1142 NW 59TH STProject:3037309-LUArea: North/NorthwestNotice
Date:11/23/2020Project DescriptionLand Use Application to subdivide one
development site into two unit lots. The construction of residential units is under
Project #6790387-CN. This subdivision of property is only for the purpose of
allowing sale or lease of the unit lots. Development standards will be applied to
the original parcel and not to each of the new unit lots.

The submitted site plan fail to show the existence of the tree that may have been a city of Seattle exceptional tree. By the look at the stump and it's crown from aerial Imaging, it appears of the large removed tree was indeed exceptional and possibly removed as a condition of the sale of the property.

Also note that the criteria for subdivisions require the owner to consider the maximum retention of existingTrees.

I guess they won't have to worry about that if they have the trees removed before hand.

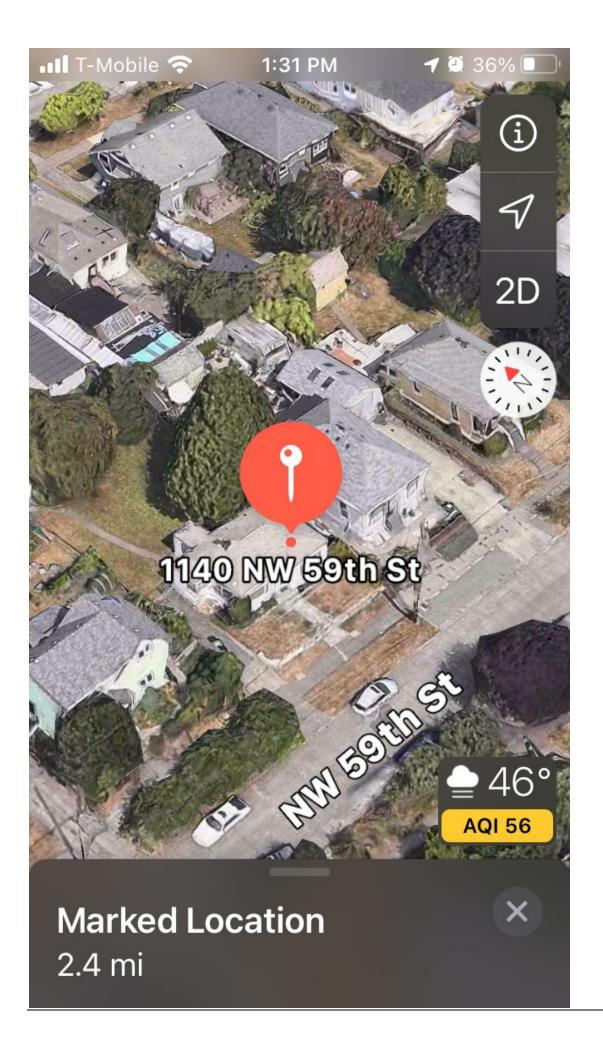
Please investigate if this warrants a fee per the directors role.

David Moehring



<u>Dmoehring@consultant.com</u>





From: Barbara Downward < lavender@mindspring.com>

Sent: Monday, November 30, 2020 3:16 PM

To: Pinto Urrutia, Sandra <Sandra.PintoUrrutia@seattle.gov>

Subject: tree legislation

CAUTION: External Email

thank you for the notice about new tree legislation. It is a lengthy document.

As a Seattle homeowner and former Seattle Park volunteer, I am acquainted with City of Seattle bureaucracy. I do not want to be subject to complaint driven regulation. If the City isn't able to adequately enforce a new regulation, I don't want that regulation.

We have 34 trees on our small City lot. Some are larger than 6" dbh. I hope for more carrots than sticks in new rules, like property tax reduction for a percentage of canopy cover over a lot. I think King County has rules like that.

good luck Sandra,

Barbara Downward

From: Forest Brooks <forest_74@comcast.net> Sent: Monday, November 30, 2020 3:23 PM

To: Pinto Urrutia, Sandra <Sandra.PintoUrrutia@seattle.gov>

Subject: Seattle's Tree's

CAUTION: External Email

As a twenty plus year resident of Fremont. living in Rich Beyers development he and Margaret built in 1978. He would be sick with the amount of urban canopy being downed for population density and profit. If he where with us he'd want to find a compromise that would retain the livability of the trees and that of our city.

But alas he's dead.

Forest Brooks

Sent from iPony

From: David Moehring <dmoehring@consultant.com>

Sent: Monday, November 30, 2020 11:13 PM

To: SCI_Code_Compliance <SCI_Code_Compliance@seattle.gov>

Cc: seattletreelossgooglegroups.com <seattletreeloss@googlegroups.com>

Subject: Photos of exceptional tree removed on Oct 1 2019 in order to provide 2 of 5 parking spaces for an


ADU and DADU Importance: High

CAUTION: External Email

Supplament to last week's and last year's complaint:

How was this large tree removed simply to provide parking for two cars off the alley?

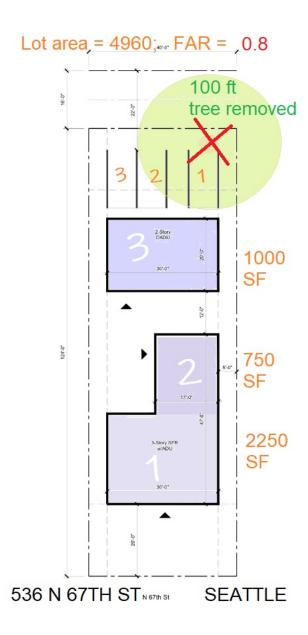
536 N 67th St











From: Stuart Niven <panorarbor@gmail.com>
Sent: Tuesday, December 1, 2020 8:32 AM

To: David Moehring <dmoehring@consultant.com>

Cc: SCI_Code_Compliance <SCI_Code_Compliance@seattle.gov>; seattletreelossgooglegroups.com
<seattletreeloss@googlegroups.com>; LEG_CouncilMembers <council@seattle.gov>; Durkan, Jenny
<Jenny.Durkan@seattle.gov>; Pinto Urrutia, Sandra <Sandra.PintoUrrutia@seattle.gov>; McGarry, Deborah
<Deborah.McGarry@seattle.gov>; Humphries, Paul <Paul.Humphries@seattle.gov>; Emery, Chanda
<Chanda.Emery@Seattle.gov>; Torgelson, Nathan <Nathan.Torgelson@seattle.gov>; DOT_SeattleTrees
<Seattle.Trees@seattle.gov>; PRC <PRC@seattle.gov>; Martha Baskin <mobaskin@earthlink.net>; Josh
Morris <Joshm@seattleaudubon.org>; Maria Batayola <mbjumpstart@msn.com>; Suzanne Grant
<suzgrant206@gmail.com>; info@DontClearcutSeattle.org; Treepac <Treepac@groups.outlook.com>; Thaler,
Toby <Toby.Thaler@seattle.gov>

Subject: Re: [TREE LOSS] Photos of exceptional tree removed on Oct 1 2019 in order to provide 2 of 5 parking spaces for an ADU and DADU

Thank you David,

Despite seeing this before, it is still incredibly shocking to see such a healthy, large, native Western red cedar being removed for nothing more than a measly parking space, not to mention how neither SDCI or a consulting arborist could find evidence of its existence, despite there being evidence in numerous photographs and on Google Maps.

Looking at the base of the tree, there is absolutely no indication of any internal problems with the tree which would suggest any future decline was imminent, meaning this was a fully functioning and beneficial organism, likely home to a myriad of lifeforms.

What is more disturbing, as SDCI continues to discuss options of the update to the Director's Rule for Exceptional Trees, is the clear L&I infractions being committed by the tree removal crew, which if this had been observed and reported in time, would have resulted in L&I site safety inspectors shutting down the operation. This crew is most likely an 'out of town' operation with potentially the incorrect level of insurance and L&I coverage to be working on trees. It is unlikely they have an ISA Certified Arborist on site or even in the 'company', which are all items which could be put into place by SDCI to ensure trees are only being pruned and removed by registered, licensed and insured companies, which can therefore be held accountable for their illegal actions.

As this situation clearly demonstrates, the healthy, exceptional cedar tree was not permitted for removal in relation to this development and so both the tree removal service and the property owner are in violation of SMC25.11 and DR 2008-16, so should be found in violation of this crime and fined accordingly. Evidence is evidence, whether or not it comes from an SDCI site inspector, who may or may not understand how to look for evidence of the existence of large and 'protected' trees.

Large, healthy trees, including native conifers are being removed on a daily basis, many of them without permits and it is not a surprise why, as tree removal companies know they can come into Seattle and remove a tree in a matter of hours and even if they leave a huge stump as evidence, they are not being found in violation.

I recently read an article (https://www.theguardian.com/law/2020/nov/30/international-lawyers-draft-plan-to-criminalise-ecosystem-destruction) about a group of international lawyers who are seeking to start taking companies to international courts for 'ecocide' if and when they destroy the environment for profit and selfish gain, which gives me hope that in time this will expand to taking countries, states, counties and even municipalities to the same courts for wanton destruction of the environment.

Seattle can and must do better. There are only so many of these amazing trees left in the City and how embarrassing it will be when our leaders are the ones having to defend their (in)actions in an international tribunal because the last 'exceptional' tree in Seattle has declined because it finally succumbed to the stresses of climate change which could have been prevented if only one action had been carried out; place an immediate moratorium on all tree removals until a comprehensive and practical tree protection ordinance can be implemented and enforced?

Step One; development must adhere to the same rules as 'regular' property owners. The fact this is not the case is the biggest, single reason we are losing trees by the thousands annually. Profit for the few, to the detriment of all does not make sense and it is not sustainable.

Children understand the need for trees, so why cannot our decision making adults. It truly is embarrassing.

Thank you and kind regards,

Stuart Niven, BA (Hons)

PanorArborist

www.panorarbor.com

ISA Certified Arborist PN-7245A & Tree Risk Assessment Qualification (TRAQ)


Arborist on Seattle Audubon Society Conservation Committee

Arborist on Seattle's Urban Forestry Commission

Board Member of TreePAC

WA Lic# PANORL*852P1 (Click to link to WA L&I's Verify a Contractor Page)

On Mon, Nov 30, 2020 at 11:12 PM David Moehring dmoehring@consultant.com wrote: Supplament to last week's and last year's complaint: How was this large tree removed simply to provide parking for two cars off the alley? 536 N 67th St









__

======

Help support TreePAC's efforts to create a stronger tree ordinance, more informed residents, and more informed City Officials.

Guide to save trees before it is too late:

https://treepac.org/step-by-step-saving-seattle-trees-guide-new/

Donate to non-profit TreePAC:

https://donorbox.org/support-treepac-and-seattle-s-urban-forest?

You received this message because you are subscribed to the Google Groups "SeattleTreeLoss" group. To unsubscribe from this group and stop receiving emails from it, send an email to seattletreeloss+unsubscribe@googlegroups.com.

To view this discussion on the web visit https://groups.google.com/d/msgid/seattletreeloss/trinity-57cb2598-edea-4b05-a280-ef5f31e160b1-1606806770307%403c-app-mailcom-lxa14----

From: Maria Batayola <mbjumpstart@msn.com>

Sent: Friday, December 4, 2020 2:31 PM

To: Durkan, Jenny <Jenny.Durkan@seattle.gov>; Aguirre, Jesús <Jesus.Aguirre@seattle.gov>; Andrea Akita <aakita2seattle@gmail.com>; Finn Coven, Jessica <Jessica.FinnCoven@seattle.gov>; Pinto Urrutia, Sandra <Sandra.PintoUrrutia@seattle.gov>

Subject: RESENT Preserving the Sensitive Area Heartland of Cheasty Greenspace in Beacon Hill

CAUTION: External Email

Attached and noted below is the letter for your convenience.

December 4, 2020

Mayor Jenny Durkan

Jesus Aguirre, Dept. of Parks and Recreation Superintendent

Andrea Akita, Board of Park Commissioners Co-Chair and Metropolitan Park District Board member

Jessica Finn-Coven, Office of Sustainability & Environment Director

Sandra Pinto Urrutia, Urban Forestry Commission Coordinator

Re: Preserving the Sensitive Area Heartland of Cheasty Greenspace

Honorable Mayor Durkan, Ms. Finn-Coven, Mr. Aguirre, Ms. Akita and Ms. Pinto-Urrutia,

We from the Beacon Hill Council are writing you to inform you of our strong interest in preserving and protecting the "Heartland" of Cheasty Greenspace for Beacon Hill residents, neighbors, and visitors. The Heartland is about 8-10 acres of high-quality vegetation and wildlife habitat area located in the 56-acre Cheasty Greenspace. The 2003 Sheldon and Associates Vegetation Management Plan for Cheasty Greenspace identified the Heartland as containing a large swath of quality habitat covered with 85% or more diverse native plants and trees with watercourses and 4 (of the 11 in Cheasty GS) wetlands to provide habitat for insects, birds and wildlife. Trees include "Bigleaf maple with Red Alder and Black Cottonwood in moister areas...".

In 2013 the Parks Department started planning a mountain bike pilot project in Beacon Hill Cheasty Greenspace that will be a model for development of other mountain bike trails in greenspaces throughout the City. The Friends of Cheasty Beacon Hill residents have been involved in this protracted process with Parks to preserve and protect the Cheasty Greenspace. They are in currently engaged in mediation. In the spirit of collaboration, they agreed to a mountain bike trail and walking path on the south side of Cheasty Greenspace where the quality of the habitat is lower and have reduced their goal to preserving and protecting the Heartland on the north side of Cheasty Greenspace.

On November 10, 2020, the Beacon Hill Council voted to support the preservation and protection of the Cheasty Heartland based on 1) our mission to "advocate for a welcoming, diverse and <u>healthy</u> Beacon Hill community neighborhood" and 2) our adopted El Centro De La Raza' environmental justice Air & Noise Pollution Community Action Plan (CAP) that calls for planting and preserving trees to filtrate harmful air and noise pollution from land and aircraft emissions. We are a BIPOC community with 72% people of color with 44% immigrants and refugees.

We ask that Parks take our request seriously by ensuring that resulting mediation agreement for the northern side of Cheasty Greenspace uses the best sensitive areas preservation practices, creatively meets the interests

of all parties, and preserves the Heartland. Please feel free to contact me at 206 293 2951. Stay safe/healthy. Salamat po in advance.

Sincerely,

Maria Batayola, Chair

c: Beacon Hill City CM Hon. Lorena Gonzalez, Tammy Morales and Teresa Mosqueda Sarah Welch and Kathy Colombo, Friends of Cheasty (Beacon Hill) Beacon Hill Council Board of Directors

You received this message because you are subscribed to the Google Groups "Beacon Hill Council Board of Directors" group.

To unsubscribe from this group and stop receiving emails from it, send an email to BHC-Directors-unsubscribe@googlegroups.com.

To view this discussion on the web visit https://groups.google.com/d/msgid/BHC-Directors/MW3PR16MB39151A0C2DDF06AE50A23251A8F10%40MW3PR16MB3915.namprd16.prod.outlook.com----

December 4, 2020

Mayor Jenny Durkan

Jesus Aguirre, Dept. of Parks and Recreation Superintendent
Andrea Akita, Board of Park Commissioners Co-Chair and Metropolitan Park District Board member
Jessica Finn-Coven, Office of Sustainability & Environment Director
Sandra Pinto Urrutia, Urban Forestry Commission Coordinator

Re: Preserving the Sensitive Area Heartland of Cheasty Greenspace

Honorable Mayor Durkan, Ms. Finn-Coven, Mr. Aguirre, Ms. Akita and Ms. Pinto-Urrutia,

We from the Beacon Hill Council are writing you to inform you of our strong interest in preserving and protecting the "Heartland" of Cheasty Greenspace for Beacon Hill residents, neighbors, and visitors. The Heartland is about 8-10 acres of high-quality vegetation and wildlife habitat area located in the 56-acre Cheasty Greenspace. The 2003 Sheldon and Associates Vegetation Management Plan for Cheasty Greenspace identified the Heartland as containing a large swath of quality habitat covered with 85% or more diverse native plants and trees with watercourses and 4 (of the 11 in Cheasty GS) wetlands to provide habitat for insects, birds and wildlife. Trees include "Bigleaf maple with Red Alder and Black Cottonwood in moister areas...".

In 2013 the Parks Department started planning a mountain bike pilot project in Beacon Hill Cheasty Greenspace that will be a model for development of other mountain bike trails in greenspaces throughout the City. The Friends of Cheasty Beacon Hill residents have been involved in this protracted process with Parks to preserve and protect the Cheasty Greenspace. They are in currently engaged in mediation. In the spirit of collaboration, they agreed to a mountain bike trail and walking path on the south side of Cheasty Greenspace where the quality of the habitat is lower and have reduced their goal to preserving and protecting the Heartland on the north side of Cheasty Greenspace.

On November 10, 2020, the Beacon Hill Council voted to support the preservation and protection of the Cheasty Heartland based on 1) our mission to "advocate for a welcoming, diverse and healthy Beacon Hill community neighborhood" and 2) our adopted El Centro De La Raza' environmental justice Air & Noise Pollution Community Action Plan (CAP) that calls for planting and preserving trees to filtrate harmful air and noise pollution from land and aircraft emissions. We are a BIPOC community with 72% people of color with 44% immigrants and refugees.

We ask that Parks take our request seriously by ensuring that resulting mediation agreement for the northern side of Cheasty Greenspace uses the best sensitive areas preservation practices, creatively meets the interests of all parties, and preserves the Heartland. Please feel free to contact me at 206 293 2951. Stay safe/healthy. Salamat po in advance.

Sincerely,

Maria Batayola, Chair

 Beacon Hill City CM Hon. Lorena Gonzalez, Tammy Morales and Teresa Mosqueda Sarah Welch and Kathy Colombo, Friends of Cheasty (Beacon Hill) Beacon Hill Council Board of Directors

From: Kathy Capalener <capalener@comcast.net>

Sent: Monday, December 7, 2020 3:07 PM

To: Pinto Urrutia, Sandra <Sandra.PintoUrrutia@seattle.gov>

Subject: Please Protect Seattle's Trees

Sandra Pinto de Bader,

Seattle's trees and urban forest are vital to keeping our city healthy and livable. Trees and the urban forest comprise a vital green infrastructure. Trees reduce air pollution, storm water runoff and climate impacts like heat island effects, while providing essential habitat for birds and other wildlife. They are important for the physical and mental health of our residents.

Seattle's rapid growth and an outdated tree ordinance are reducing these beneficial effects as trees are removed and not replaced. It is urgent to act now to stop this continued loss of trees, particularly large mature trees and tree groves. It is important to promote environmental equity as trees are replaced.

Please update Seattle's Tree Protection Ordinance as recommended in the latest draft by the Seattle Urban Forestry Commission.

Here are the key provisions that need to be in the updated tree ordinance:

- 1. Expand the existing Tree Removal and Replacement Permit Program, including 2-week public notice and posting on-site, as used by the Seattle Department of Transportation (SDOT) to cover all Significant Trees (6" and larger diameter at breast height (DBH)) on private property in all land use zones, both during development and outside development.
- 2. Require the replacement of all Significant Trees removed with trees that in 25 years will reach equivalent canopy volume either on site or pay a replacement fee into a City Tree Replacement and Preservation Fund. Allow the Fund to also accept fines, donations, grants and set up easements.
- 3. Retain current protections for Exceptional Trees and reduce the upper threshold for Exceptional Trees to 24" DBH, protect tree groves and prohibit Significant Trees being removed on undeveloped lots.
- 4. Allow removal of no more than 2 Significant non-Exceptional Trees in 3 years per lot outside development
- 5. Establish one citywide database for applying for Tree Removal and Replacement Permits and to track changes in the tree canopy.
- 6. Post online all permit requests and permit approvals for public viewing.
- 7. Expand SDOT's existing tree service provider's registration and certification to register all

Tree Service Providers (arborists) working on trees in Seattle.

8. Provide adequate funding in the budget to implement and enforce the updated ordinance.

Kathy Capalener capalener@comcast.net

2207 N 80th St

Seattle, Washington 98103

From: Peyton Mays <info@email.actionnetwork.org>

Sent: Wednesday, December 9, 2020 10:54 AM

To: Pinto Urrutia, Sandra <Sandra.PintoUrrutia@seattle.gov>

Subject: Please Strengthen Seattle's Tree Ordinance

CAUTION: External Email

Sandra Pinto de Bader,

Seattle's trees and urban forest are vital to keeping our city healthy and livable. Trees and the urban forest comprise a vital green infrastructure. Trees reduce air pollution, storm water runoff and climate impacts like heat island effects, while providing essential habitat for birds and other wildlife. They are important for the physical and mental health of our residents.

Seattle's rapid growth and an outdated tree ordinance are reducing these beneficial effects as trees are removed and not replaced. It is urgent to act now to stop this continued loss of trees, particularly large mature trees and tree groves. It is important to promote environmental equity as trees are replaced.

Please update Seattle's Tree Protection Ordinance as recommended in the latest draft by the Seattle Urban Forestry Commission.

Here are the key provisions that need to be in the updated tree ordinance:

1. Expand the existing Tree Removal and Replacement Permit Program, including 2-week public notice and posting on-site, as used by the Seattle Department of Transportation (SDOT) – to cover all Significant Trees (6" and larger diameter at breast height (DBH)) on private property in all land use zones, both during development and outside development.

2. Require the replacement of all Significant Trees removed with trees that in 25 years will

reach equivalent canopy volume – either on site or pay a replacement fee into a City Tree

Replacement and Preservation Fund. Allow the Fund to also accept fines, donations, grants

and set up easements.

3. Retain current protections for Exceptional Trees and reduce the upper threshold for

Exceptional Trees to 24" DBH, protect tree groves and prohibit Significant Trees being

removed on undeveloped lots.

4. Allow removal of no more than 2 Significant non-Exceptional Trees in 3 years per lot

outside development

5. Establish one citywide database for applying for Tree Removal and Replacement Permits

and to track changes in the tree canopy.

6. Post online all permit requests and permit approvals for public viewing.

7. Expand SDOT's existing tree service provider's registration and certification to register all

Tree Service Providers (arborists) working on trees in Seattle.

8. Provide adequate funding in the budget to implement and enforce the updated ordinance.

Peyton Mays

peytonmays@outlook.com

2131 NE 81ST PL.

Seattle, Washington 98115

From: Anna Pedroso <info@email.actionnetwork.org>

Sent: Wednesday, December 9, 2020 1:37 PM

To: Pinto Urrutia, Sandra <Sandra.PintoUrrutia@seattle.gov>

Subject: Please Update Seattle's Tree Ordinance

CAUTION: External Email

Sandra Pinto de Bader,

Seattle's trees and urban forest are vital to keeping our city healthy and livable. Not only are

they important for slowing climate change, they also benefit human health and mental well-

being. Moreover, it has been proven time and again that tree loss disproportionately affects

lower-income neighborhoods. This is known as the "urban canopy gap." According to Jad

39

Daley, president and CEO of American Forests, "A map of tree cover in virtually any city in America is also effectively a map of income and race."

Seattle's rapid growth and an outdated tree ordinance are reducing all beneficial effects as trees are removed and not replaced. It is urgent to act now to stop this continued loss of trees, particularly large mature trees and tree groves. It is important to promote environmental equity as trees are replaced.

Please update Seattle's Tree Protection Ordinance as recommended in the latest draft by the Seattle Urban Forestry Commission.

Here are the key provisions that need to be in the updated tree ordinance:

- 1. Expand the existing Tree Removal and Replacement Permit Program, including 2-week public notice and posting on-site, as used by the Seattle Department of Transportation (SDOT) to cover all Significant Trees (6" and larger diameter at breast height (DBH)) on private property in all land use zones, both during development and outside development.
- 2. Require the replacement of all Significant Trees removed with trees that in 25 years will reach equivalent canopy volume either on site or pay a replacement fee into a City Tree Replacement and Preservation Fund. Allow the Fund to also accept fines, donations, grants and set up easements.
- 3. Retain current protections for Exceptional Trees and reduce the upper threshold for Exceptional Trees to 24" DBH, protect tree groves and prohibit Significant Trees being removed on undeveloped lots.
- 4. Allow removal of no more than 2 Significant non-Exceptional Trees in 3 years per lot outside development
- 5. Establish one citywide database for applying for Tree Removal and Replacement Permits and to track changes in the tree canopy.
- 6. Post online all permit requests and permit approvals for public viewing.
- 7. Expand SDOT's existing tree service provider's registration and certification to register all Tree Service Providers (arborists) working on trees in Seattle.

8. Provide adequate funding in the budget to implement and enforce the updated ordinance.

Anna Pedroso anna.pedroso02@gmail.com 3815 35th Ave. W

Seattle, Washington 98199