

GREEN LAKE AREA PAVING PROJECTS

FACT SHEET April 2017

PROJECT DESCRIPTION

Starting as soon as 2019, we'll pave arterial streets in the Green Lake and Wallingford communities. Paving projects create opportunities to improve street safety and move people and goods more efficiently in a growing Seattle.

See map on reverse.

PROJECT BACKGROUND

Arterial streets are primary routes for moving people and goods through the city, and connecting neighborhoods and business districts to one another and the regional transportation network.

Each year, we pave arterial streets in poor condition to make them safer, smoother, and to extend their useful life. Keeping our transportation system in a good state of repair helps lower the cost of future maintenance.

We prioritize paving based on pavement condition, traffic volume, geographic equity, cost, and opportunities for grants or coordination with other projects in the area.



E Green Lake Way N & N 63rd St (looking north)

INFORMATION & CONTACT www.seattle.gov/transportation/greenlakepaving.htm Dan Anderson (206) 684-8105 | greenlakepaving@seattle.gov



2018 Paving Projects public meeting

LEARN MORE & TELL US WHAT YOU THINK

We're committed to engaging with your community and understanding your needs. We'll use your feedback, data, and our citywide transportation plans to come up with updated street designs where appropriate.

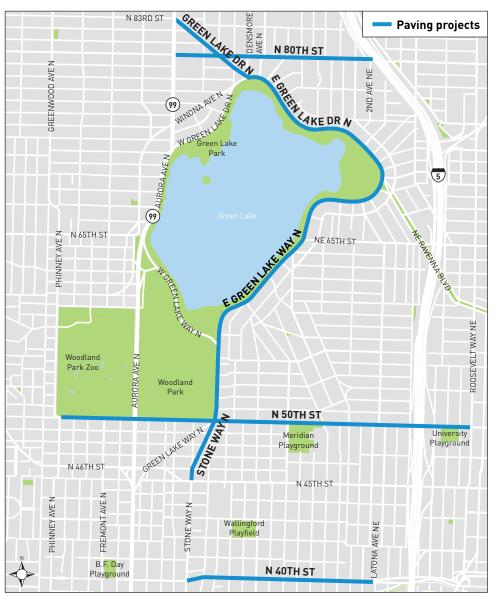
Now is the time to get involved. Visit our website to learn more about the project, upcoming outreach events, see up-to-date info, and subscribe to our email list.

Visit: www.seattle.gov/transportation/ greenlakepaving.htm

These projects are funded by the 9-year Levy to Move Seattle, approved by voters in 2015. Learn more about the levy at www.seattle.gov/LevytoMoveSeattle.



Seattle Department of Transportation MOVE SEATTLE



GREEN LAKE AREA PAVING PROJECTS MAP

GREEN LAKE PAVING LOCATIONS

- N 40th St: Stone Way N Latona Ave NE
- N 50th St: Phinney Ave N Roosevelt Way NE
- Stone Way N: N 45th St N 50th St
- E Green Lake Way N & E Green Lake Dr N: N 50th St - Densmore Ave N
- Green Lake Dr N: Densmore Ave N -Aurora Ave N
- N 80th St: Aurora Ave N I-5

The City of Seattle paves several major streets across the city every year, including some in your neighborhood as soon as 2019. Tell us how we might make changes to these streets (see map) to better serve your needs. To request translation of these materials call (206) 684-8105.

La ciudad de Seattle pavimenta las calles cada año, incluyendo algunas de su vecindario. Díganos cómo podríamos cambiar las calles que se pavimentarán en 2019 (véase el mapa) para satisfacer mejor sus necesidades. Para solicitar la traducción de este material llame al (206) 684-8105.

西雅圖市每年都進行鋪路工程,其中包括一些您所在 地區的街道。請告訴我們如何透過修改2019年計劃鋪 設的路線(請參看地圖)來更好地滿足您的需求。如 需這些資料的譯文,或是在會議時需要口譯服務,請 致電(206) 684-8105。

GREEN LAKE AREA PAVING & SAFETY PROJECTS

GREEN LAKE & STONE WAY N OVERVIEW MAP





1 Green Lake Dr N: Aurora Ave N – Densmore Ave N 2 E Green Lake Dr N: Densmore Ave N – NE Ravenna Blvd 3 E Green Lake Way N: NE Ravenna Blvd – W Green Lake Way N Green Lake Way N: W Green Lake Way N – N 50th St 5 Stone Way N: N 50th St – 45th St

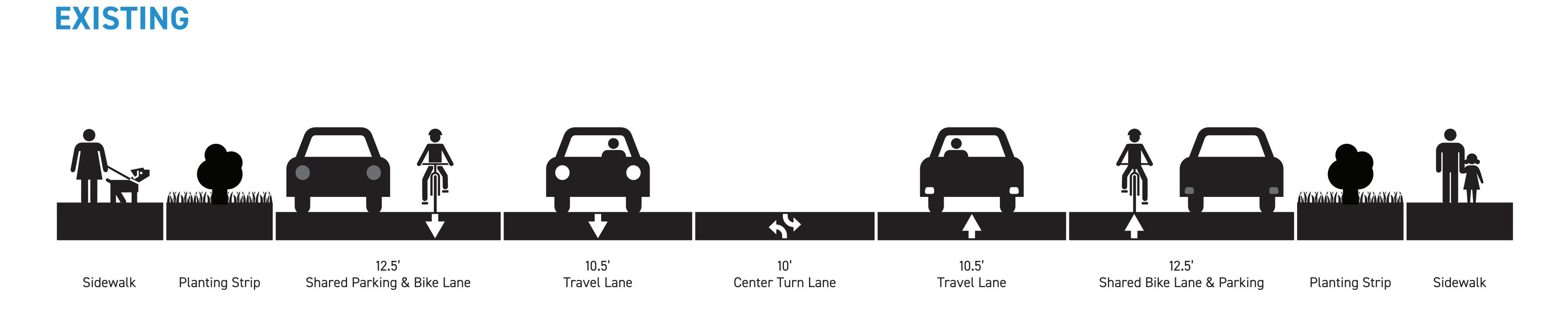




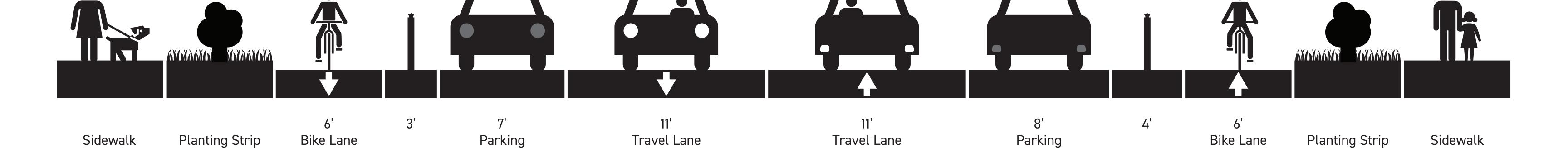
GREEN LAKE AREA PAVING & SAFETY PROJECTS



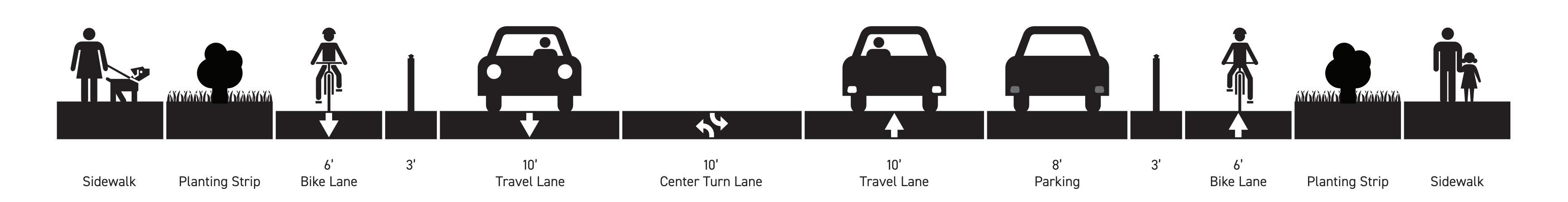
Green Lake Dr N: Aurora Ave N – Densmore Ave N (56')



PROPOSAL A



PROPOSAL B



NOTES: Cross sections are looking north.

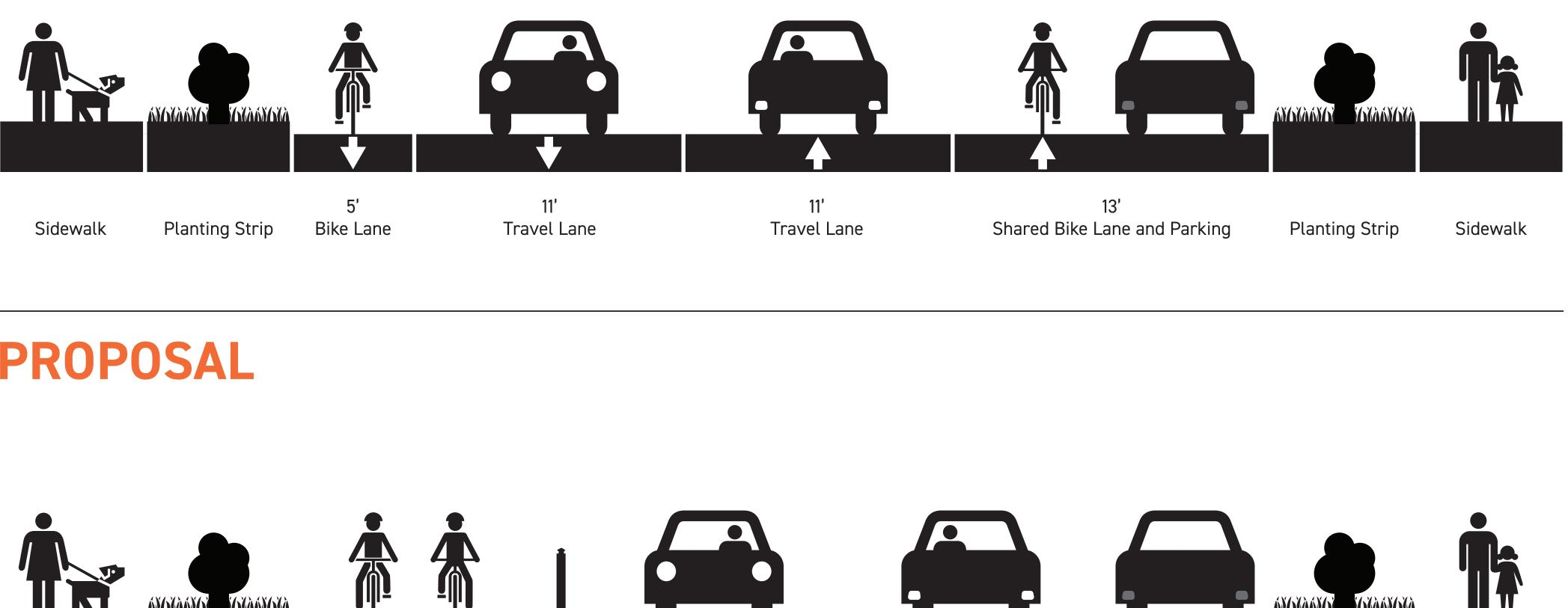
Street configurations at intersections may look different than cross sections shown. Sidewalk and planting strip widths vary along the corridor.



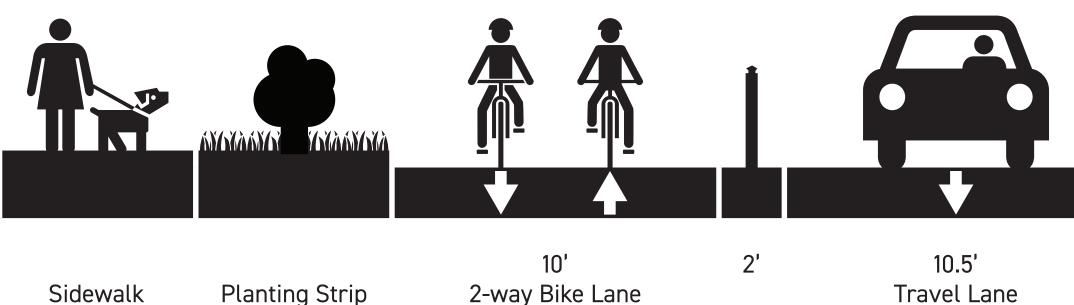
MAY 2017

2 SEGMENT 2 PROPOSAL E Green Lake Dr N: Densmore Ave N -NE Ravenna Blvd (40')

STING



PROPOSAL



NOTES: *Cross sections are looking north.* Street configurations at intersections may look different than cross sections shown. Sidewalk and planting strip widths vary along the corridor.

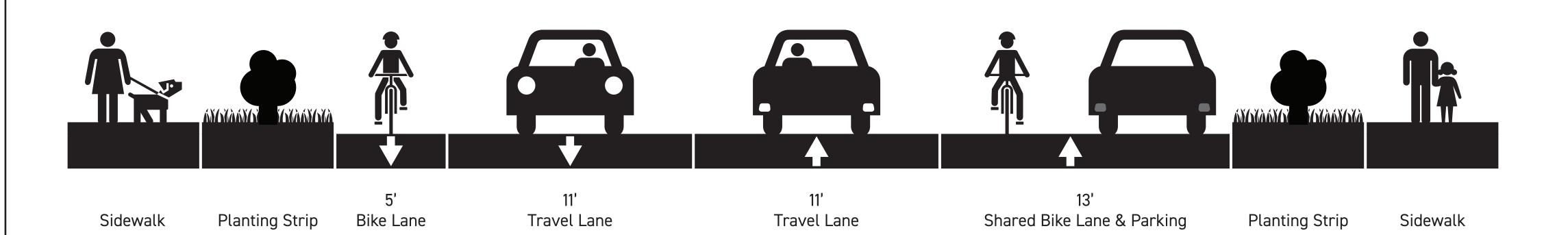


10.5' Travel Lane Parking Planting Strip Sidewalk

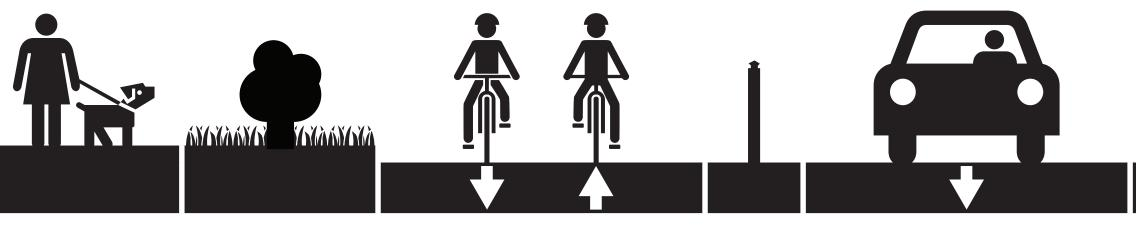
GREEN LAKE AREA PAVING & SAFETY PROJECTS

3 SEGMENT 3 PROPOSAL E Green Lake Way N: NE Ravenna Blvd – W Green Lake Way N (40')

EXISTING



PROPOSAL



Sidewalk


Planting Strip

10' 2-way Bike Lane



10' Travel Lane





10' Travel Lane

7' Parking **XXXXXXXXX**

Planting Strip

Sidewalk

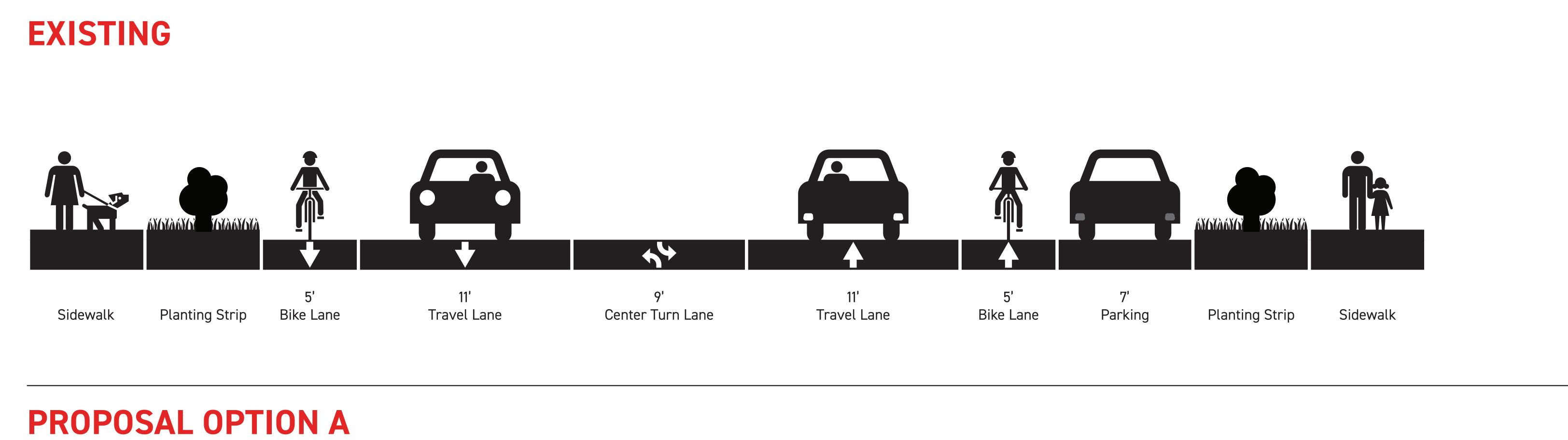





GREEN LAKE AREA PAVING & SAFETY PROJECTS

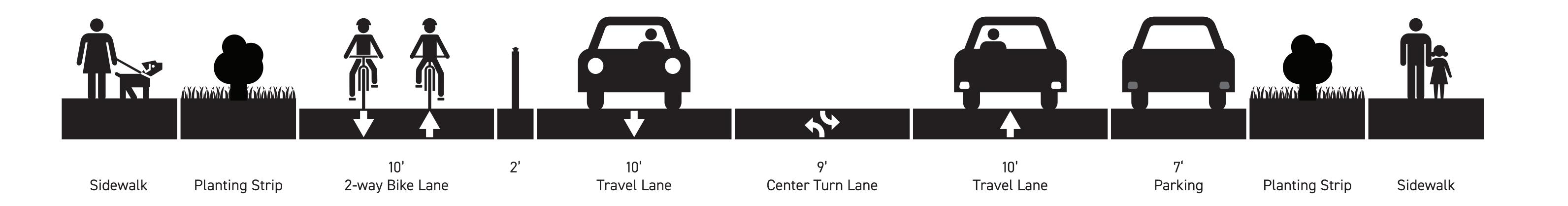


Green Lake Way N: W Green Lake Way N – N 50th St (48')





PROPOSAL OPTION B



NOTES: Cross sections are looking north.

Street configurations at intersections may look different than cross sections shown. Sidewalk and planting strip widths vary along the corridor.



The Levy to M&VE SEATTLE

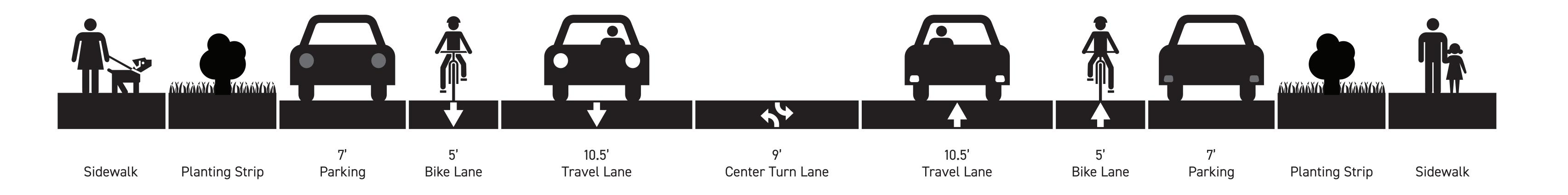
MAY 2017

GREEN LAKE AREA PAVING & SAFETY PROJECTS

5 SEGMENT 5 PROPOSAL

Stone Way N: N 50th St – 45th St (54')





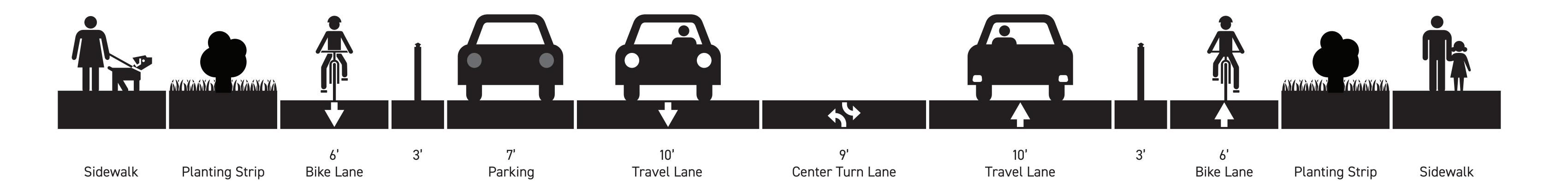
PROPOSAL OPTION A



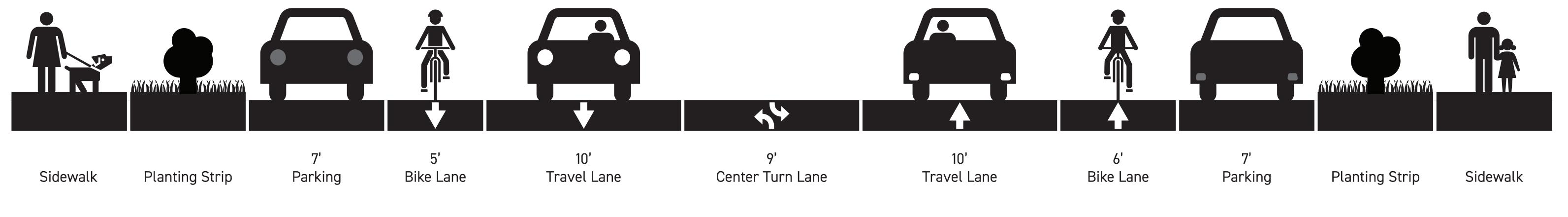
6' 3' 11' 7' 3' 6' <u><u><u></u></u></u>

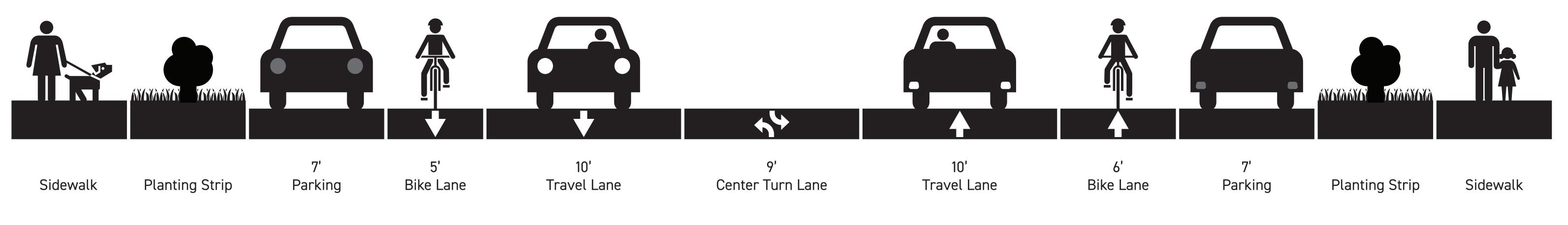
Sidewalk	Planting Strip	Bike Lane	Parking	Iravel Lane	Iravel Lane	Parking	Bike Lane	Planting Strip	Sidewalk

PROPOSAL OPTION B



PROPOSAL OPTION C





NOTES: Cross sections are looking north.

Street configurations at intersections may look different than cross sections shown.

Sidewalk and planting strip widths vary along the corridor.



The Levy to MOVE SEATTLE



SW AVALON WAY & 35TH AVE SW PAVING PROJECT

FACT SHEET April 2017

PROJECT DESCRIPTION

Starting as soon as 2019, we'll pave SW Avalon Way and a short segment of 35th Ave SW, following completion of the Fauntleroy Way SW Boulevard Project.

Paving projects create opportunities to improve street safety and move people and goods more efficiently in a growing Seattle.

See map on reverse.

PROJECT BACKGROUND

Arterial streets are primary routes for moving people and goods through the city and connecting neighborhoods and business districts to one another and the regional transportation network.

Each year, we pave arterial streets in poor condition to make them safer, smoother, and to extend their useful life. Keeping our transportation system in a state of good repair helps lower the cost of future maintenance.

We prioritize paving based on pavement condition, traffic volume, geographic equity, cost, and opportunities for grants or coordination with other projects in the area.



Paving location as early as 2019



Sharing information at an outreach event

LEARN MORE & TELL US WHAT YOU THINK

We're committed to engaging with your community and understanding your needs. We'll use your feedback, data, and our citywide transportation plans to come up with updated street designs where appropriate.

Now is the time to get involved. Visit our website to learn more about the project, upcoming outreach events, see upto-date info, and subscribe to our email list.

Visit: www.seattle.gov/transportation/ avalonpaving.htm

This project is funded by the 9-year Levy to Move Seattle, approved by voters in 2015. Learn more about the levy at www.seattle.gov/LevytoMoveSeattle.

INFORMATION & CONTACT www.seattle.gov/transportation/avalonpaving.htm Dan Anderson (206) 684-8105 | avalonpaving@seattle.gov



Seattle Department of Transportation MCVE SEATTLE

WEST SEATTLE PAVING PROJECTS MAP



WEST SEATTLE PAVING LOCATIONS

- SW Avalon Way: SW Spokane St 35th Ave SW
- 35th Ave SW: SW Avalon Way SW Alaska St



The City of Seattle paves several major streets across the city every year, including some in your neighborhood as soon as 2019. Tell us how we might make changes to these streets (see map) to better serve your needs. To request translation of these materials call (206) 684-8105.

La ciudad de Seattle pavimenta las calles cada año, incluyendo algunas de su vecindario. Díganos cómo podríamos cambiar las calles que se pavimentarán en 2019 (véase el mapa) para satisfacer mejor sus necesidades. Para solicitar la traducción de este material llame al (206) 684-8105.


西雅圖市每年都進行鋪路工程,其中包括一些您所在地區的 街道。請告訴我們如何透過修改2019年計劃鋪設的路線(請參看地圖)來更好地滿足您的需求。如 需這些資料的譯 文,或是在會議時需要口譯服務,請 致電(206) 684-8105。

Dexter Ave N after 2011 paving

EXISTING CROSS-SECTIONS: SW AVALON WAY





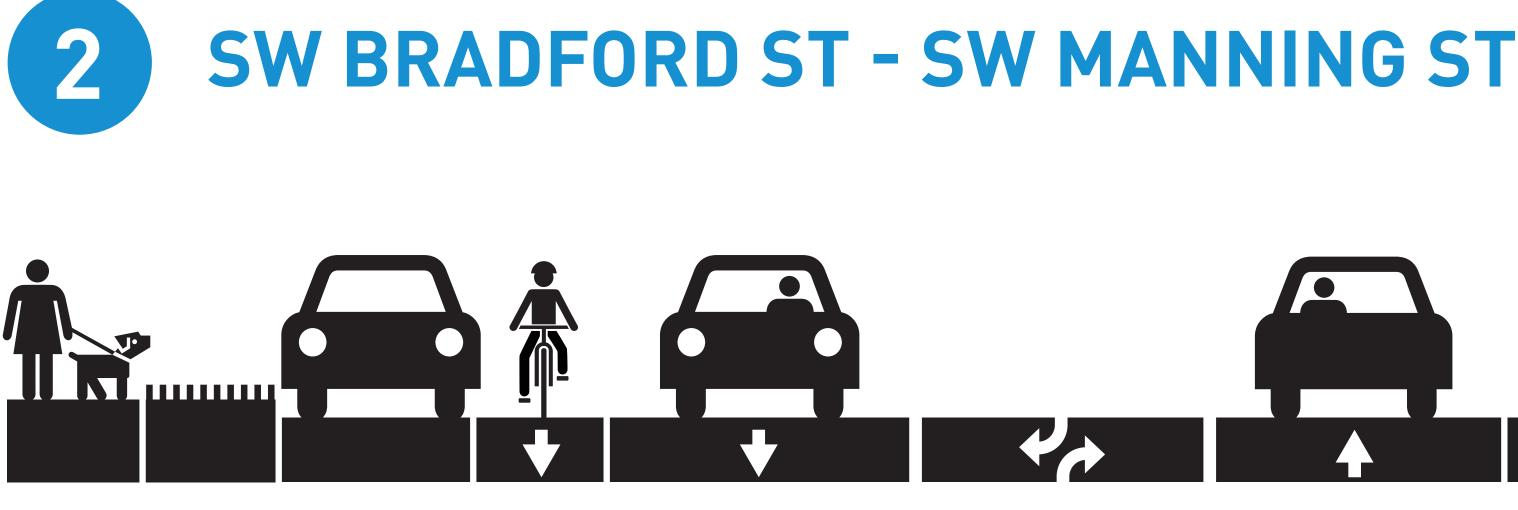


6' Sidewalk Planting Parking Strip Lane



14' Travel Lane

6' Median



5' 5' Sidewalk Planting Parking Bike Lane Strip Lane

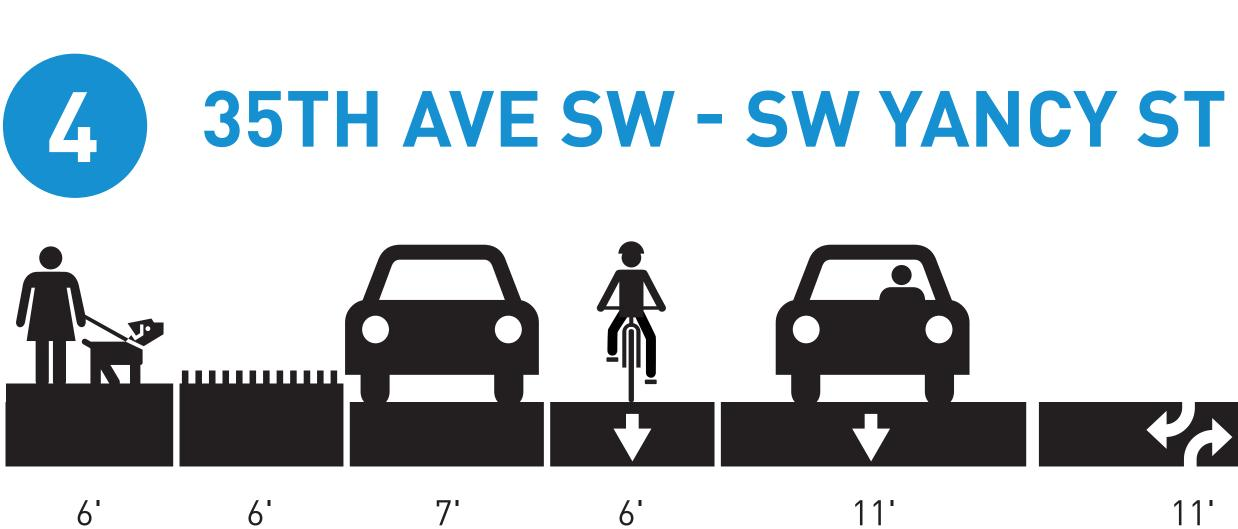
11' Travel Lane

10.5' Center Turn Lane

NOTE: Cross sections 1, 2, 3, and 4 are looking north. Cross section 5 is looking east.







Bike

Lane


Sidewalk

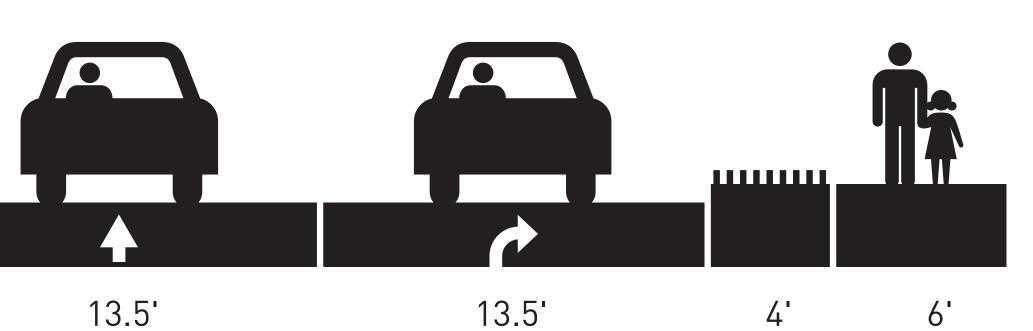
Planting

Strip

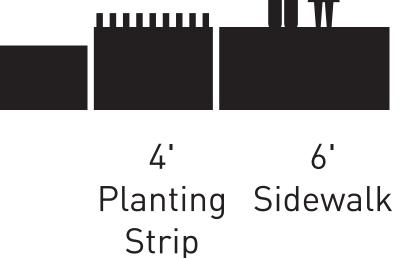
Parking

Lane

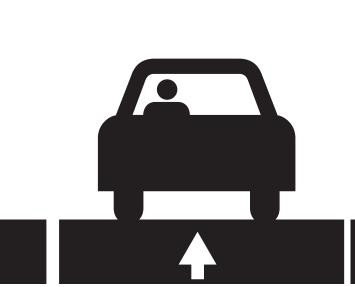




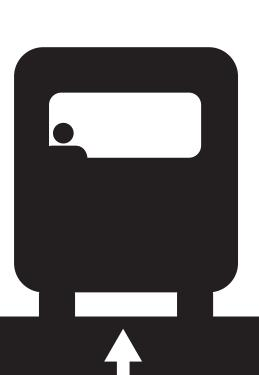
Turn Lane




Travel Lane




10.5' Travel Lane



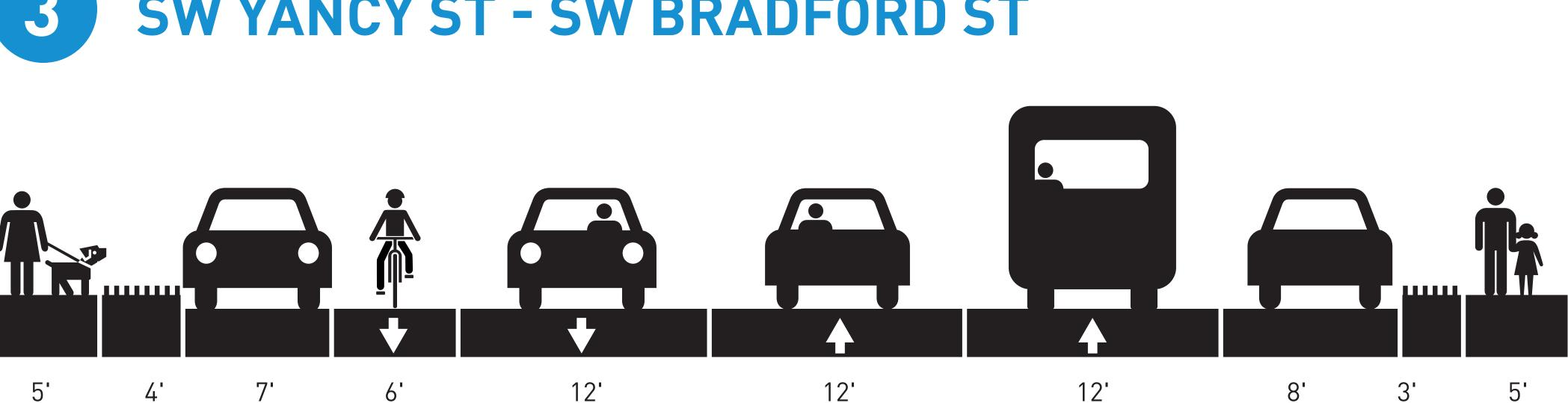
12' Bus & Parking Lane



4' 6' Planting Sidewalk Strip



SW YANCY ST - SW BRADFORD ST 3



Sidewalk Planting Parking Strip

Lane

6' Bike Lane



12' Travel Lane

11' Center Turn Lane

11' Travel Lane



5' Sidewalk Planting Bike Strip Lane

6'



10.5' Travel Lane



10.5 Travel Lane

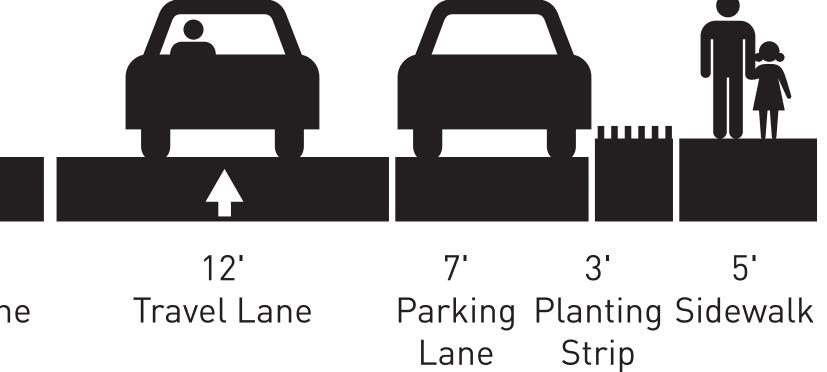


10.5' Center Turn Lane




3' 5' 8 Parking Planting Sidewalk Lane Strip







Bus Lane



11.5' Travel Lane

6' Bike Lane

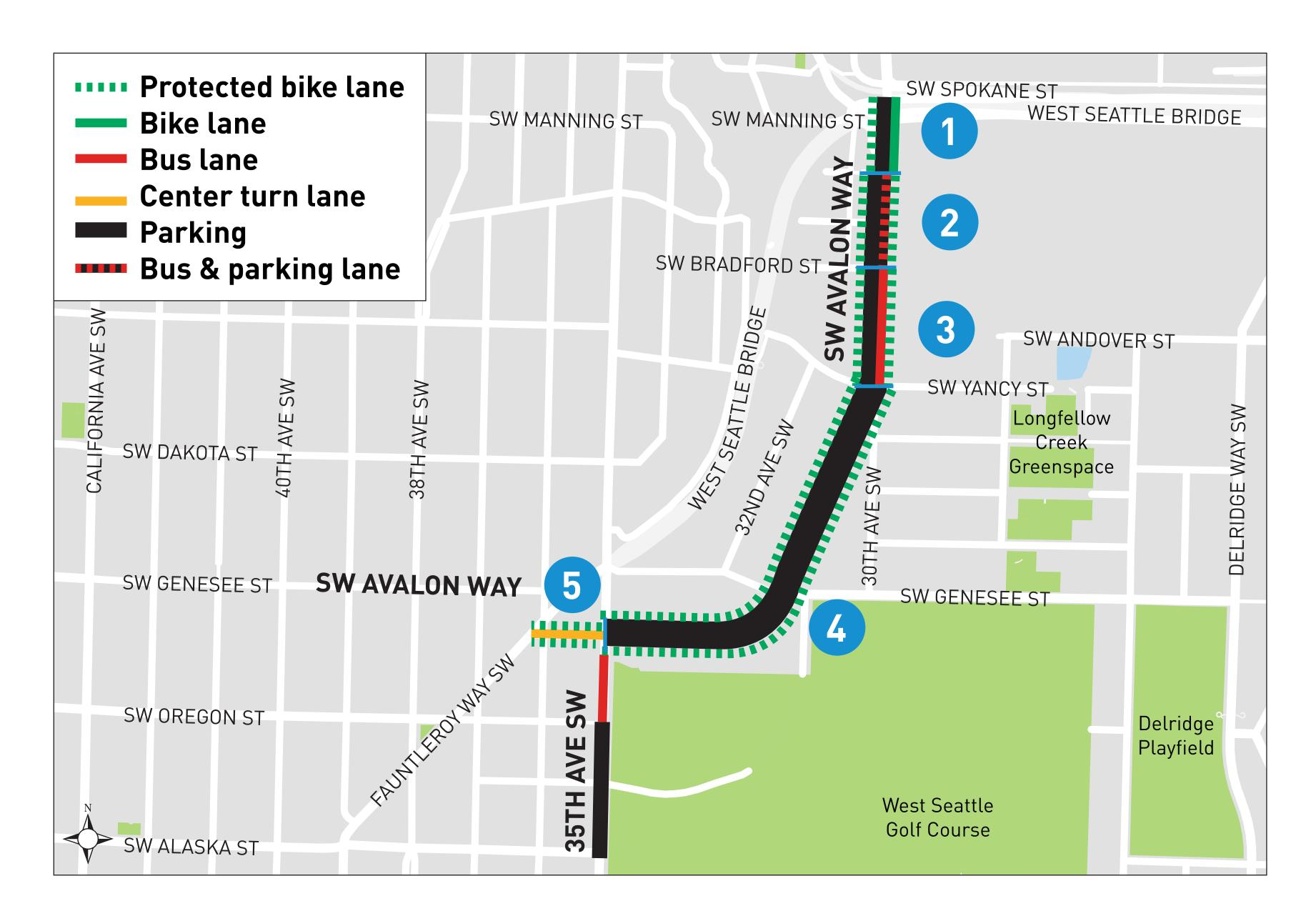
5 Strip

6' Planting Sidewalk

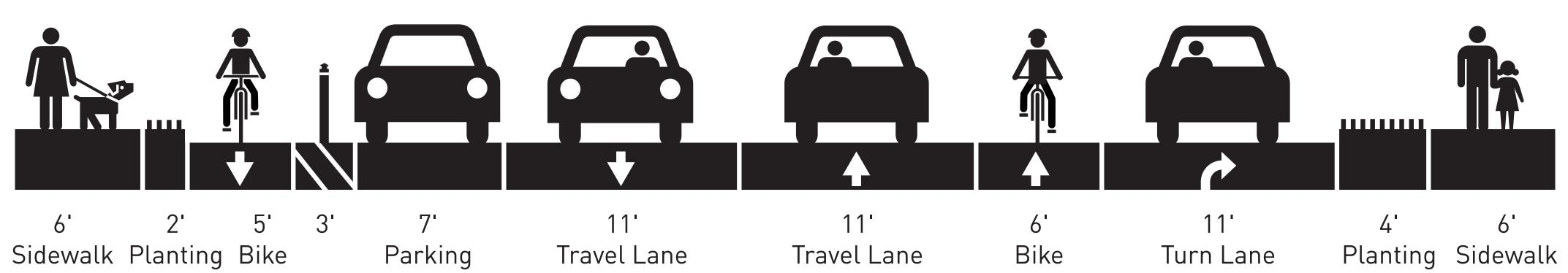




DRAFT CROSS-SECTIONS: SW AVALON WAY PROPOSAL




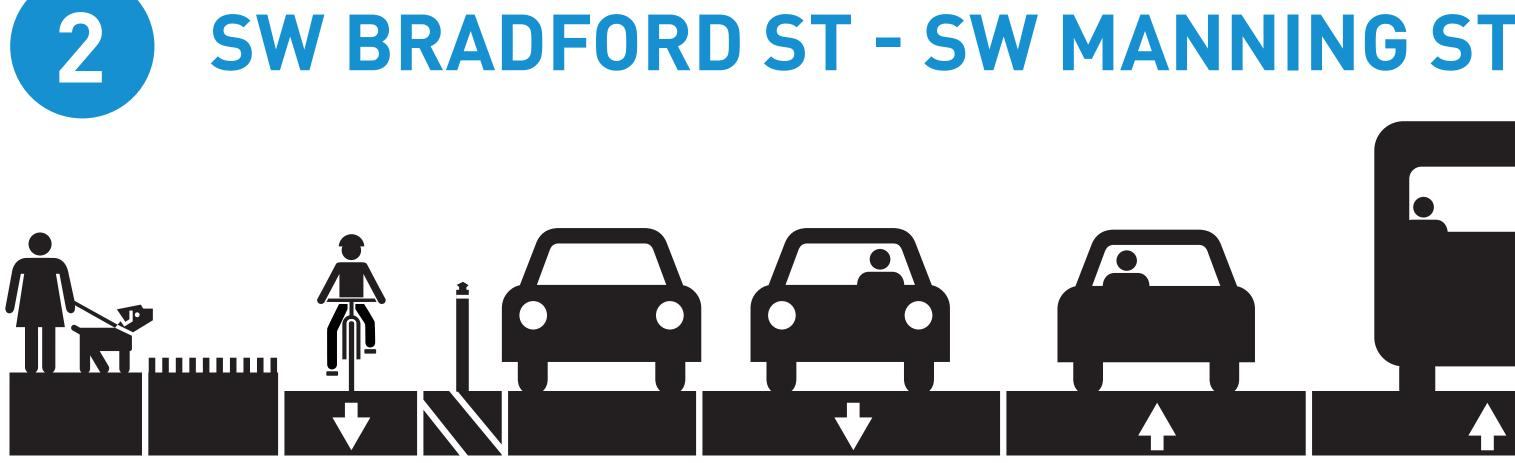




Strip Lane

Lane





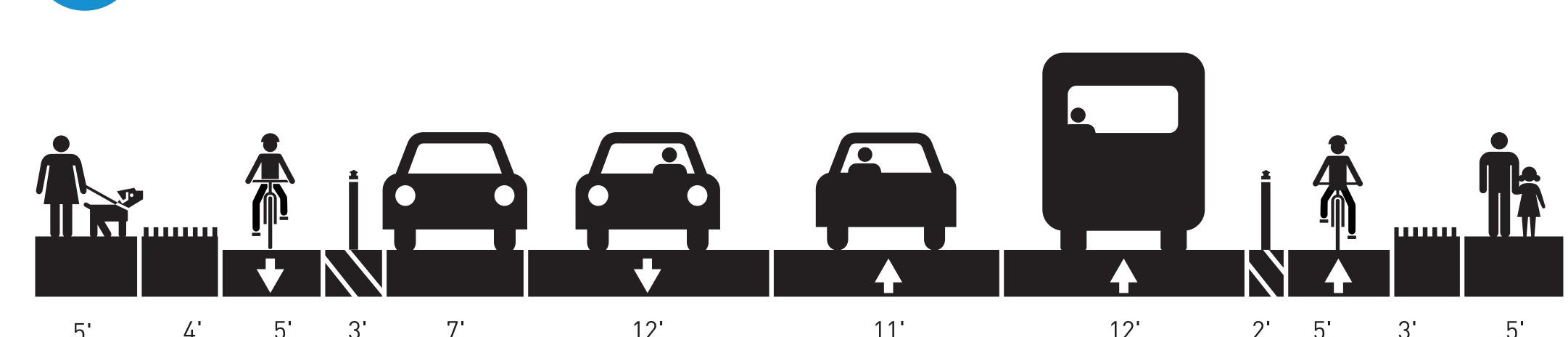
5' Sidewalk Planting Bike

Strip Lane

3' 7' Parking Lane

11' Travel Lane

NOTE: Cross sections 1, 2, 3, and 4 are looking north. Cross section 5 is looking east.



Sidewalk Planting Bike Strip Lane



Sidewalk

6'



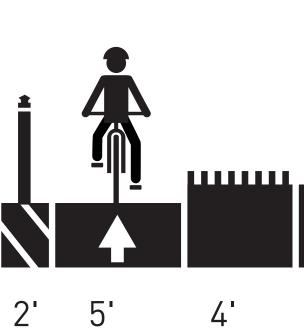
Strip

11' Travel Lane



Lane

12' Bus & Parking Lane



Bike Planting Sidewalk Lane Strip





Parking Lane

12' Travel Lane

11' Travel Lane



.....



Strip Lane



Bike

5'



7' Parking Lane



11' Travel Lane





6' 5' Sidewalk Planting Strip

5' Bike Lane

10' Travel Lane



10' Travel Lane



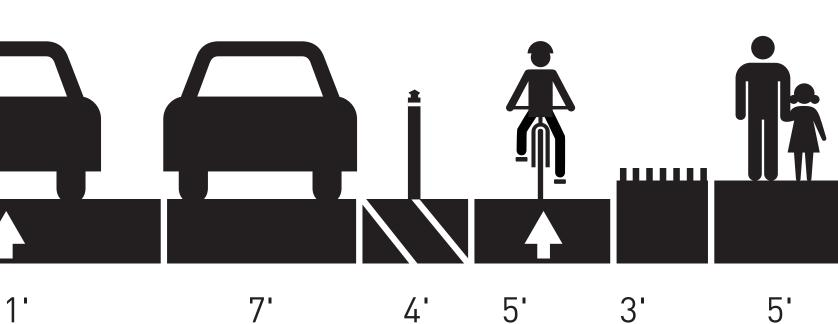
10' Center Turn Lane



12' Bus Lane

Bike Planting Sidewalk Lane Strip

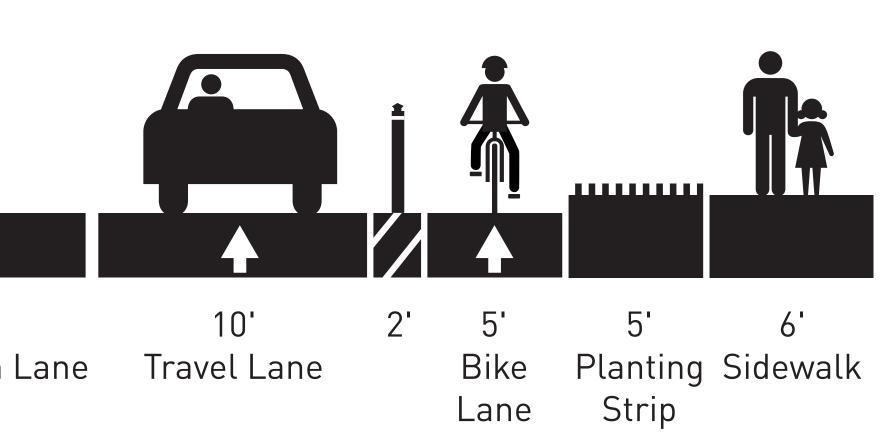
5'



11' Travel Lane

Parking Lane

Bike Planting Sidewalk Lane Strip



Seattle Department of Transportation The Levy to **MØVE SEATTLE**



SW ROXBURY ST PAVING PROJECT

FACT SHEET | April 2017

PROJECT DESCRIPTION

We're scheduled to pave SW Roxbury St as early as 2019, pending funding availability. To be ready for the project, should funding become available, we are seeking feedback on current street operations.

Paving projects create opportunities to improve street safety and move people and goods more efficiently in a growing Seattle.

See map on reverse.

PROJECT BACKGROUND

Arterial streets are primary routes for moving people and goods through the city and connecting neighborhoods and business districts to one another and the regional transportation network.

Each year, we pave arterial streets in poor condition to make them safer, smoother, and to extend their useful life. Keeping our transportation system in a state of good repair helps lower the cost of future maintenance.

We prioritize paving based on pavement condition, traffic volume, geographic equity, cost, and opportunities for grants or coordination with other projects in the area.



Looking east on SW Roxbury St at 30th Ave SW



Sharing information at an outreach event

LEARN MORE & TELL US WHAT YOU THINK

We're committed to engaging with your community and understanding your needs. We'll use your feedback, data, and our citywide transportation plans to come up with updated street designs where appropriate.

Now is the time to get involved. Visit our website to learn more about the project, upcoming outreach events, see up-to-date info, and subscribe to our email list.

Visit: www.seattle.gov/transportation/ roxburypaving.htm

This project is funded by the 9-year Levy to Move Seattle, approved by voters in 2015. Learn more about the levy at www.seattle.gov/LevytoMoveSeattle.

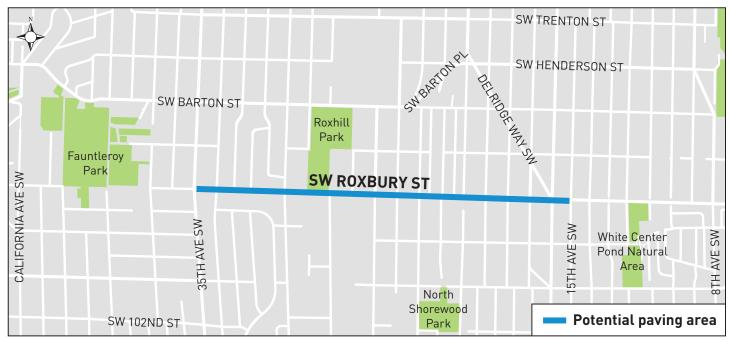
INFORMATION & CONTACT www.seattle.gov/transportation/roxburypaving.htm Dan Anderson (206) 684-8105 | roxburypaving@seattle.gov



Seattle MS Department of BS Transportation B

MOVE SEATTLE

SW ROXBURY ST PAVING PROJECT MAP



SW ROXBURY ST PAVING LOCATION

• SW Roxbury St: 15th Ave SW - 35th Ave SW



Dexter Ave N after 2011 paving

The City of Seattle paves several major streets across the city every year, including some in your neighborhood. Tell us how we might make changes to this street (see map) to better serve your needs. To request translation of these materials call (206) 684-8105.

La ciudad de Seattle pavimenta las calles cada año, incluyendo algunas de su vecindario. Díganos cómo podríamos cambiar las calles que se pavimentarán (véase el mapa) para satisfacer mejor sus necesidades. Para solicitar la traducción de este material llame al (206) 684-8105.

西雅圖市每年都進行鋪路工程,其中包括一些您所在 地區的街道。請告訴我們如何透過修改年計劃鋪設的 路線(請參看地圖)來更好地滿足您的需求。如 需這 些資料的譯文,或是在會議時需要口譯服務,請 致電 (206) 684-8105。