

SDOT Vision, Mission, and Core Values

Vision: Seattle is a thriving equitable community powered by dependable transportation

Mission: to deliver a transportation system that provides safe and affordable access to places and opportunities

Committed to 6 core values:

- Equity
- Safety
- Mobility
- Sustainability
- Livability
- Excellence

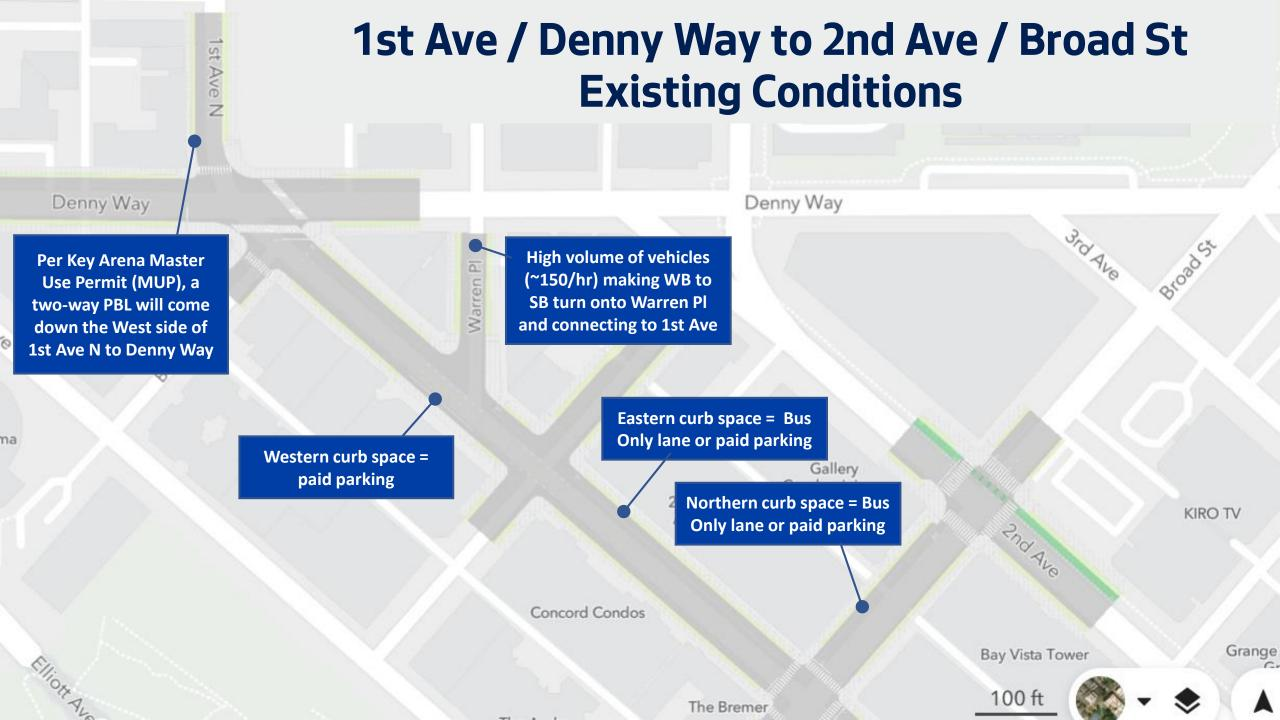
Presentation / Workshop Overview

- NODO MAP: 1st Ave / Denny Way to 2nd Ave / Broad St PBL connection
- NODO MAP: Seattle Center to Waterfront NGW and Thomas St Overpass
- 3. New Arena at Seattle Center:
 - 1st Ave N and Queen Anne Ave N
 - Thomas St between 1st Ave N and Queen Anne Ave N
 - 2nd Ave and Denny Way intersection
 - Review PBL connection at Queen Anne Ave N between Roy and Mercer St***
- 4. Questions / comments

*** = conceptual design, not included with arena street improvement plans

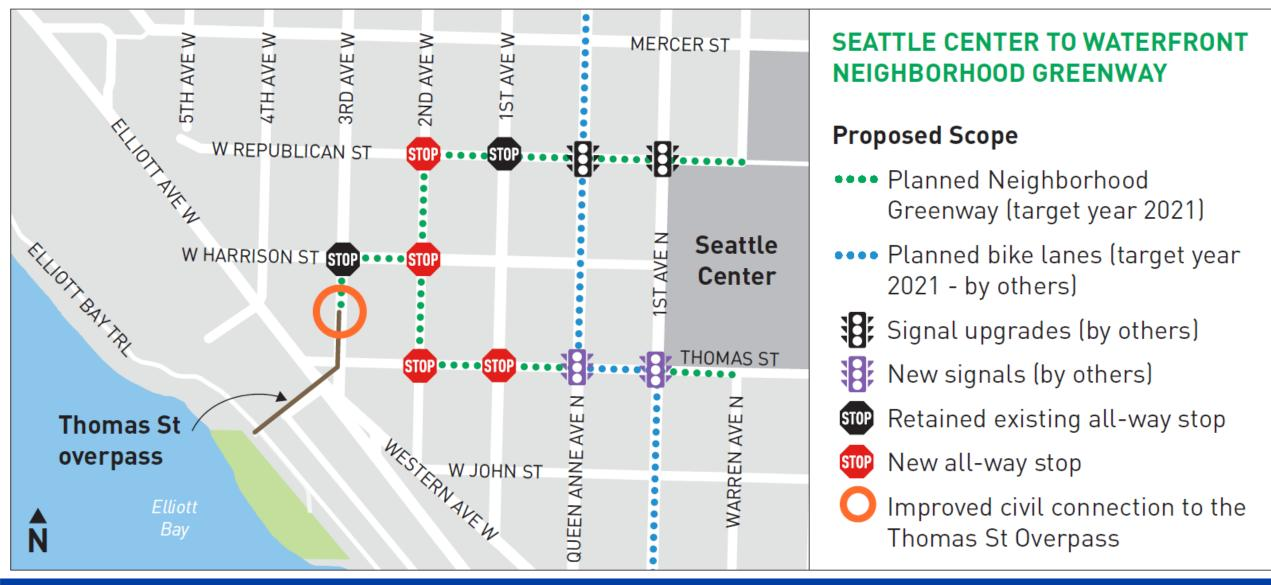
NODO Mobility Action Program Map







Thomas St Overpass and Seattle Center to Waterfront NGW



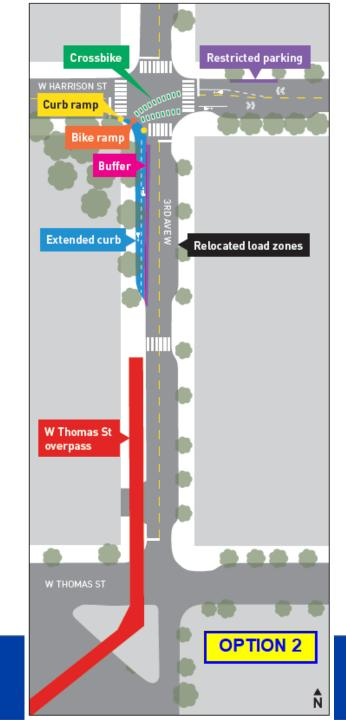
Thomas St Overpass and Seattle Center to Waterfront NGW

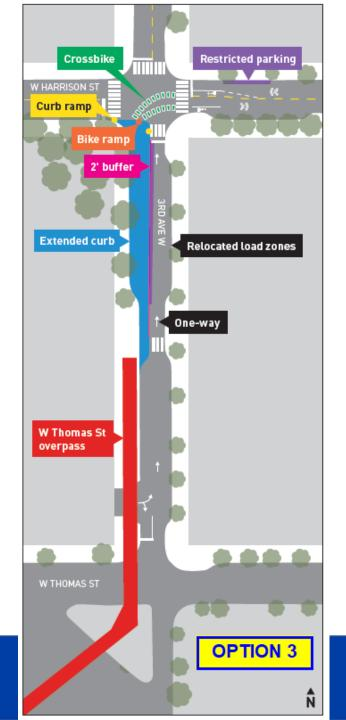
- Feedback from 12/4/19 SBAB: Extend existing loading zone west side of 3rd Ave W north of Thomas Street Overpass
- Opportunities for NGW connection to Thomas Street Overpass
 - 3 potential options
 - Online survey now to 2/26/20
 - Drop-in session on 2/19/20
 - Details: https://www.seattle.gov/transportation/projects-and-programs/programs/programs/greenways-program/seattle-center-to-waterfront-greenway



NGW Connection to Thoma Overpass Options

W HARRISON ST Relocated load zones Speed cushion Bike ramp Curb bulb Bike dot >•> W Thomas St overpass **OPTION 1**





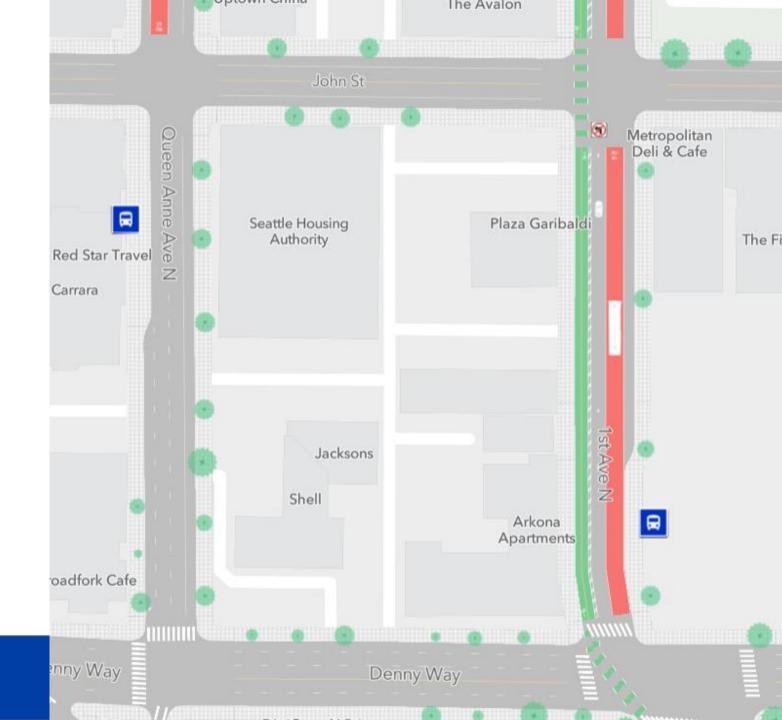
Arena Overview: Physical Improvements

We will talk through the improvements via Street Remix

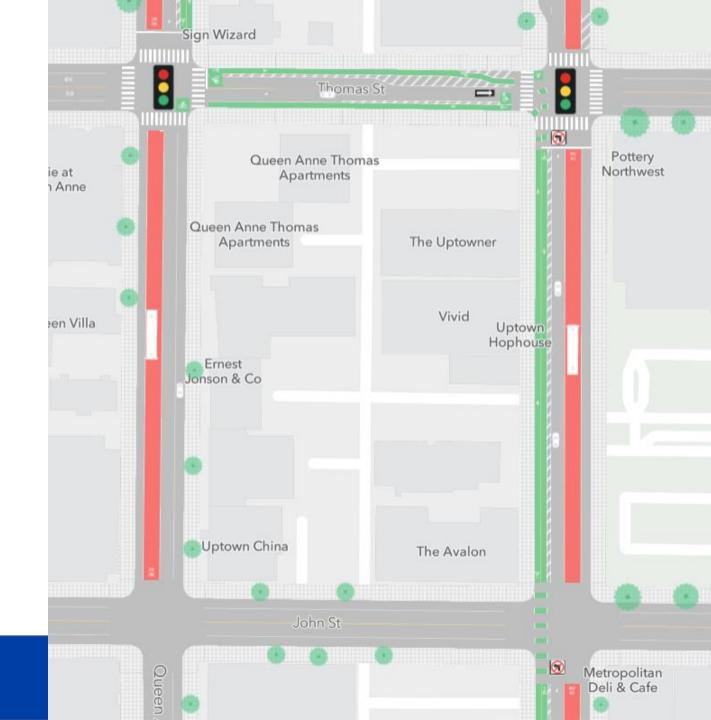
Click on Link



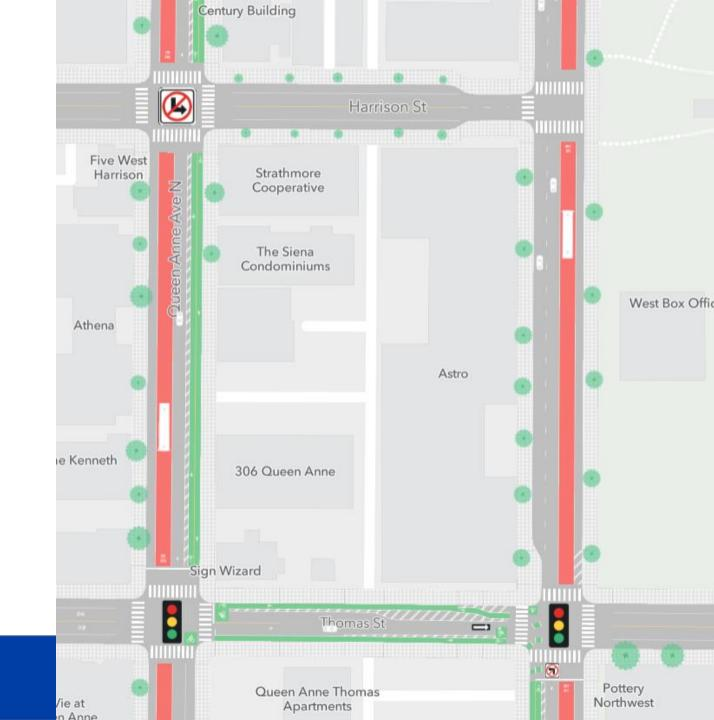
 Two-way protected bike lane on the west side of 1st Ave N from Denny Way to Thomas St



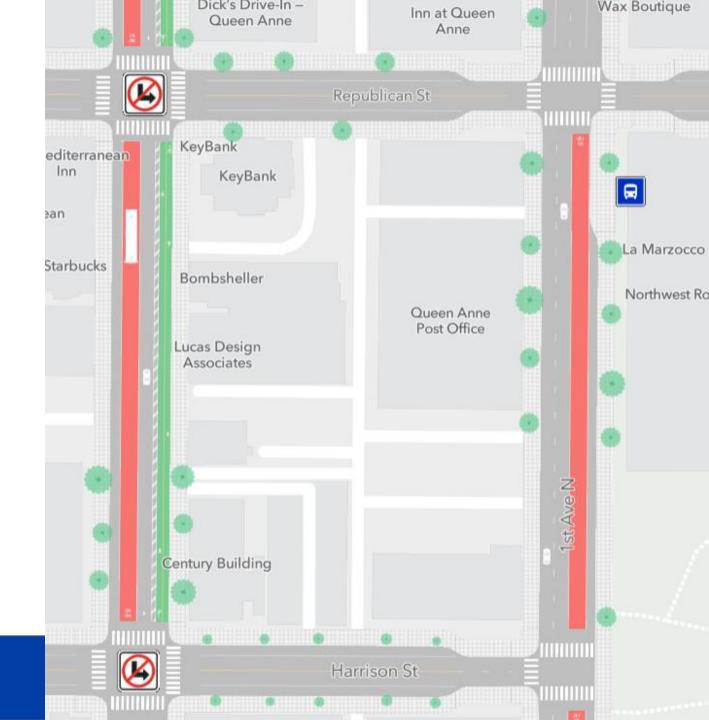
- Left turn restricted from 1st Ave N to John St and Thomas St
- New signals on Thomas St at 1st Ave
 N and Queen Anne Ave N



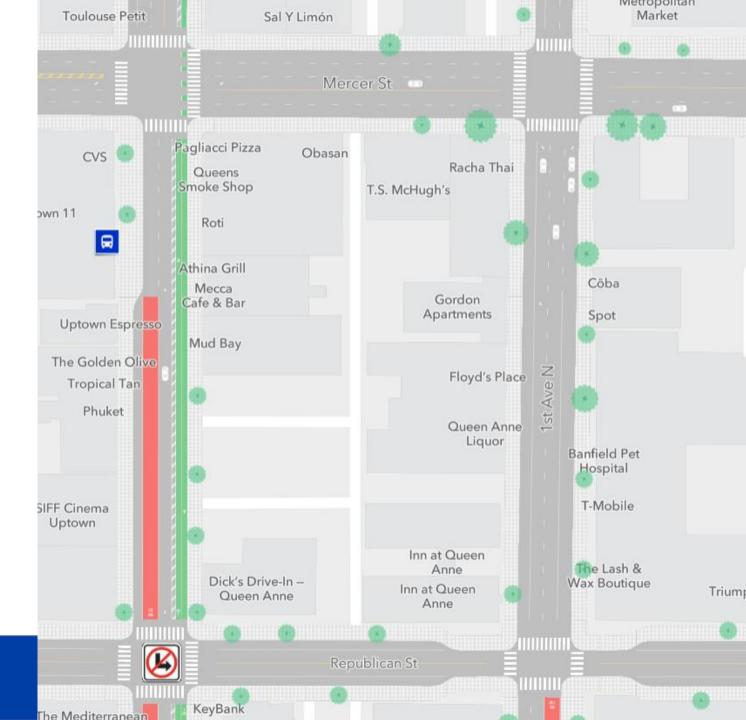
- New curb bulbs on 1st Ave N & Harrison St
- Left turn restricted from Queen Anne Ave N to Harrison St
- Two-way protected bike lane on the east side of Queen Anne Ave N



- New curb bulbs on Harrison St and Republican St on 1st Ave N
- Left turn restricted from Queen Anne Ave N to Republican St

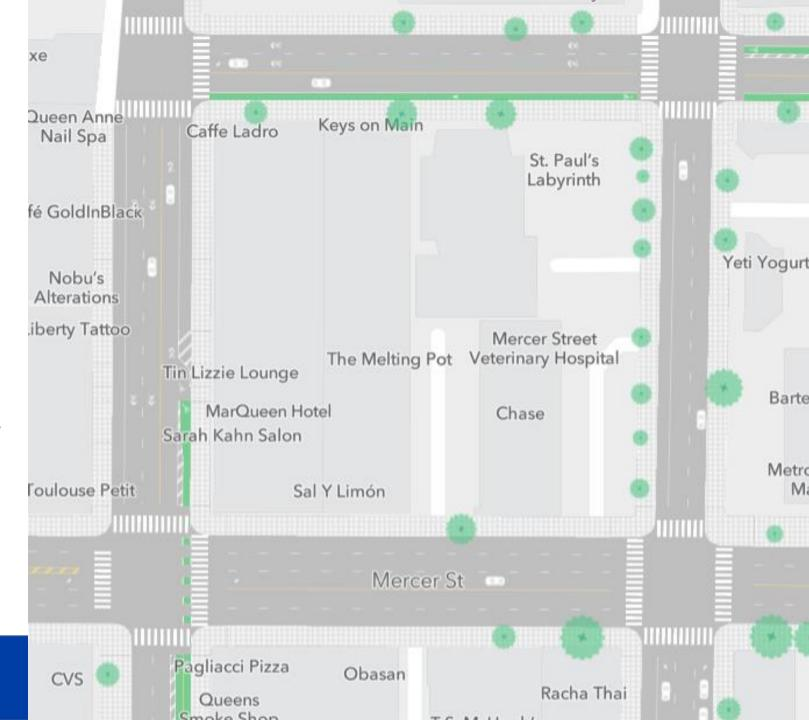


- Left turn restricted from Queen Anne Ave N to Republican St
- Removal of existing mid-block crossing north of Republican St

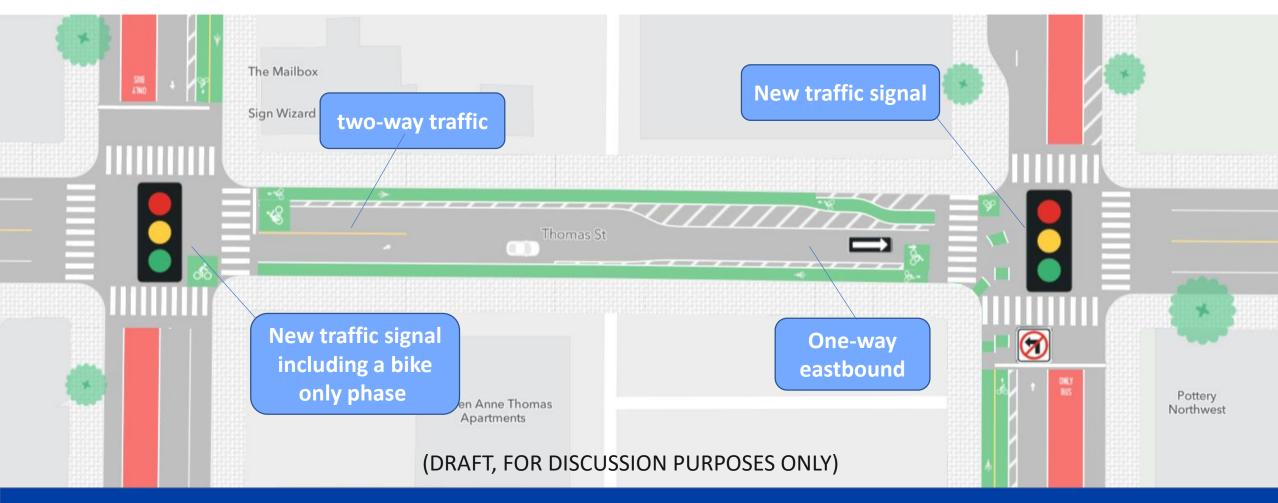


 Review PBL connection at Queen Anne Ave N between Roy and Mercer St***

*** = conceptual design, not included with arena street improvement plans

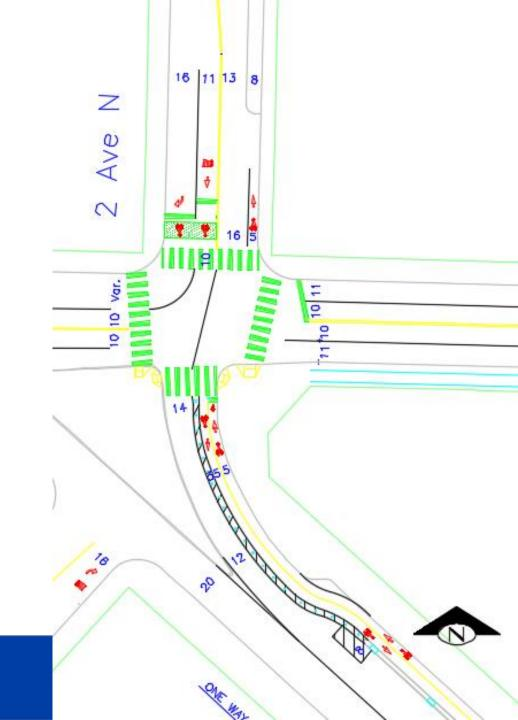


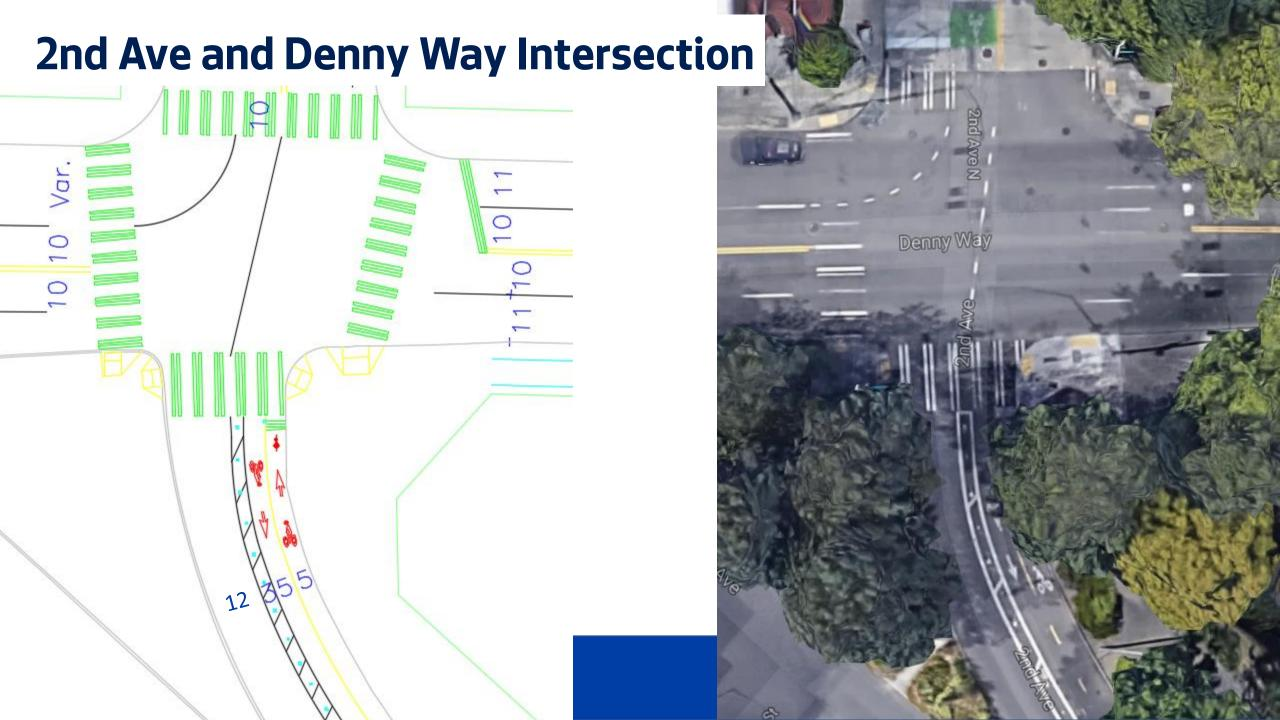
Thomas St between 1st Ave N and Queen Anne Ave N



2nd Ave and Denny Way Intersection

- Need to accommodate two 10' southbound travel lanes along 2nd Ave south of Denny Way
- Existing channelization and right-of-way shown





Questions?

www.seattle.gov/transportation











