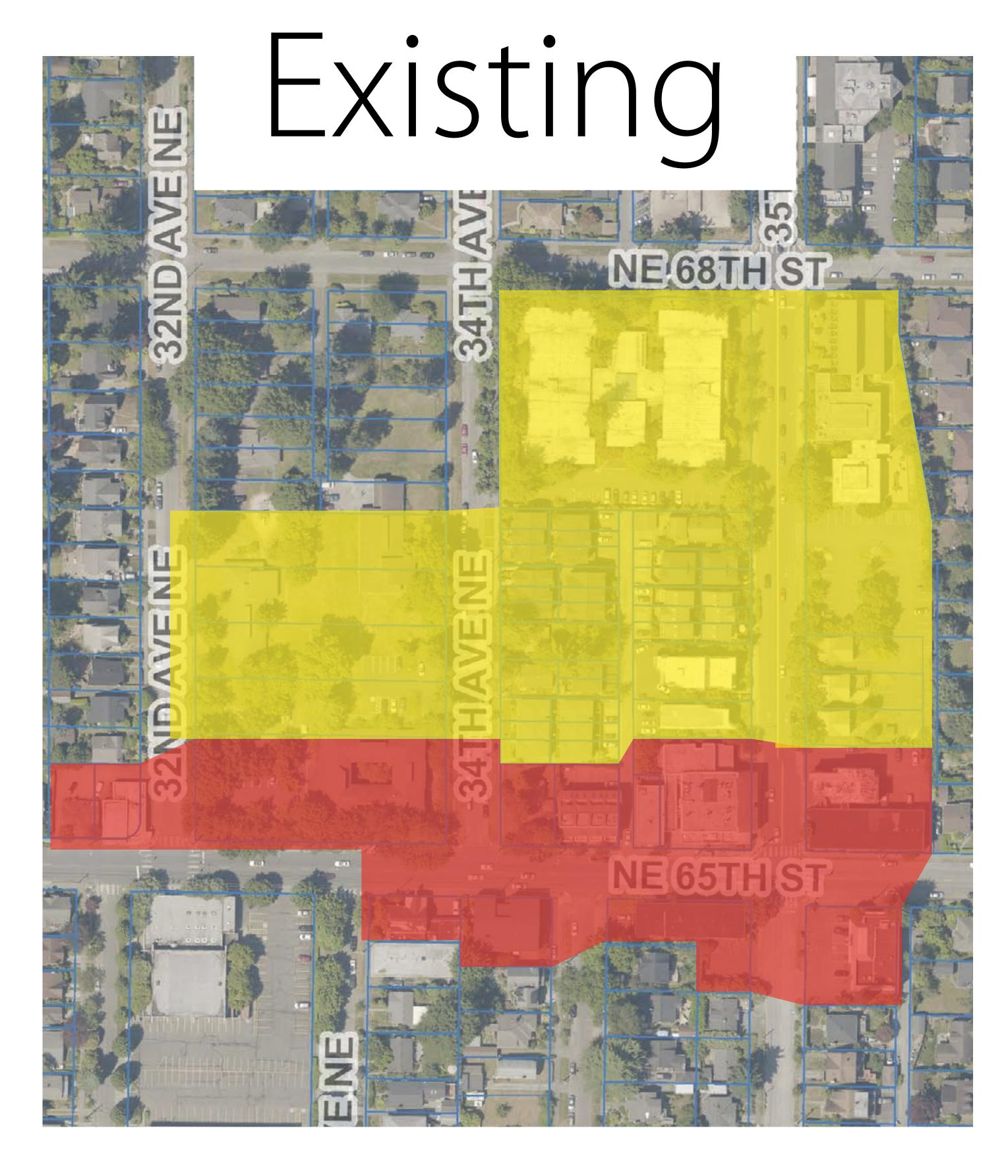
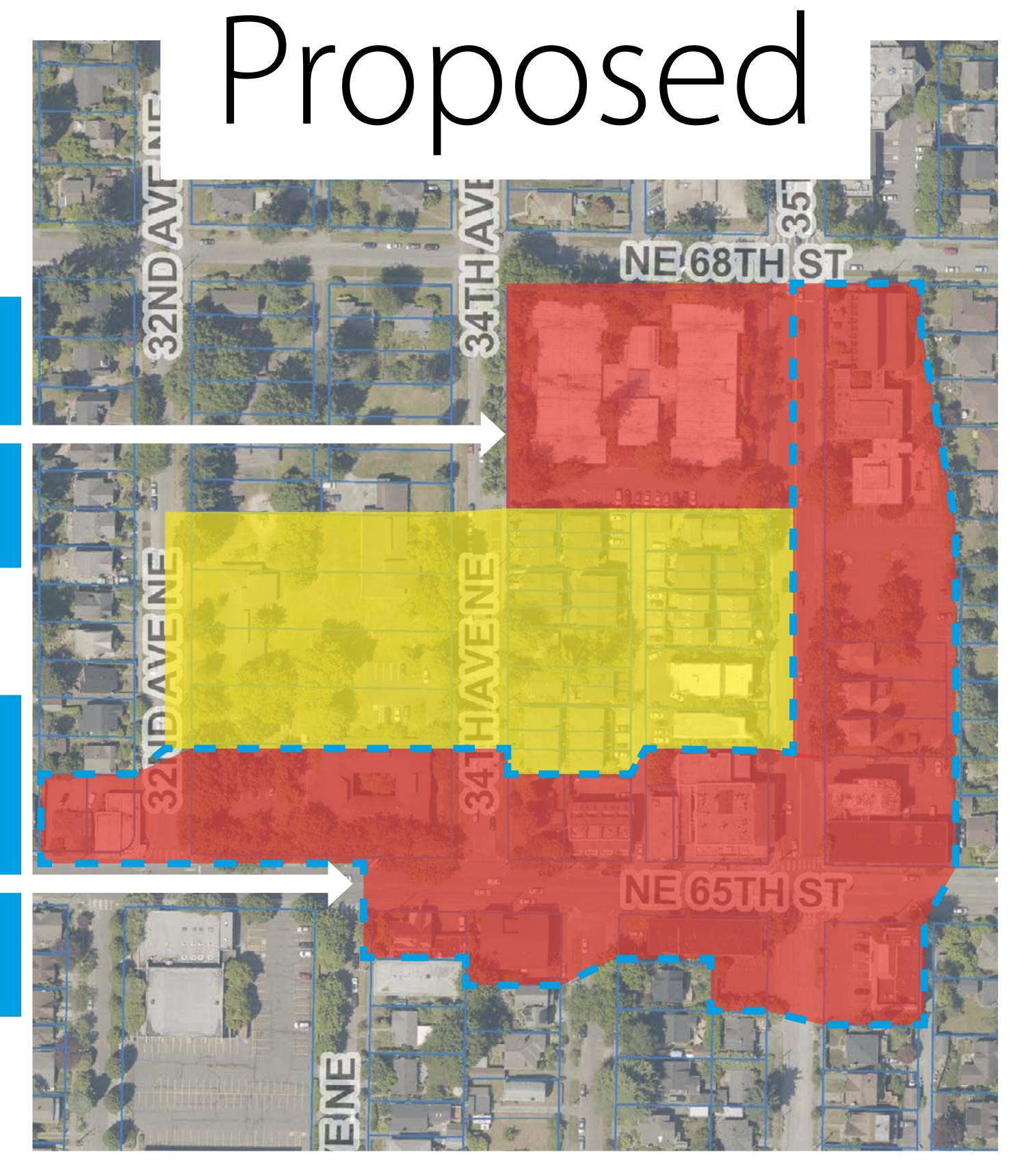
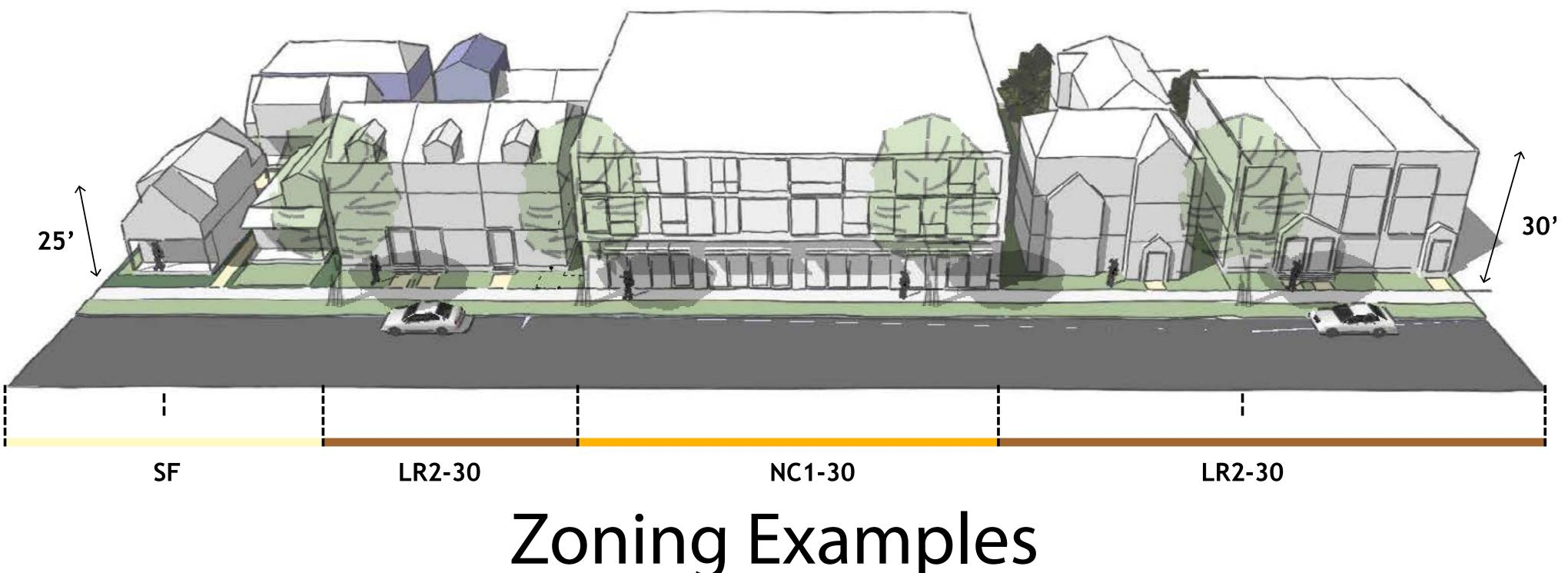
# 65th St at 35th Ave NE



Potential change from LR2 to NC 1-30

Potential Pedestrian Zone Boundary





Lowrise 2 Zone (LR 2)

Neighborhood
Commercial Zone
(NC1-30)

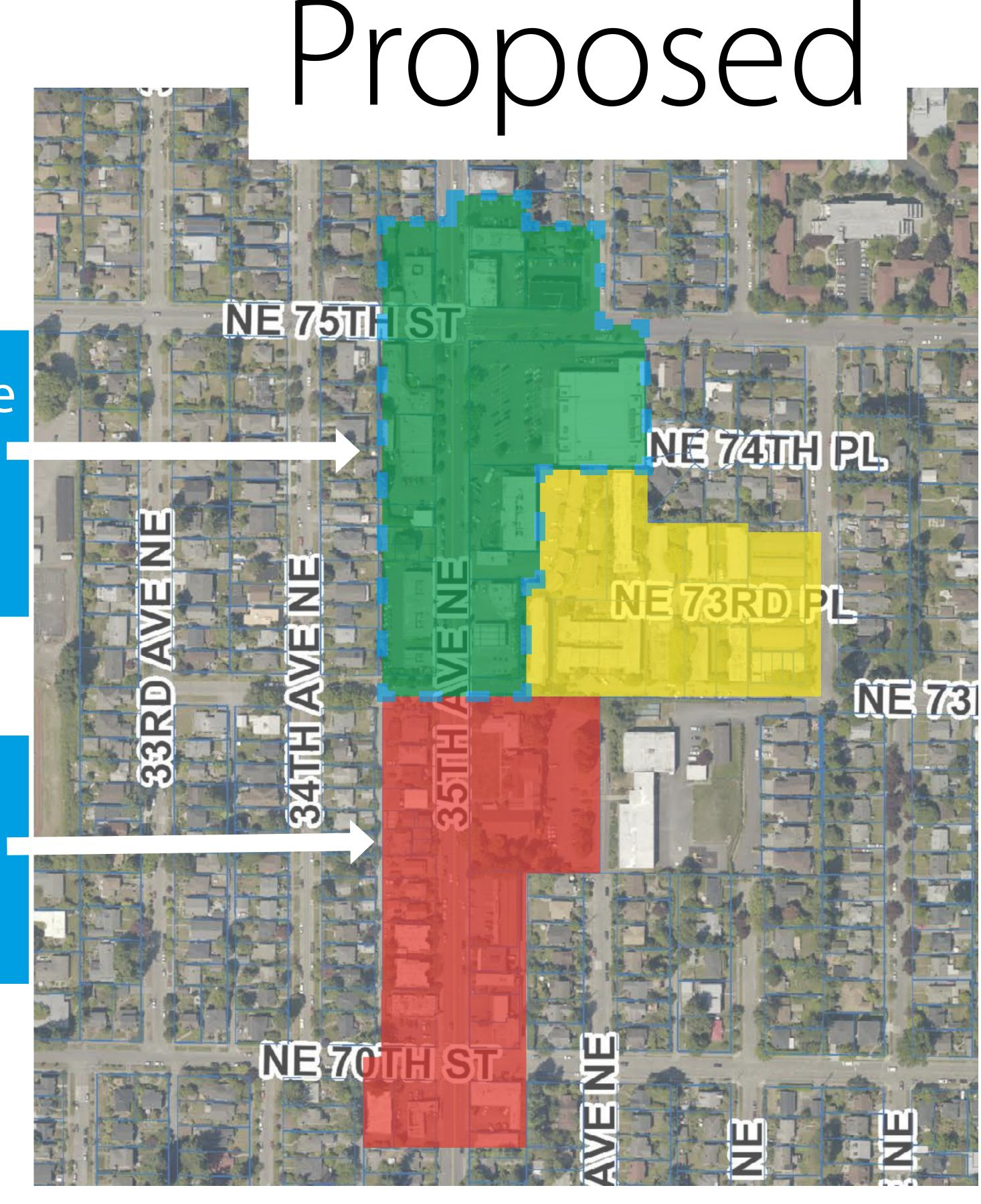


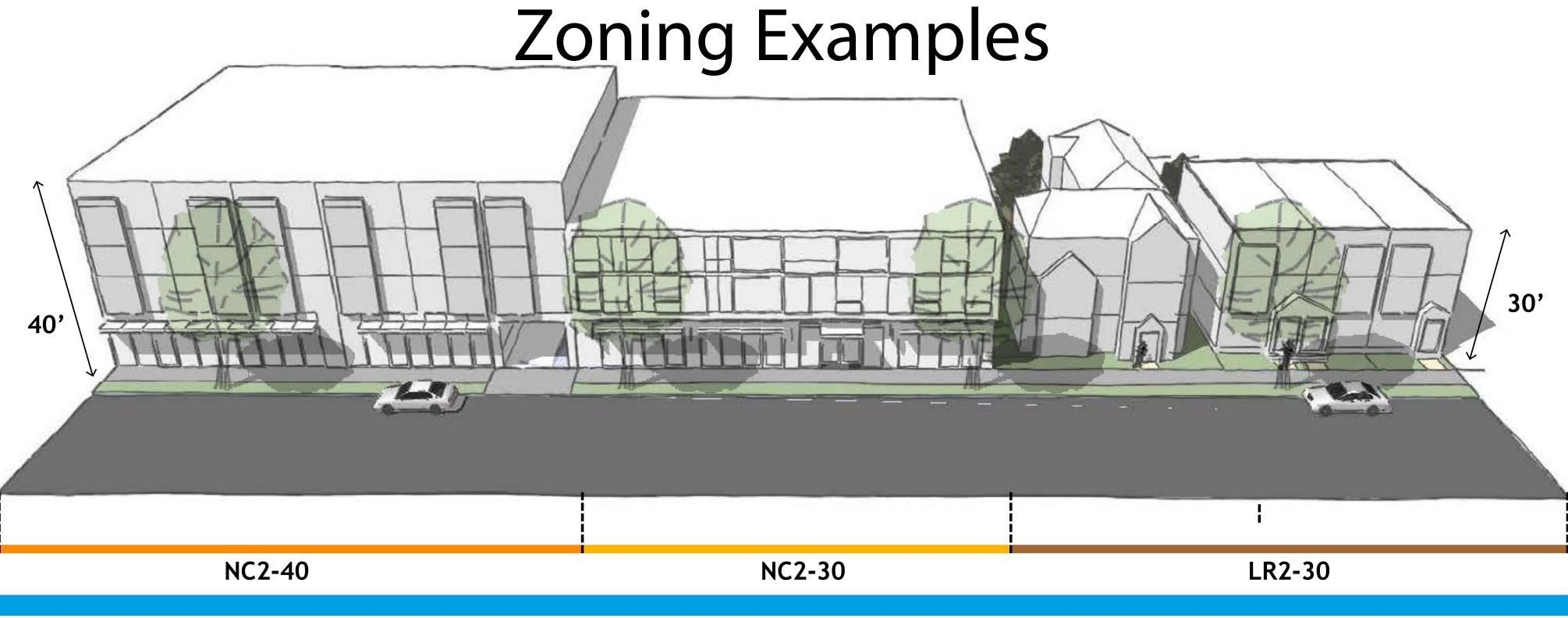
### 75th St at 35th Ave NE

Existing NE 75TH ST NE 7411H PL NE 73RD **NE 73 NE70** 

Potential change from LR2 to NC2P-40

Potential change from LR2 to NC1-30





Lowrise 2 Zone (LR 2)



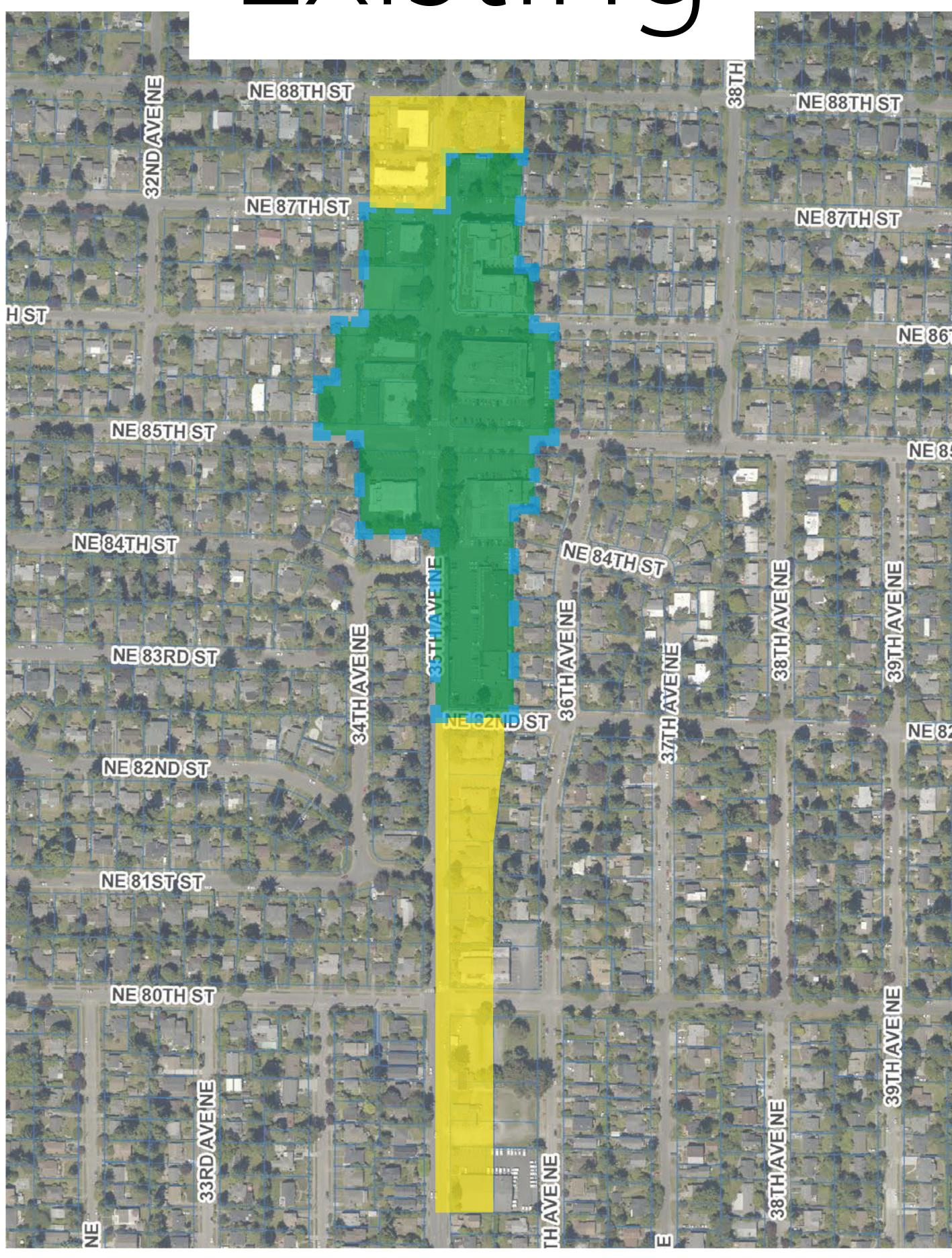
Neighborhood
Commercial Zone
(NC2P-40)

Neighborhood
Commercial Zone
(NC1-30)

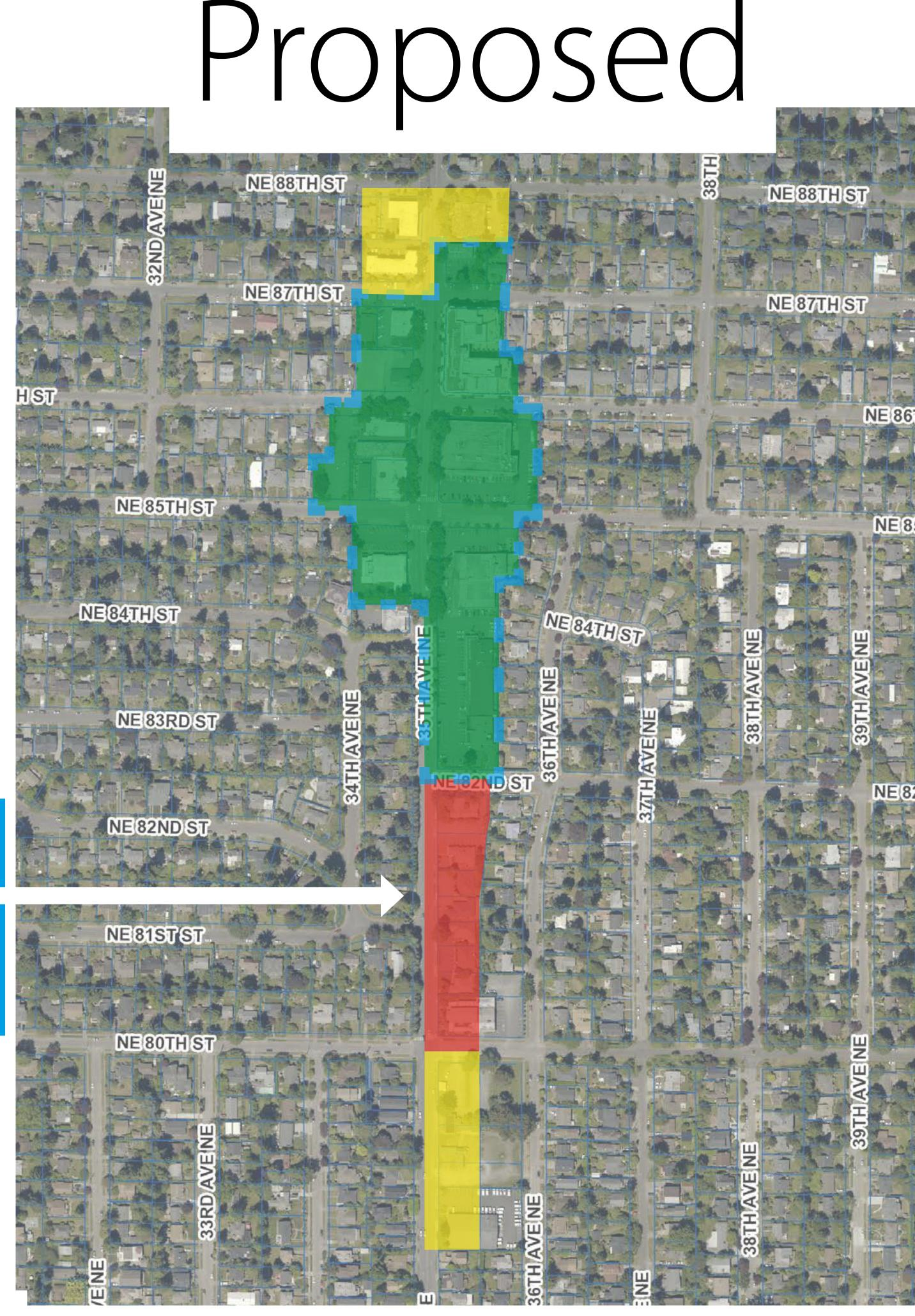
Neighborhood
Commercial Zone
(NC2P-30)

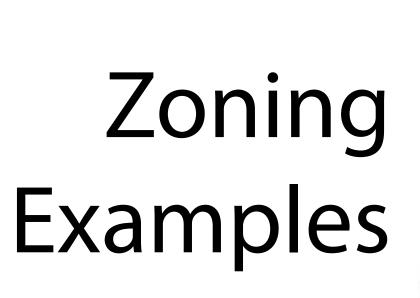
## 85th St at 35th Ave NE

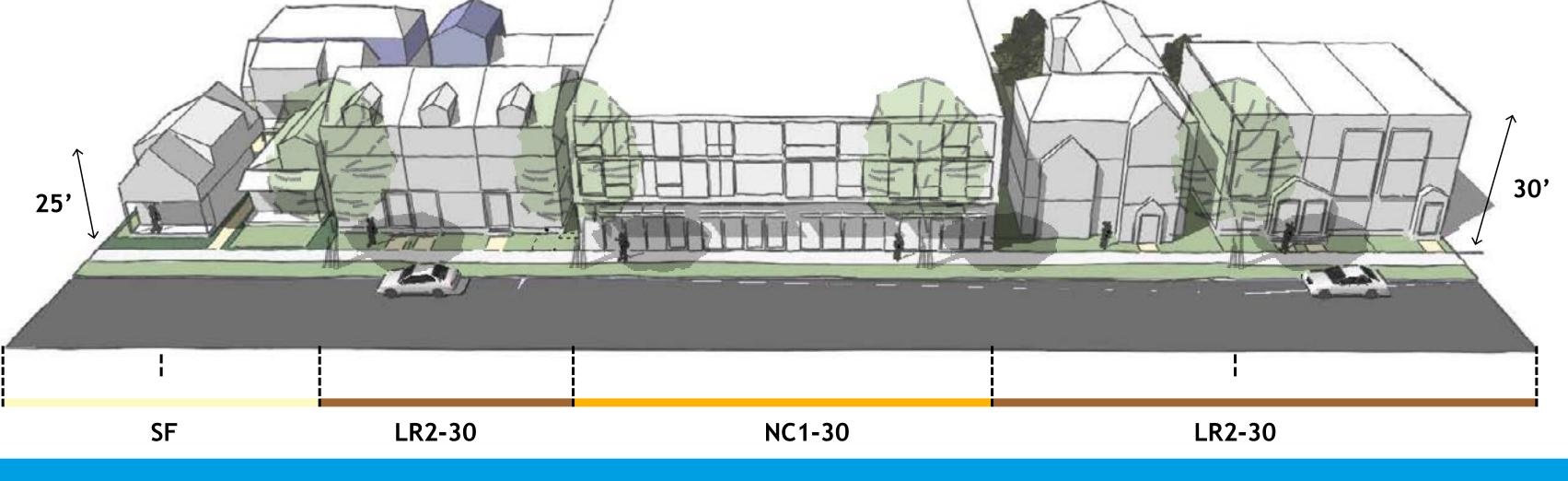
Existing



Potential change from LR2 to NC1-30







Lowrise 2 Zone (LR 2)



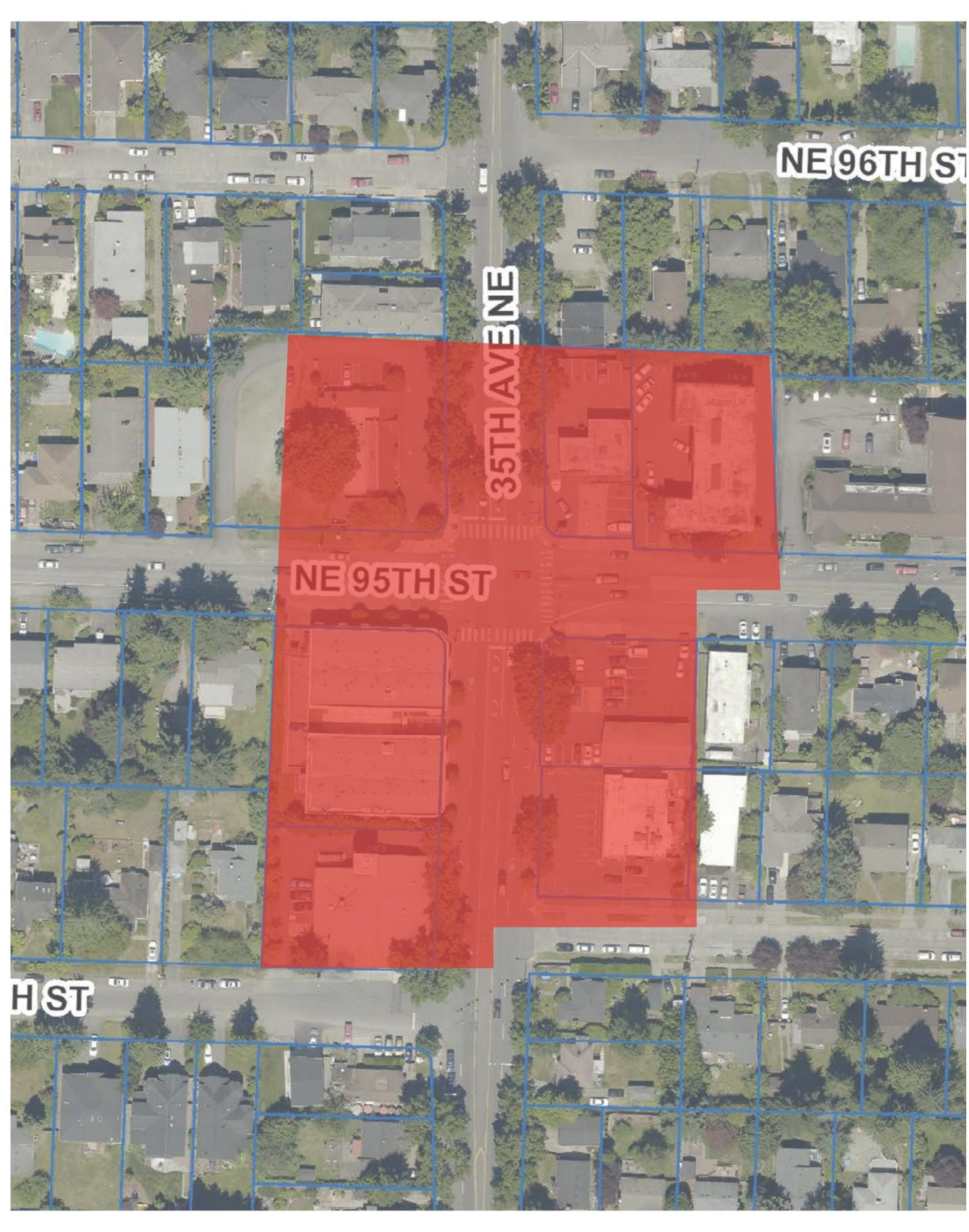
Neighborhood
Commercial Zone
(NC1-30)



Pedestrian Zone
Boundary

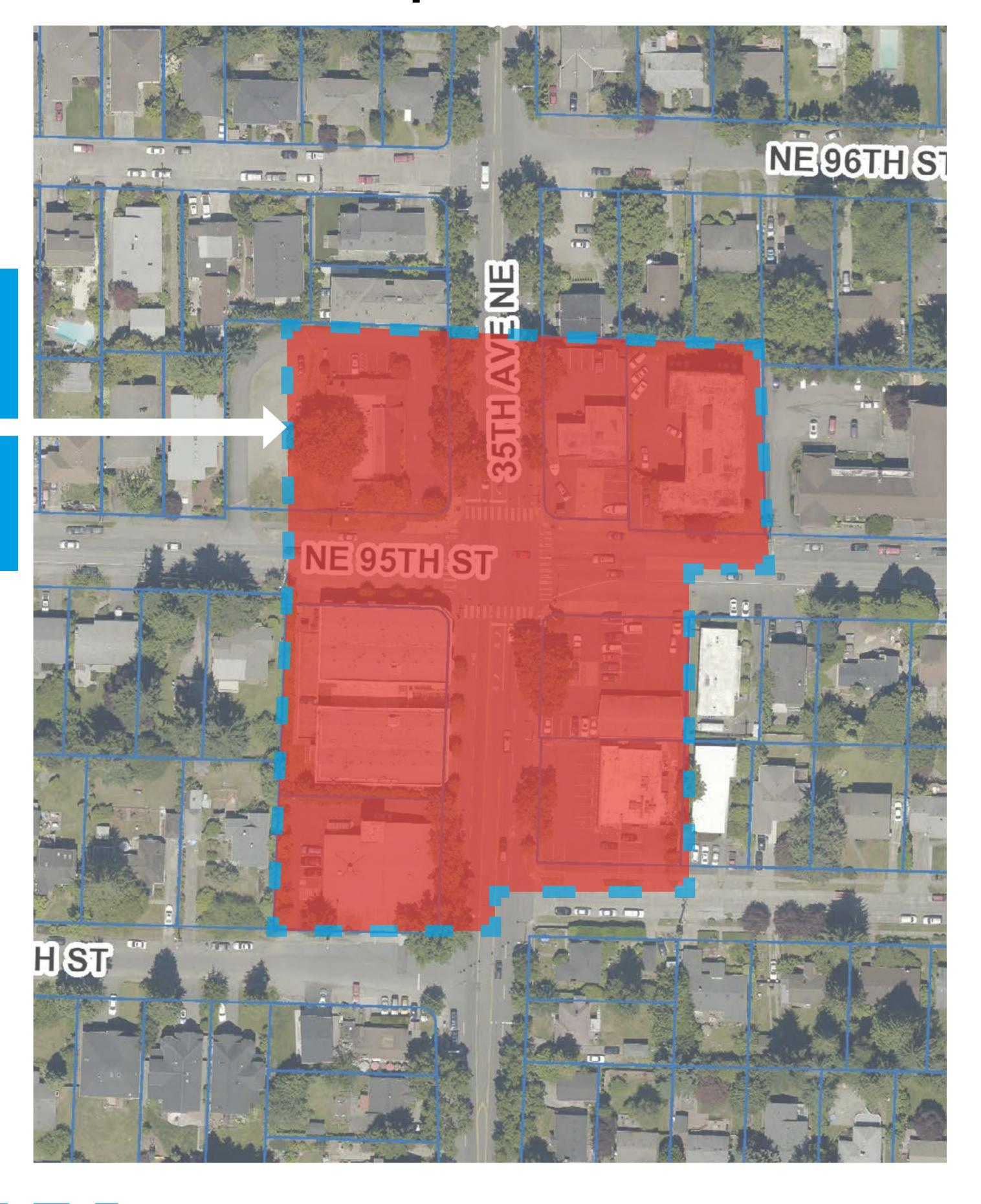
## 95th Stat 35th Ave NE

### Existing



Potential Pedestrian Zone Boundary

#### Proposed



Neighborhood
Commercial Zone
(NC1-30)

Pedestrian Zone Boundary