# FIRE STATION 31

SEATTLE DESIGN COMMISSION SCHEMATIC DESIGN PHASE REVIEW



JANUARY 20, 2022

### AGENDA

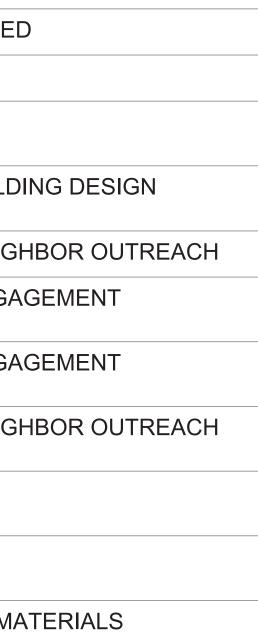
**PROJECT OVERVIEW NEIGHBORHOOD & SITE CONTEXT COMMUNITY OPEN HOUSE & NEIGHBOR OUTREACH** STAKEHOLDER ENGAGEMENT AGENCY UPDATES **ARTIST SELECTION** SUSTAINABILITY & MATERIALS SITE DESIGN **BUILDING DESIGN** 



## **DESIGN COMMISSION COMMENTS**

CON	ICEPT PHASE DESIGN COMMISSION COMMENT	SECTION ADDRESSE
1.	Create a facility that is as transparent and welcoming as possible.	BUILDING DESIGN
2.	Activate the southern edge of the site and create a visual bridge from Meridian eastward.	SITE DESIGN
3.	Further explore buffering solutions to residential properties to the north, using grade, vegetation and building design.	SITE DESIGN & BUILD
4.	Solicit input from the neighbors closest to the site.	OPEN HOUSE & NEIG
5.	Continue to work with fire fighters in the design process, and evaluate scenarios with them.	STAKEHOLDER ENGA
6.	Continue to design for a spectrum of users from various races, ages, and genders.	STAKEHOLDER ENGA
7.	Continue to provide opportunities for the public to learn about and provide input both in person and virtually.	OPEN HOUSE & NEIG
8.	Develop a site story that encompasses the trees, slopes and buffers, to aid decision makers on the waivers from development standards.	SITE DESIGN
9.	Consider using the trees that are being removed as material for the building.	BUILDING DESIGN
10.	Continue the material investigation and initiative for less-toxic interiors.	SUSTAINABILITY & MA





# **PROJECT OVERVIEW**



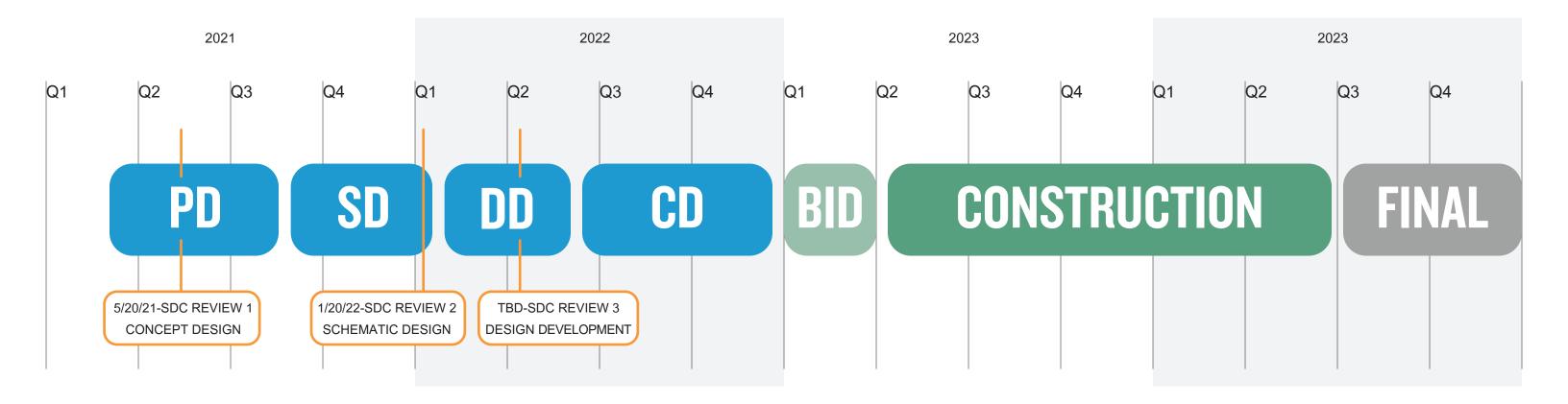
### **PROJECT INFO**

- Northgate Neighborhood
- North 113th Street & Meridian Ave North
- 30,000 SF Site Area
- 22,700 SF Proposed Building Area
- (13) Regular Crew
- (3) Mobile Integrated Health Unit Staff
- (4) Apparatus Bays
- LEED v4 Gold Certification





### **SCHEDULE**

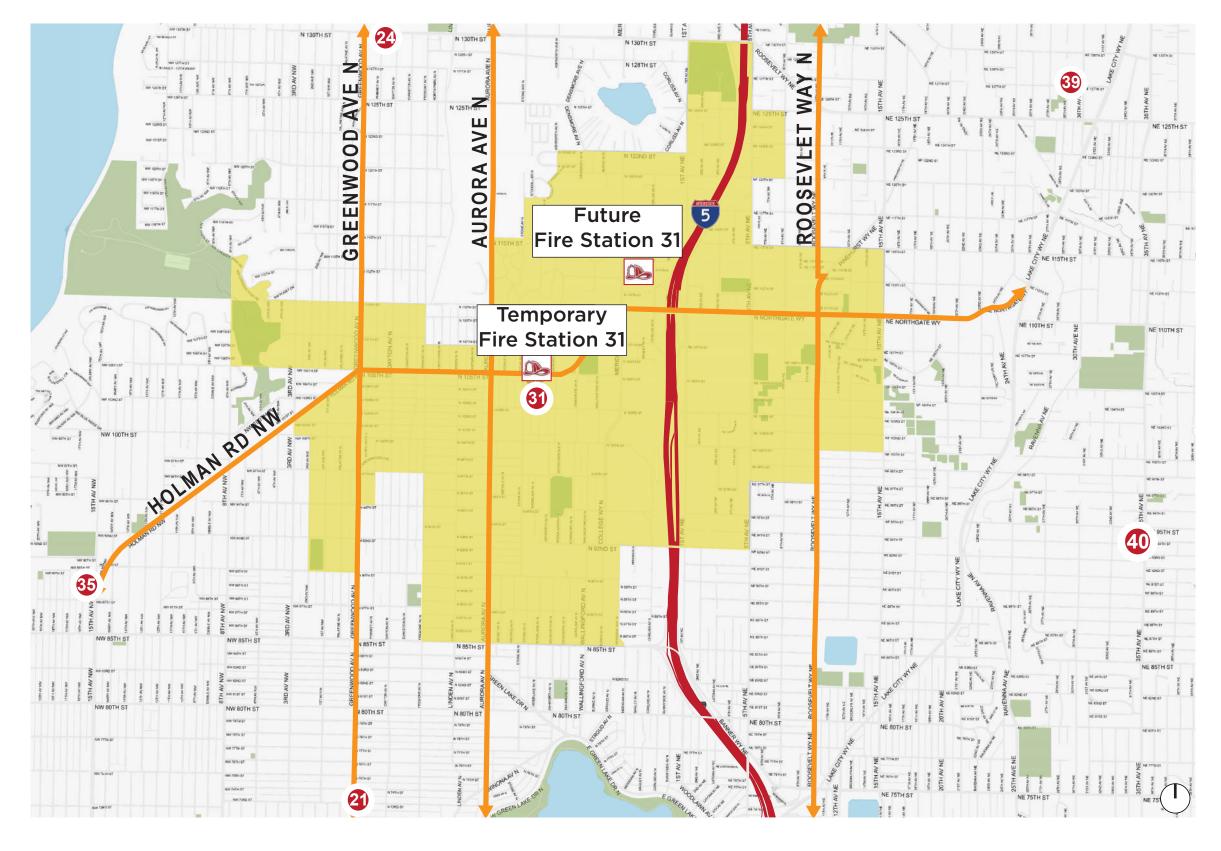




# **NEIGHBORHOOD & SITE CONTEXT**



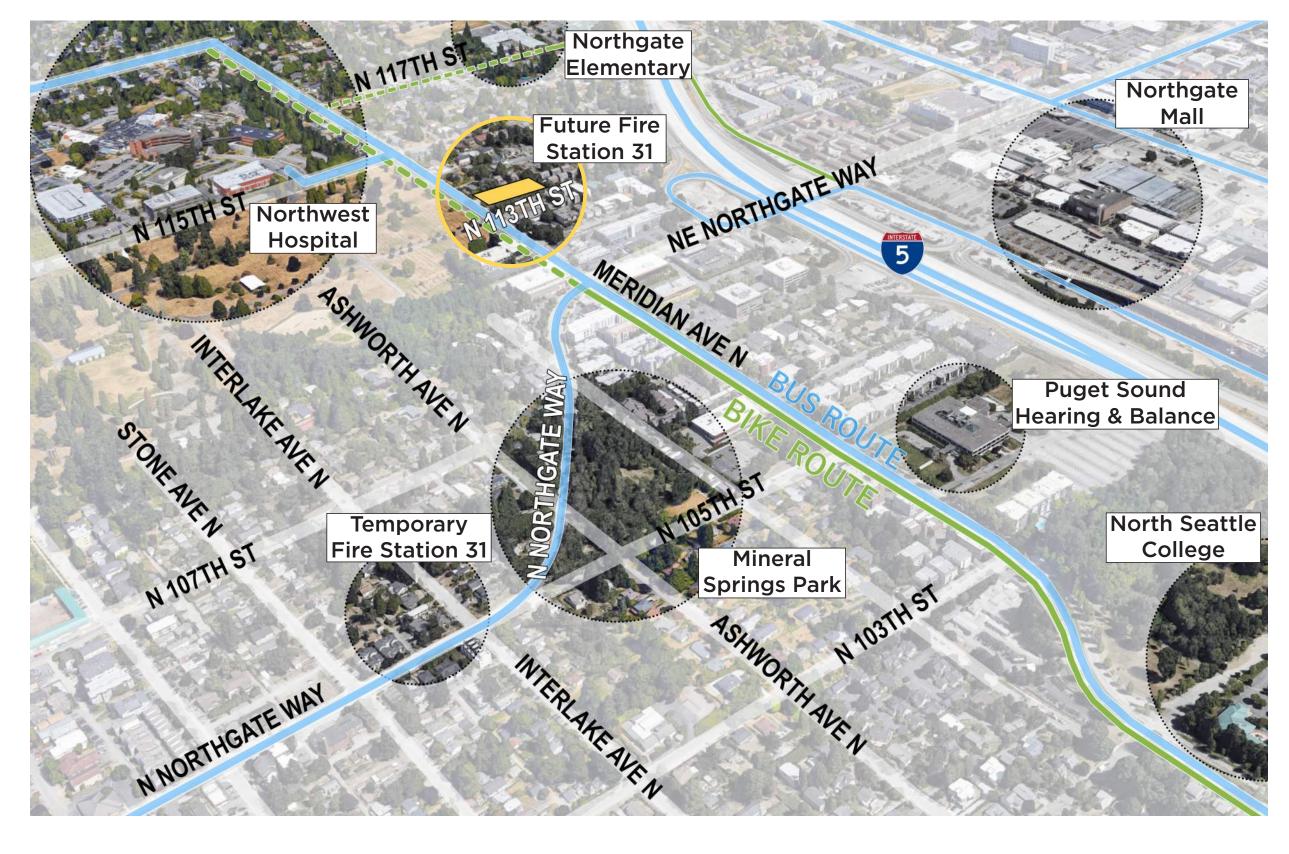
## **FIRE STATION 31 RESPONSE AREA**







### **NORTHGATE NEIGHBORHOOD**





## **NEIGHBORHOOD PHOTOS**



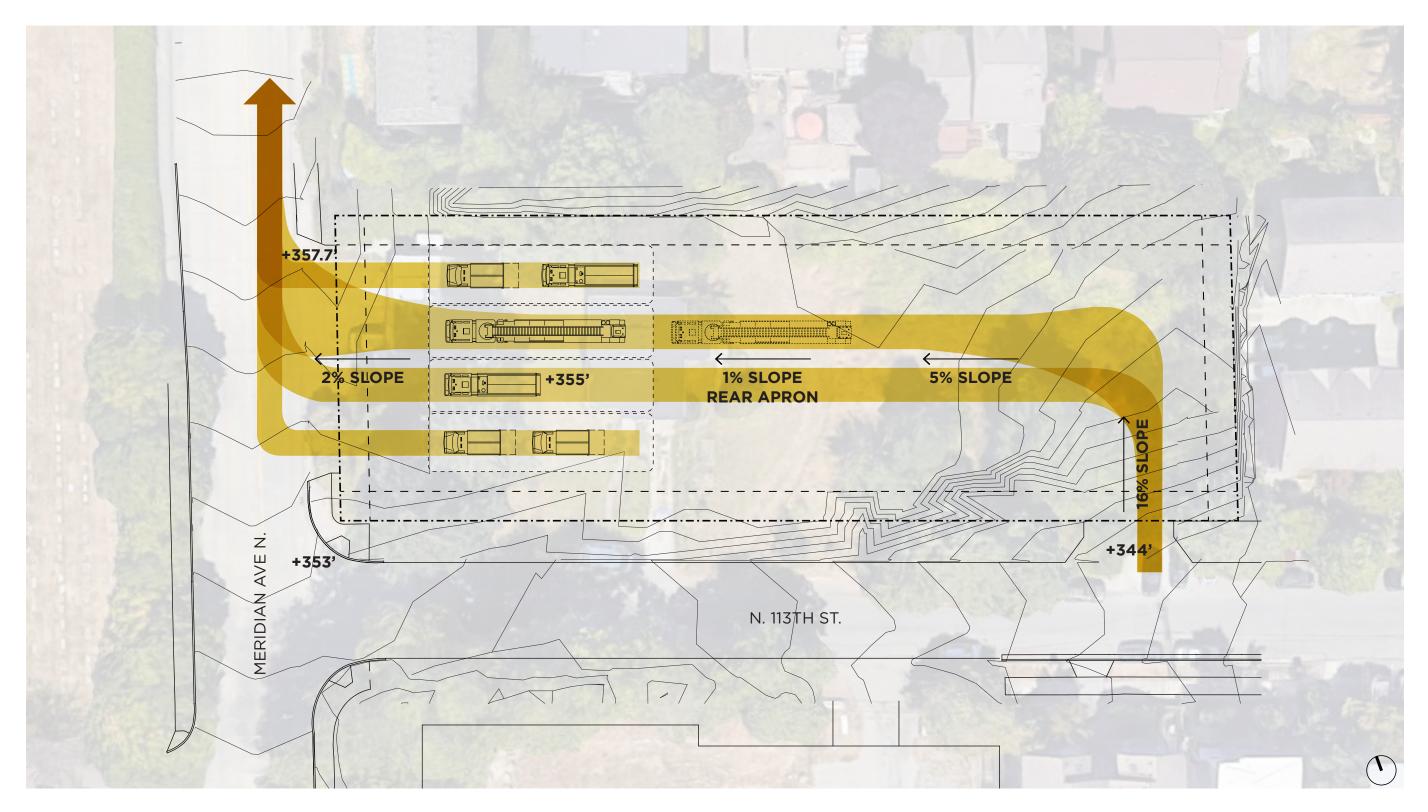


### **VICINITY MAP**





### **SITE CONSTRAINTS**





# **OPEN HOUSE & NEIGHBOR OUTREACH**



## **COMMUNITY OPEN HOUSE**

### FORMAT

- Virtual Project Update website only due to Covid-19 pandemic and Omicron variant
- Approximately 10 min recorded video presentation with translation services available
- Graphic boards and other information available on website
- Increases accessibility over in-person format at specific time and place

### **VIDEO PRESENTATION TOPICS**

- Introduction and Timeline
- Neighborhood and Context
- Design Goals
- Site Design
- Building Design







## **NEIGHBOR OUTREACH**

- Three most proximal neighbors to the North
- Discussed potential tree impacts and restoration
- Discussed construction impacts





# **STAKEHOLDER ENGAGEMENT**



### **STAKEHOLDER ENGAGEMENT**

#### SD Fire Workshop 1 - 10/11/2021

- Floor Plan Options and Massing
- Site Grading
- Fire Pole Transfer Concept

#### SD Fire Workshop 2 - 10/21/2021

- Apparatus Maneuvering Analysis
- Landscape Design
- Greenfactor Strategies

#### SD Fire Workshop 3 - 11/17/2021

- SDCI and SDOT Updates
- Structural and Circulation Plan Updates
- Mechanical and Plumbing Elements
- Exterior Building Design Updates

#### SD Fire Workshop 4 - 12/8/2021

- Heated Driveway
- Lighting Design Kickoff
- Beanery Layout Options
- Signalization Options

#### **SD Fire Workshop 5 - 1/12/2021**

- Floor Plan Updates
- Exterior Building Design Updates
- Schedule Updates
- Owner Coordination Items



#### Facility Operations Workshop - 11/17/2021

- Sustainable Systems and Design Elements
- Stormwater Design Strategy
- Rainwater Harvesting System Discussion
- Mechanical and Plumbing Design Strategies
- Controls Design Kickoff and Parameters

#### Seattle IT Workshop - 11/18/2021

- Bringing City Fiber to Site
- MDF Room Requirements
- Access Controls Planning
- Alerting System Planning
- Audio-Visual Needs
- Fire Alarm Planning

#### 1/17/2021 Elements

scussion Strategies meters

# **AGENCY UPDATES**



### AGENCY MEETINGS

#### SDOT 30% Street Improvement Permit Corrections Review - 11/10/2021

- Sidewalk and planting strip configuration along N 113th Street
- New established roadway width at N 113th Street
- Driveways and trash enclosure access
- Process for signal planning and design

#### SDCI Land Use Pre-Submittal Conference - 11/10/2021

- Project overview and schedule
- Design Commission coordination with MUP Process (Valerie Kinast)
- Seattle City Light coordination and service application (Ray Ramos)
- SDOT coordination and 30% Street Improvement Permit submittal (Jackson Keenan Koch)
- City Council Type V process coordination (Keetil Freeman)

#### SCL Electrical Service Application Processing - 1/5/2022

- Application for service submitted on 12/20/2021
- On-site Pre-Application meeting with engineering scheduled for 1/21/2022



### LAND USE CODE SUMMARY

#### SMC 23.45.570 Requirements

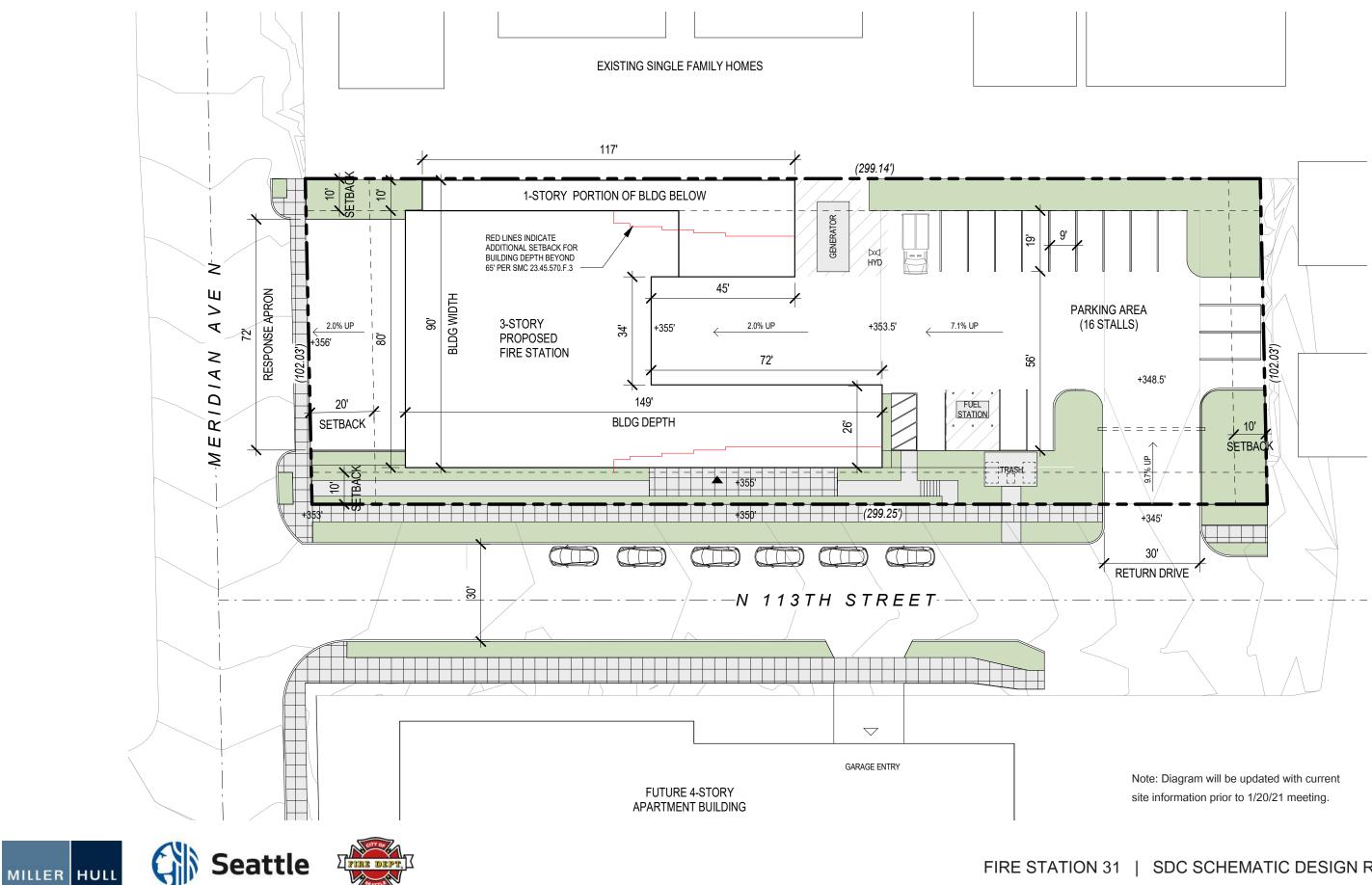
• Per SMC 23.51A.004, the primary section governing development standards for this project is SMC 23.45.570. Project is anticipated to **COMPLY** with all requirements for structure height (C), structure width (D), structure depth (E), front (F.1) and rear (F.2) setbacks, setbacks for specific items (F.4), parking (G), odors (H), and light and glare (I).

#### **Anticipated Departures Needed**

- SMC 23.45.570.F.3 Side Setbacks at North property line and South property line
- SMC 23.54.030.F.2.b.4 Curb Cut Widths
- SMC 25.11.070 Tree Protection



### **CURB CUTS AND SIDE SETBACKS**



### **ARBORIST REPORTS**

#### Arborist Report Prepared by Douglas Smith of Seattle Tree Consulting - 2/7/2020

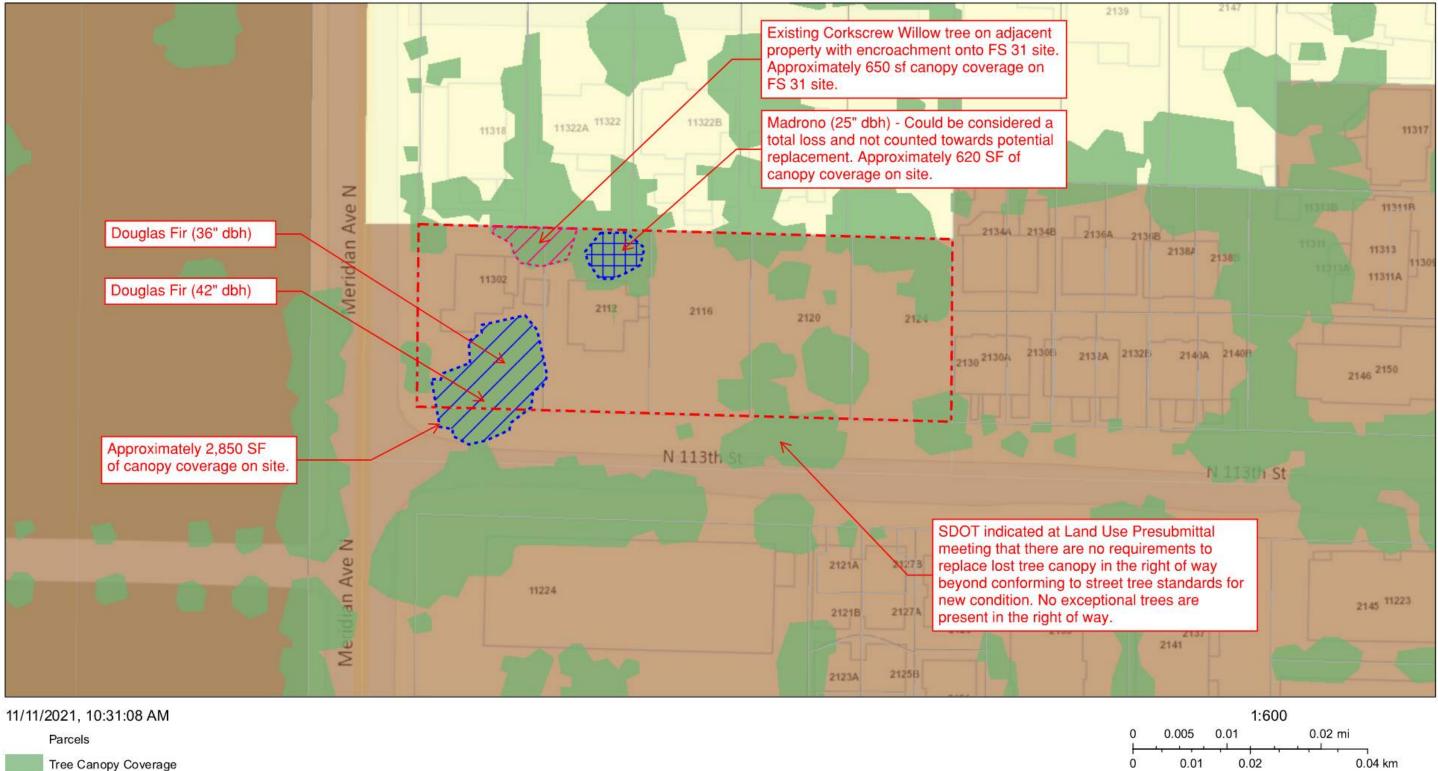
- (3) Total Exceptional Trees Identified
- Douglas Fir 42" DBH, 30' DLR, Condition 1 (Good), may have been topped and regrown with single leader
- Douglas Fir 36" DBH, 30' DLR, Condition 2 (Acceptable), topped and regrown multiples iterations
- Madrona 25" DBH, 25' DLR, Condition 3 (Declining), good structure, but excessive dead wood and minimal live foliage

#### Arborist Findings by Douglas Smith of Seattle Tree Consulting - 11/18/2021

- Multiple small not-"exceptional", not-"signifcant" trees are present at the properties to the North of the proposed building. These trees have driplines that do not extend, or barely extend, onto the Fire Station 31 property, and will not be impacted by the anticipated building footprint.
- At 11322 A Meridian Ave North there is one "significant" Corkscrew Willow, 21" DBH. This tree should be assigned a critical root zone diameter of 20' based on species and condition, and thus should not be affected by the project. This is a non-native tree that could be removed and replaced without a permit if desired.



### **TREE REPLACEMENT ANALYSIS**





### **TREE REPLACEMENT PROPOSAL**

- All three exceptional trees on-site must be removed to accommodate the operational footprint and needs of the new essential public safety facility.
- Project is currently vetting with SDCI replacement of equivalent canopy at another City-owned site.
- One possibility is the North Precinct site at 10049 College Way North, whichh has a wetland area whose habitat potential could benefit from the addition of a diversity of new plant types. Replacement at this location would also avoid the need for permanent or temporary irrigation systems to establish and maintain the trees.
- Options will continue to be studied in Design Development following input from SDCI.





# **ARTIST SELECTION**



### **DAMON BROWN - "CREATIVE LOU"**





I am a Seattle-based artist who, from an early age, knew I loved art and creating new designs. I drew inspiration from comic books as I spent countless hours exploring different images and heroic storylines which opened my eyes to artistic creation. As my imagination grew, I began to study various art movements, illustration styles, and urban art. This, in turn, taught to me how things like color, shape, story, and texture can manifest into something so vivid for people to feel and see. I was then able to blend my love for classical art and illustration. - Damon Brown





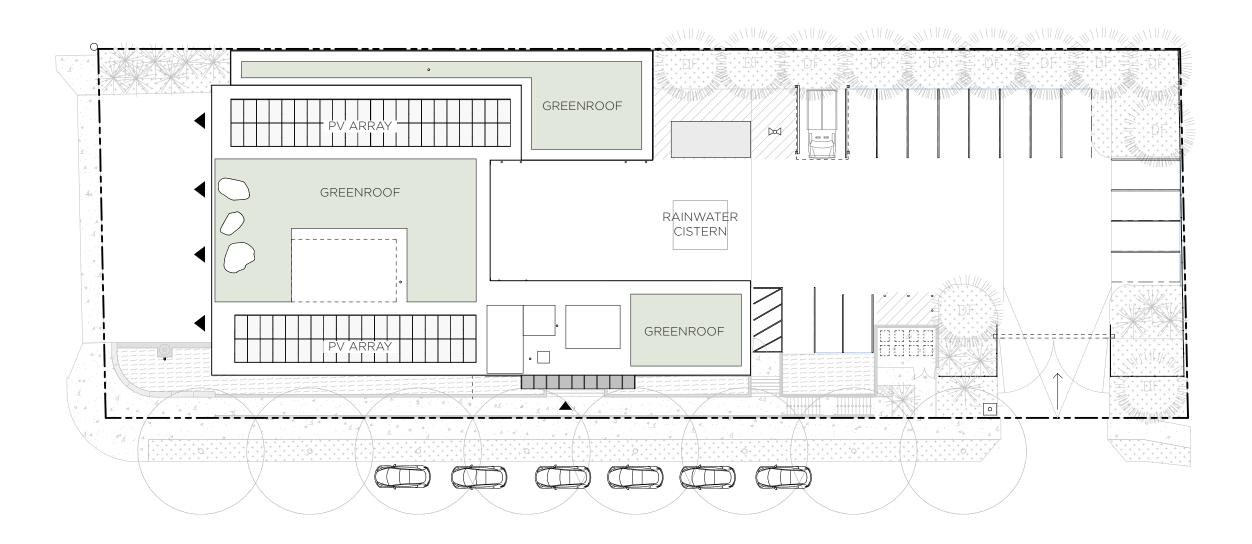
# **SUSTAINABILITY & MATERIALS**



## SUSTAINABILITY OVERVIEW

- LEED v4 Gold Certification
- Fossil Fuel-Free Facility
- Healthy Materials
- Large Photovoltaic Array

- Rainwater Harvesting for Flushing
- Stormwater Bioretention Facilities
- Tightly-Zoned Ventilation Concept
- Refrigerant-Free Heating & Cooling System





### ing ies ept oling System

### **LEED v4 GOLD CERTIFICATION**

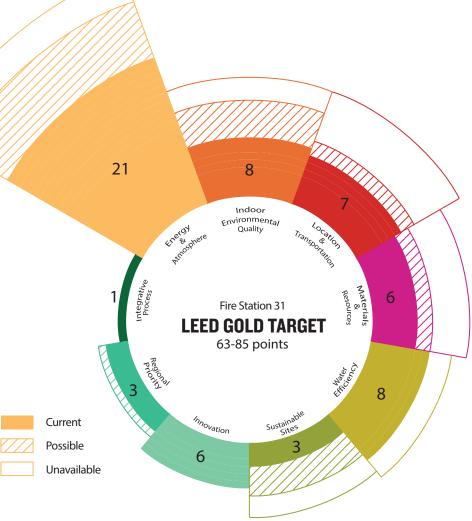
#### FS31

Yes ? No Max Pts

LEED-NC v4 Scorecard

63	22	25	110		Fotals (pre-certification estimates)						
Yes	2	No	Max	Certified 4	0-49 points Silver 50-59 points Gold 60-79 points Platinum 80	0 or mor Yes	e point	S No	Max		
1			1	Credit	Integrative Process	21	8	4	33	Enera	/ & Atmosphere
					· · ·	Y				Prereq.	Fundamental Commissioning and Verification
7	2	7	16	Locatio	on and Transportation	Ý				Prereq.	Minimum Energy Performance
-		n/a	16	Credit	LEED for Neighborhood Development Location	V				Prereq.	Building-Level Energy Metering
		1		-	OR	V				Prereq.	Fundamental Refrigerant Management
1			1	Credit	Sensitive Land Protection	6			6	Credit	Enhanced Commissioning
2			2	Credit	High Priority Site	12	6		18	Credit	Optimize Energy Performance
3	2		5	Credit	Surrounding Density and Diverse Uses	1			1	Credit	Advanced Energy Metering
		5	5	Credit	Access to Quality Transit			2	2	Credit	Demand Response
		1	1	Credit	Bicycle Facilities	1	2		3	Credit	Renewable Energy Production
		1	1	Credit	Reduced Parking Footprint	1			1	Credit	Enhanced Refrigerant Management
1			1	Credit	Green Vehicles			2	2	Credit	Green Power and Carbon Offsets
											·
3	4	3	10	Sustai	nable Sites	6	2	5	13	Materia	als & Resources
Y				Prereq.	Construction Activity Pollution Prevention	Y				Prereq.	Storage and Collection of Recyclables
	1		1	Credit	Site Assessment	Ý				Prereq.	Construction and Demolition Waste Management Planning
	2		2	Credit	Site Development, Protect or Restore Habitat	1	2	2	5	Credit	Building Life-Cycle Impact Reduction
	1		1	Credit	Open Space	1		1	2	Credit	Building Product Disclosure & Optimization - EPDs
		3	3	Credit	Rainwater Management	1		1	2	Credit	Building Product Disclosure & Optimization - Sourcing
2			2	Credit	Heat Island Reduction	1		1	2	Credit	Building Product Disclosure & Optimization - Material Ingredients
1			1	Credit	Light Pollution Reduction	2			2	Credit	Construction and Demolition Waste Management
8		3	11	Water	Efficiency	8	5	3	16	Indoor	Environmental Quality
Y				Prereq.	Outdoor Water Use Reduction	Y					Minimum IAQ Performance
Y				Prereq.	Indoor Water Use Reduction	Y				Prereq.	Environmental Tobacco Smoke (ETS) Control
Y				Prereq.	Building-Level Water Metering	2			2	Credit	Enhanced Indoor Air Quality Strategies
1		1	2	Credit	Outdoor Water Use Reduction	3			3	Credit	Low-Emitting Materials
6			6	Credit	Indoor Water Use Reduction	1			1	Credit	Construction Indoor Air Quality Management Plan
		2	2	Credit	Cooling Tower Water Use		2		2	Credit	Indoor Air Quality Assessment
1			1	Credit	Water Metering	1			1	Credit	Thermal Comfort
						1		1	2	Credit	Interior Lighting
6			6	Innova	tion in Design		1	2	3	Credit	Daylight
1			1	Credit	Innovation in Design: Equity? Gender Neutral ba	th	1		1_	Credit	Quality Views
1			1	Credit	Innovation in Design: Sustainable Wastewater M		1		1_	Credit	Acoustic Performance
1			1	Credit	Innovation in Design: O&M Toolkit?						
1			1	Credit	Pilot: Social Equity in the Project Team	3	1		4	Region	nal Priority
1			1_	Credit	TBD	3	1		4_		Regional Priority
1			1_	Credit	LEED <sup>®</sup> Accredited Professional					1	
_											












## **HEALTHY MATERIALS**

• Eliminate all building materials that include chemicals on the Miller Hull Red List





#### Wood Treatments



### **HEALTHY MATERIALS**

• Research and endeavor to eliminate additional contaminants as identified in the Washington State Council of Firefighters' "Healthy In, Healthy Out" manual

#### INTERNATIONAL AGENCY FOR **RESEARCH ON CANCER (IARC) CONTAMINANTS & CLASSIFICATIONS**

CONTAMINANT	NOTE
Acetaldehyde	IARC Group 2B carcinogens
Acrolein	IARC Group 3 carcinogens
Aniline	IARC Group 3 carcinogens
Antimony compounds	Toxicity similar to arsenic poisoning
Arsenic	IARC Group 1 Carcinogens, endocrine disruptor
Benzene	IARC Group 1 Carcinogens
Beryllium compounds	IARC Group 1 Carcinogens
1,3-Butadiene	IARC Group 2A carcinogens
Cadmium	IARC Group 1 Carcinogens, endocrine disruptor
Dibutyl phthalate	Endocrine disruptor

1,8-dinitropyrene	Sufficient evidence in experimental animals
Dioxins and dibenzofurans	Are suspected human carcinogens
Formaldehyde	IARC Group 1 Carcinogens
Mercury compounds	IARC Group 3 carcinogens
Naphthalene	IARC Group 2B carcinogens
Nickel	IARC Group 2B carcinogens
3-Nitrobenzanthrone	One of the strongest carcinogens known
Benzo(e)pyrene	IARC group 3 carcinogens
Benzo(a)pyrene	IARC Group 1 carcinogen
Styrene	IARC Group 2B carcinogens
Toluene	IARC Group 3 carcinogens
Xylene isomers and mixtures: o-ylenes, m-xylenes, p-xylenes	IARC Group 3 carcinogens







### **DESIGN DRIVERS**

### FIREFIGHTER HEALTH

- Effective contaminant control
- Thermal comfort and adjustability
- Daylight spaces for work
- Maximize quality of sleep through thoughtful lighting, alerting and acoustical design
- Reduce chemicals of concern in building materials to greatest extent feasible
- Design site and building for maximum physical and operational safety

#### **SUSTAINABILITY**

- Low operational energy use
- Low embodied carbon
- Water reuse

### **OPERATIONS**

- Every aspect of design serves to minimize response time
- Maximize apparatus maneuverability and minimize conflicts with other vehicle and pedestrians
- Specify low maintenance materials, systems, and landscaping
- Prioritize life cycle cost over first cost
- Ensure appropriate facility security

### EQUITY

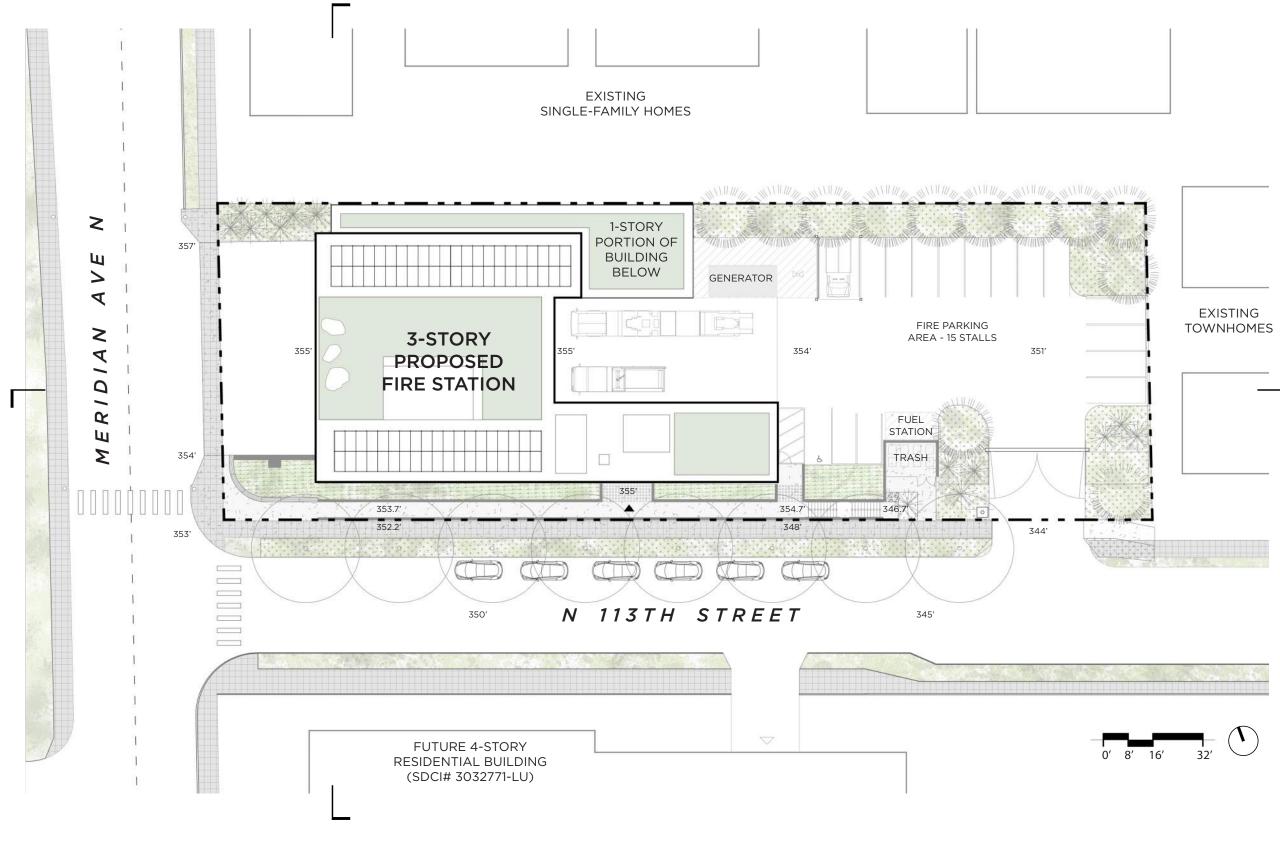
- Diverse stakeholder engagement
- Community engagement



## **SITE DESIGN**

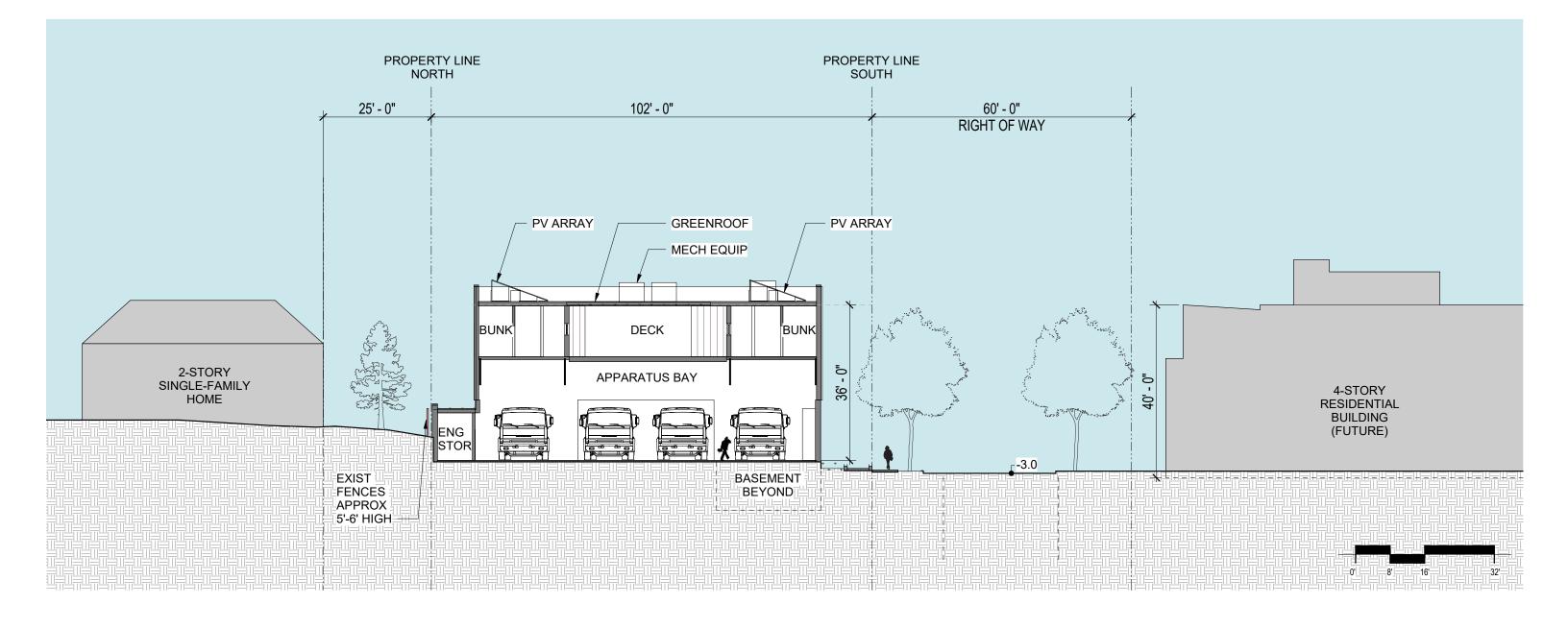


## **SITE PLAN**



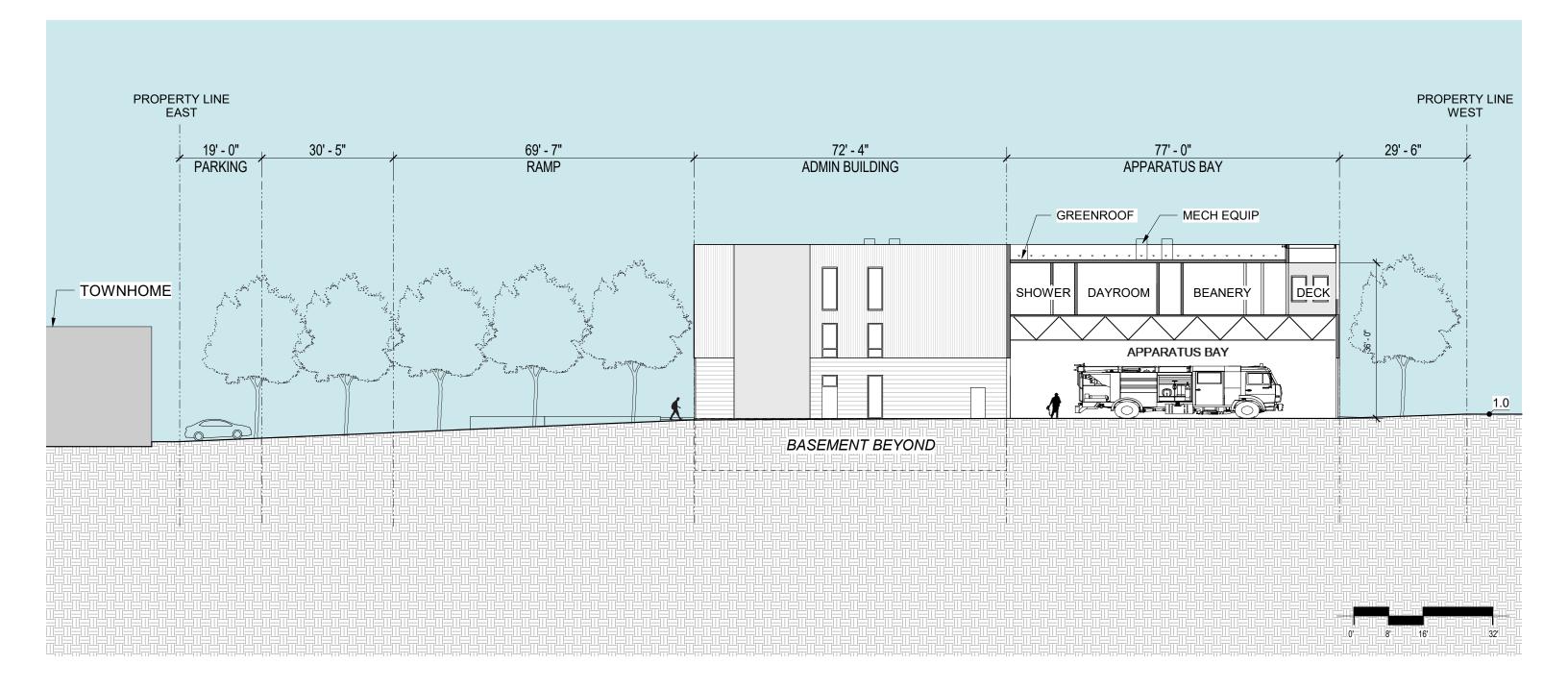


## **SITE SECTION**



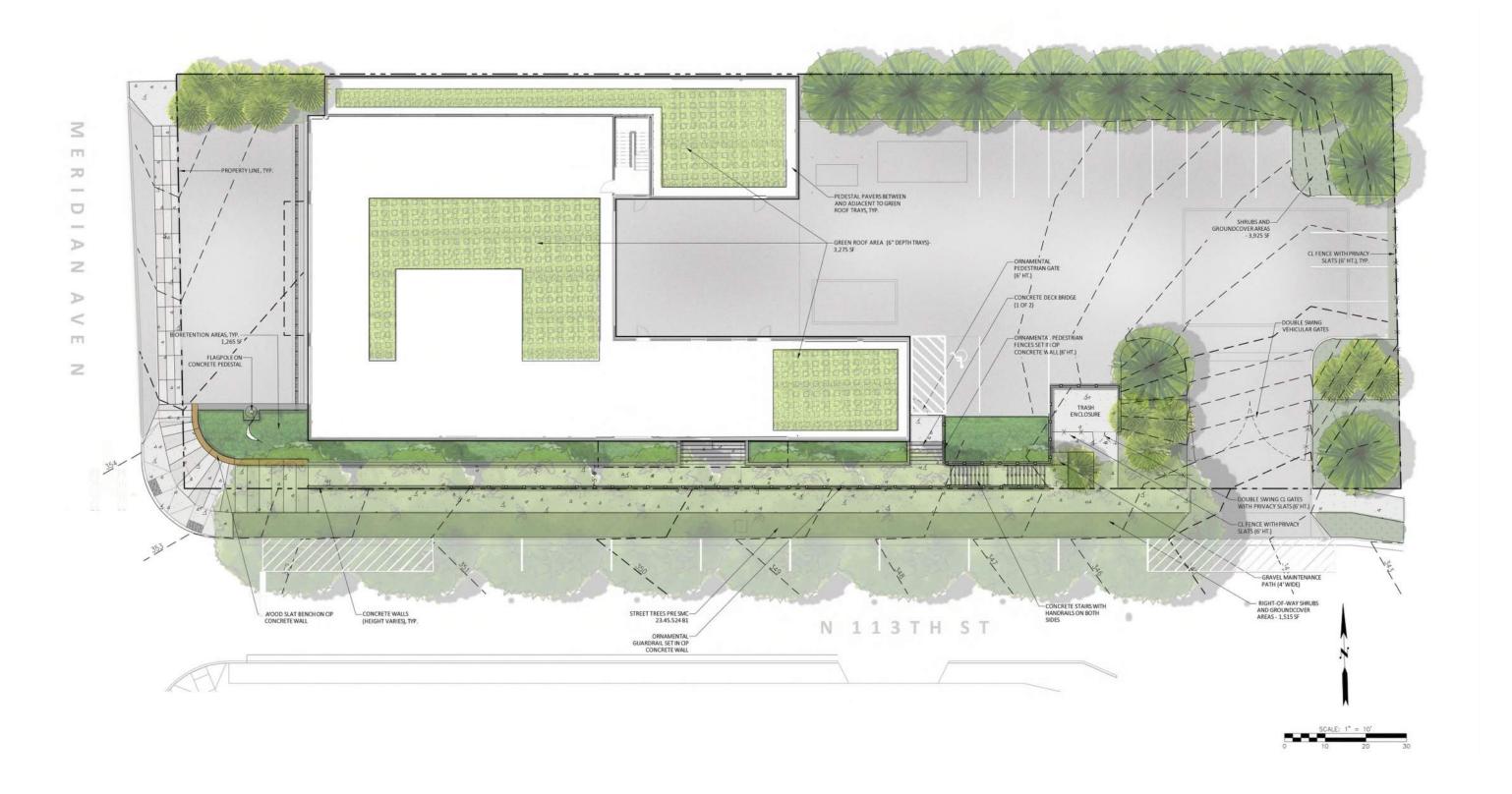


## **SITE SECTION**






### **LANDSCAPE PLAN**





FIRE STATION 31 | SDC SCHEMATIC DESIGN REVIEW | 36

### **LANDSCAPE DEVELOPMENT**









### LANDSCAPE DEVELOPMENT







concrete planks over bioretention area



horizontal board form finish



vertical board form finish



vertical groove finish

### LANDSCAPE DEVELOPMENT







concrete planks over bioretention area



horizontal board form finish



vertical board form finish

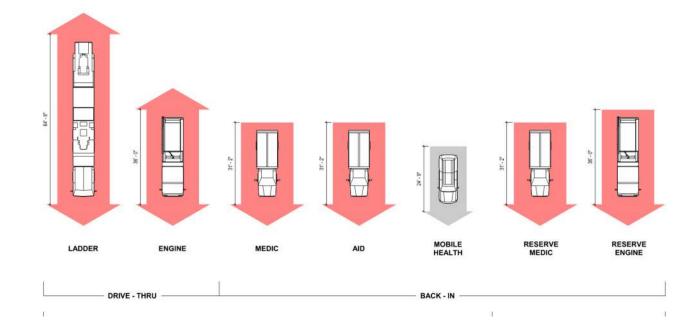


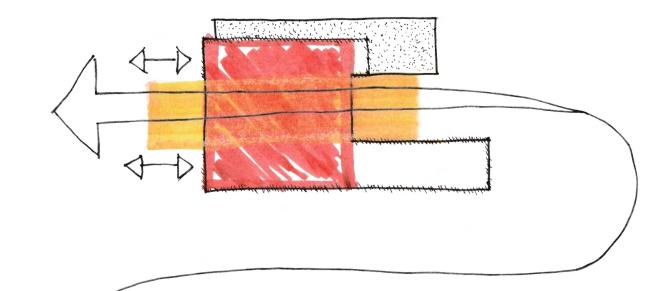
vertical groove finish

# **BUILDING DESIGN**



**CONCEPT** 





CONCEPT SKETCH

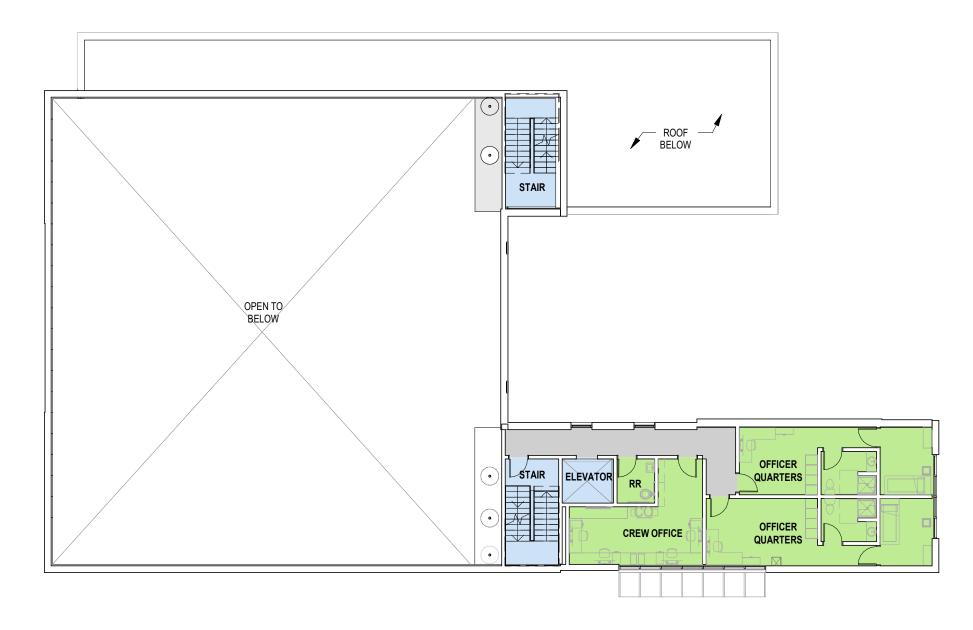
### STATION VEHICLES





LEVEL 1





0° 4° 8° 16' LEVEL 2

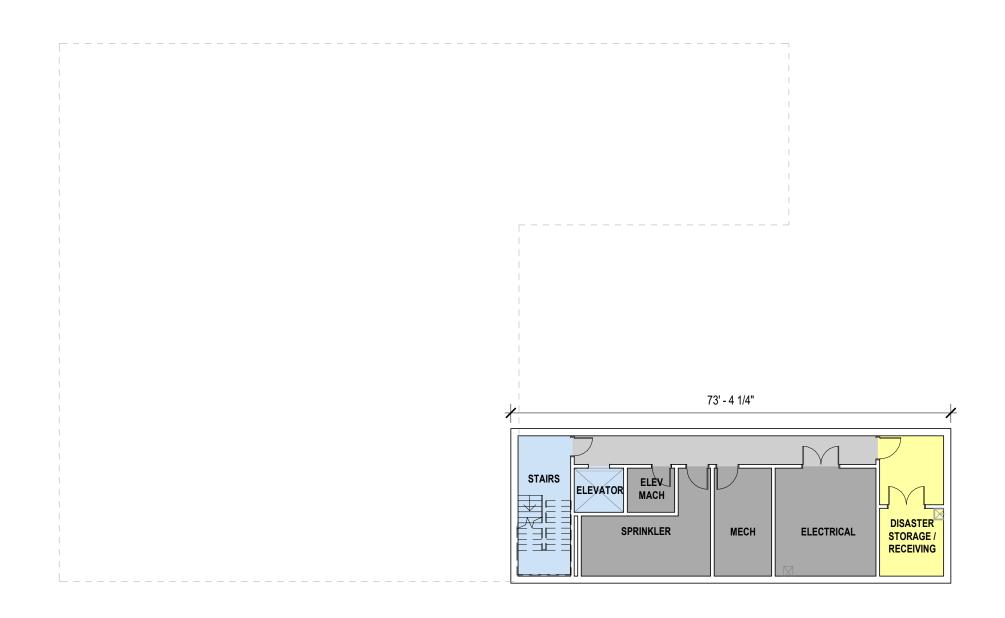




LEVEL 3










### **MATERIAL PALETTE**



BOARD & BATTEN WEATHERED WOOD



TEXTURED FIBER CEMENT PANEL



TRANSPARENCY AT APPARATUS BAYS - MERCER ISLAND FS 92 Miller Hull Partnership



WEATHERED WOOD AT FACADE - MULTNOMAH COUNTY Hennebery Eddy Architects





TRANSPARENCY AT ACTIVE AREAS - MERCER ISLAND FS 92 Miller Hull Partnership



### **SOUTH ELEVATION**





### **WEST ELEVATION**





## **PERSPECTIVE FROM STREET CORNER**

FIRE STATION













## **AERIAL PERSPECTIVE FROM NORTHEAST**









# **THANK YOU**

