

WASHINGTON STREET BOAT LANDING PIONEER SQUARE PRESERVATION BOARD EARLY GUIDANCE PACKAGE

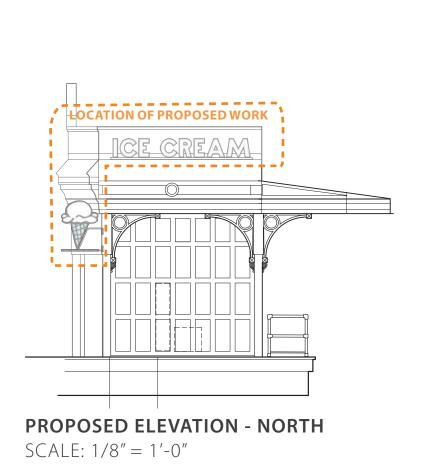
02.07.2024

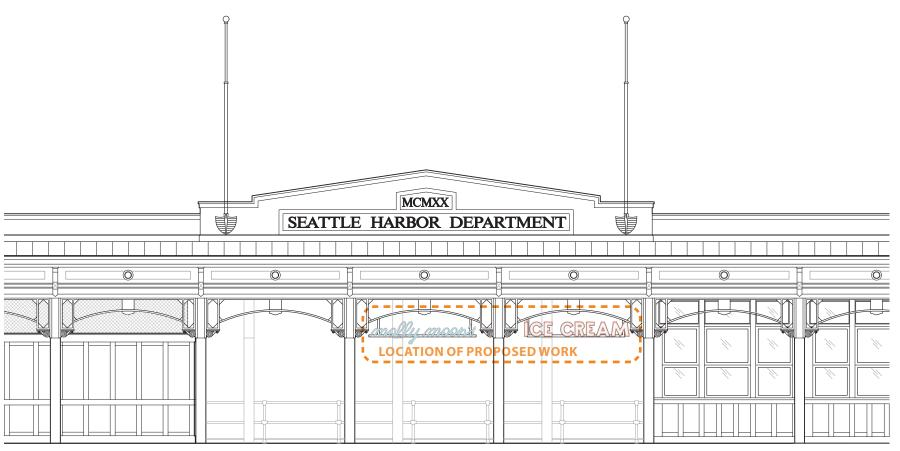
DESCRIPTION OF PROPOSED WORK

1. INSTALL SIGNAGE AT EXISTING WASHINGTON STREET BOAT LAND BUILDING TO COMPLIMENT APPROVED ICE CREAM CONCESSION TENANT IMPROVEMENT. INCLUDES (1) EXTERNALLY LIT BLADE SIGN AND (1) METAL FRAMED NEON SIGN ON NORTH ELEVATION, AND (2) NEON SIGNS ON EAST ELEVATION.

ALL ATTACHMENTS AT HISTORIC METAL STRUCTURE TO BE MADE WITH CUSTOM FABRICATED NON MARRING CLAMPING ARMATURES.
ATTACHMENTS AT (E) CLADDING TO BE PATCHED AND FILLED TO MATCH AT COMPLETION OF TENANCY.

NOTE LETTERS DO EXCEED ALLOWABLE SIZE PER PRESERVATION GUIDELINES. DUE TO THE SATELLITE NATURE OF THE STRUCTURE IN BOTH THE HISTORIC DISTRICT AND THE WATERFRONT PROMENADE, A VARIANCE IS REQUESTED TO ACHIEVE APPROPRIATE VISIBILITY. SEE VICINITY MAP, DIMENSIONING DETAILS AND RENDERINGS FOR CLARIFICATION.

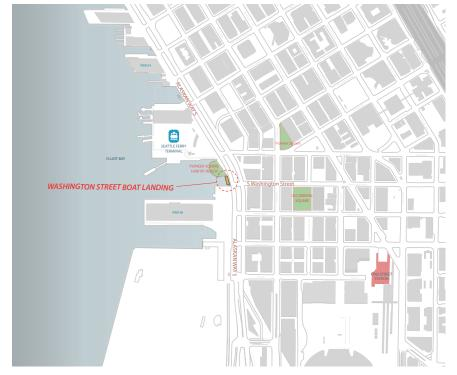




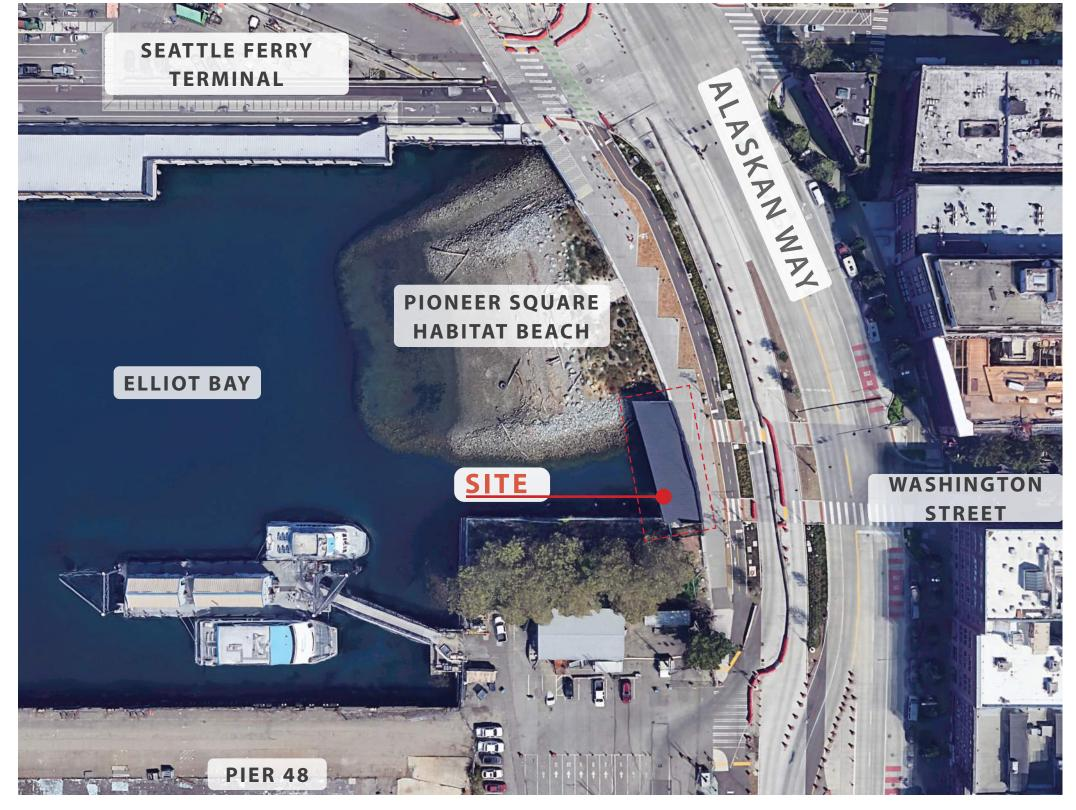
PROPOSED ELEVATION - EAST

SCALE: 1/8'' = 1'-0''

SITE MAP



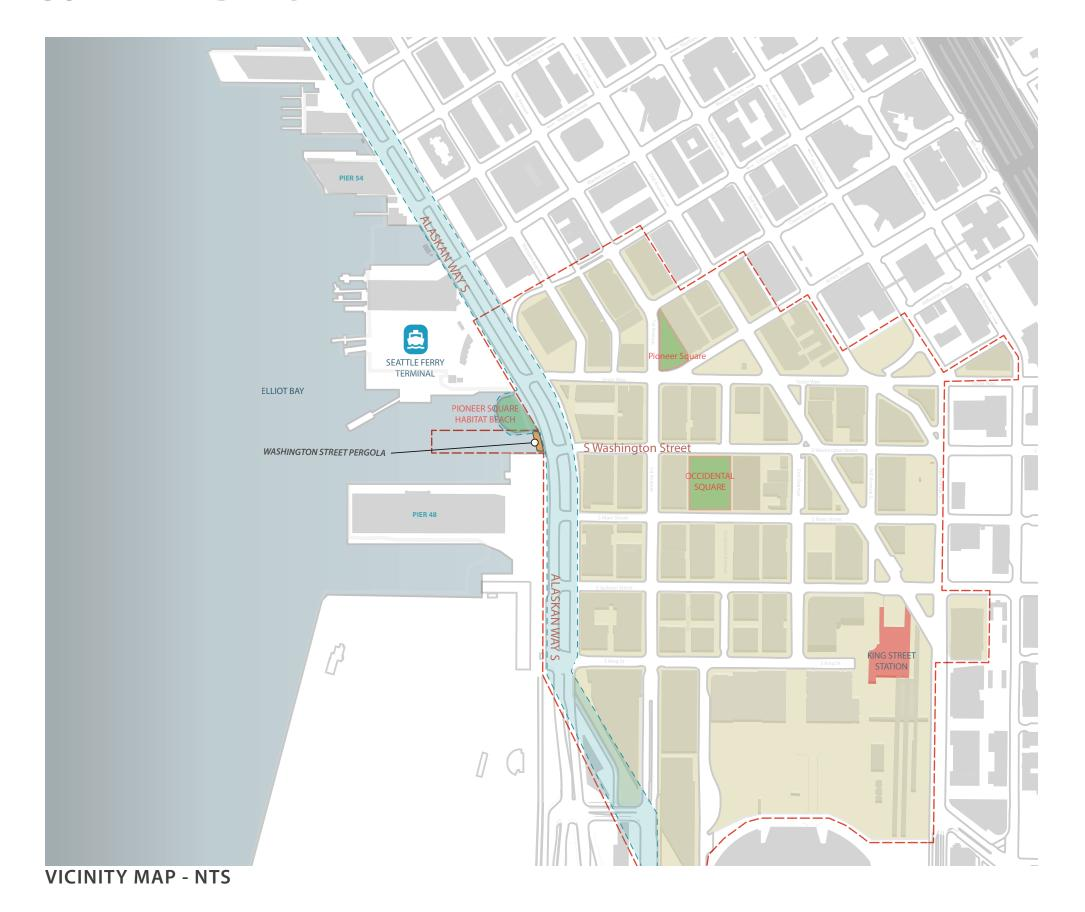
VICINITY MAP - NTS





SITE MAP - NTS

CONTEXT DIAGRAM









HISTORIC DISTRICT


WATERFRONT REDEVELOPMENT

Molly Moon's Ice Cream @ Washington Street Boat Landing

HISTORIC PHOTOS



2009



III. STEAMSH

ca. 1937


Pioneer Square Preservation Board: EARLY GUIDANCE

Molly Moon's Ice Cream @ Washington Street Boat Landing

EXISTING PHOTOS



EXTERIOR ELEVATION - EAST



EXTERIOR ELEVATION - SOUTH

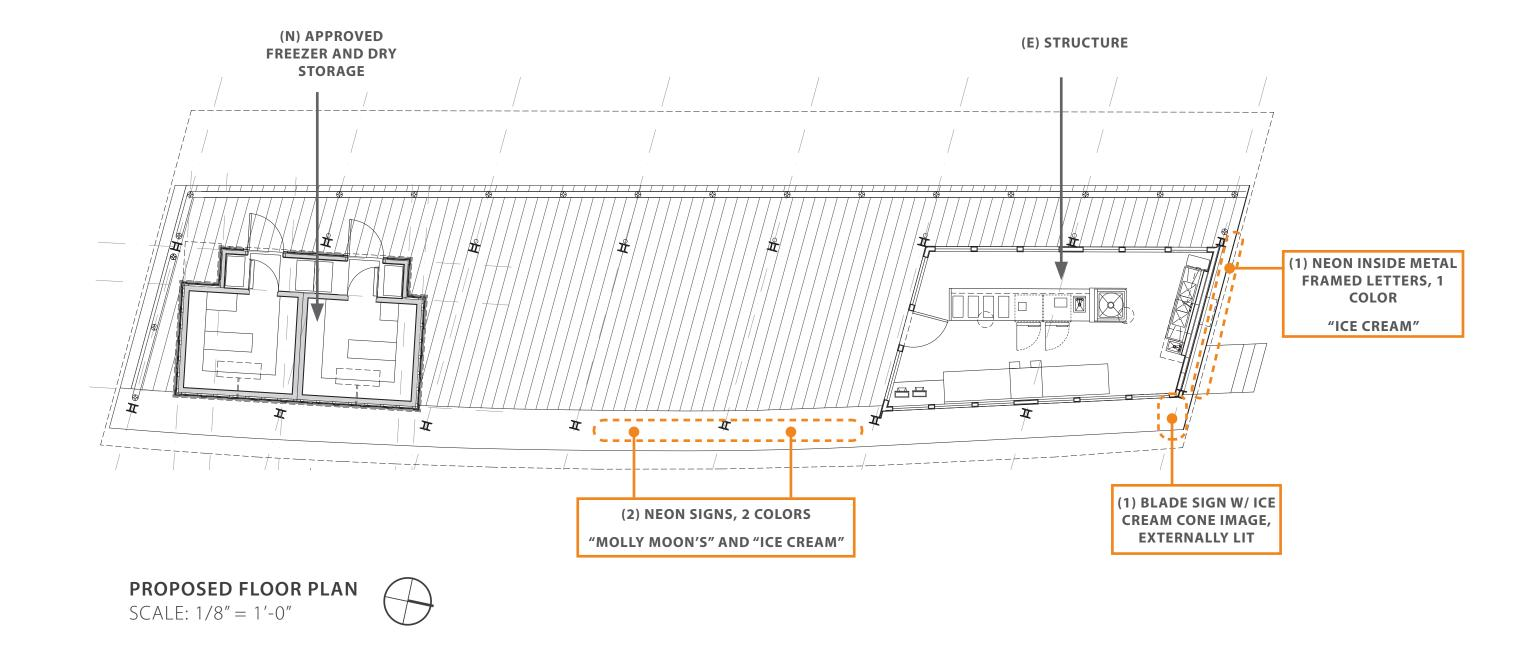


EXTERIOR ELEVATION - NORTH

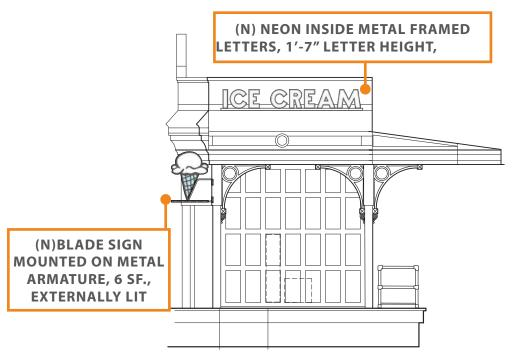


EXTERIOR ELEVATION - WEST

FLOOR PLAN

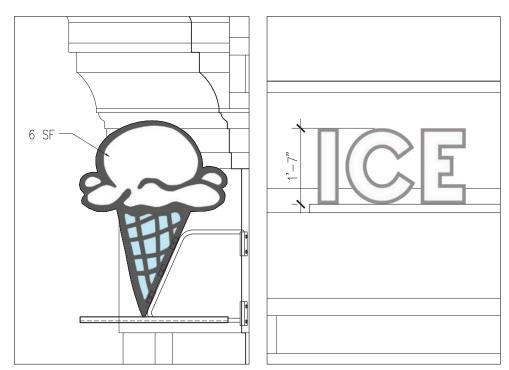


ELEVATIONS

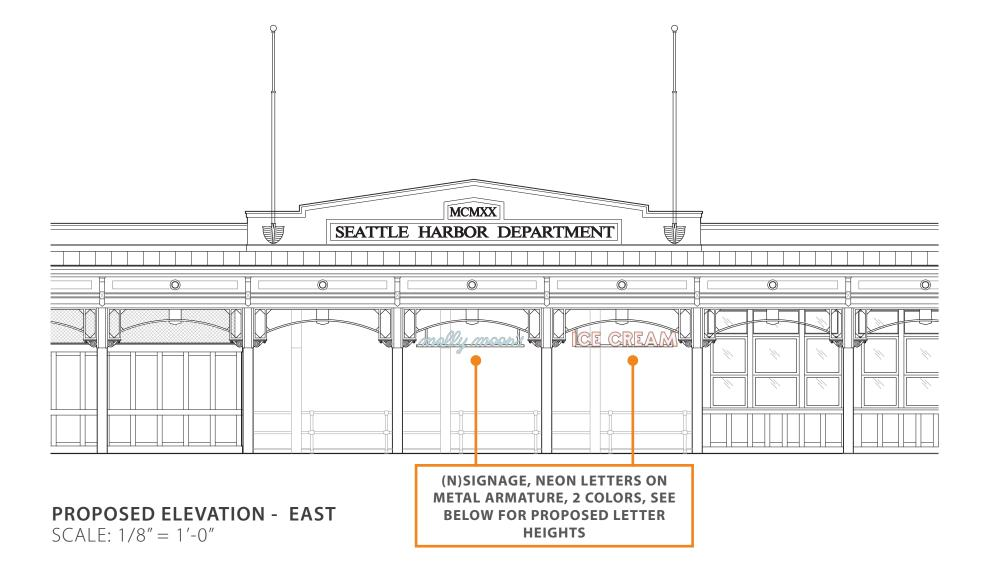


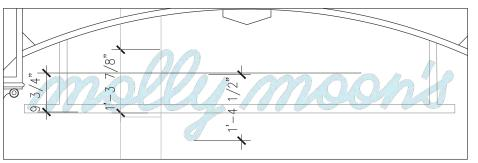
PROPOSED ELEVATION - NORTH

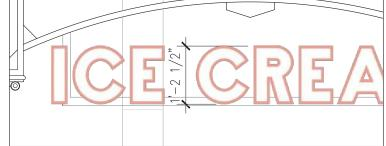
SCALE: 1/8" = 1'-0"



PROPOSED SIGNAGE DIMENSION - NORTH SCALE: 1/2" = 1'-0"

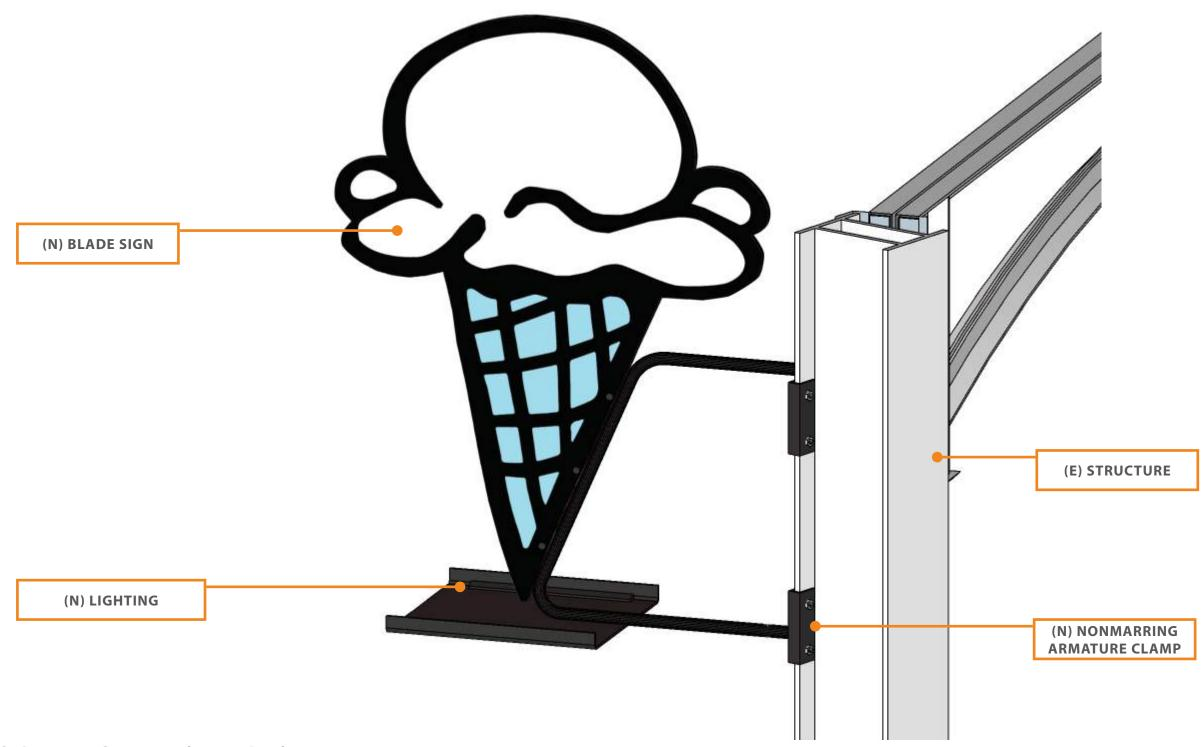






PROPOSED SIGNAGE DIMENSION - EAST SCALE: 1/2" = 1'-0"

DETAIL



PROPOSED SIGN ATTACHMENT (EXAMPLE)

