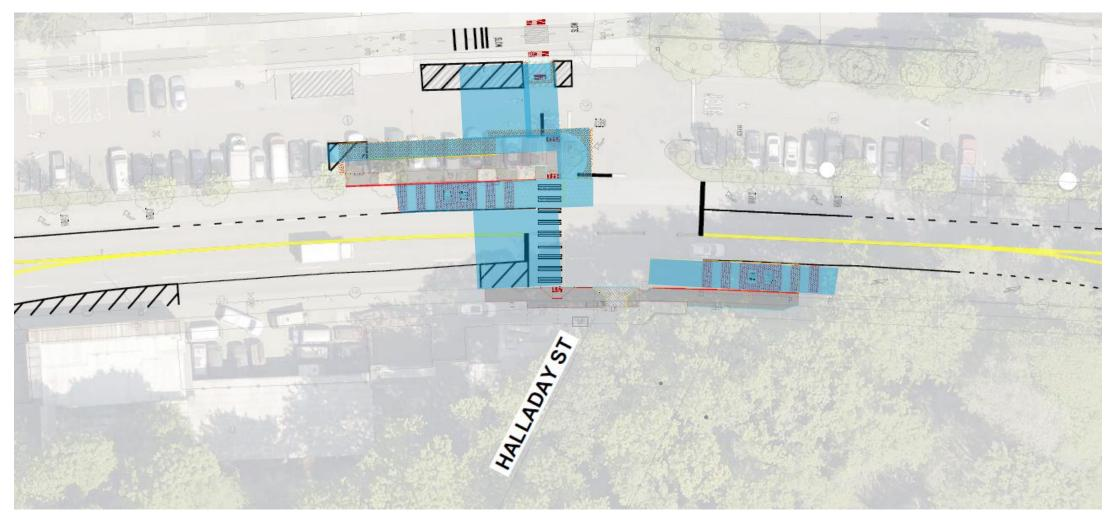
## Route 40: Transit Plus Multimodal Corridor Project

Westlake Ave N Neighborhood December 2024

The purpose of this document is to provide neighbors information on what infrastructure and transit improvements we will be installing and their locations.

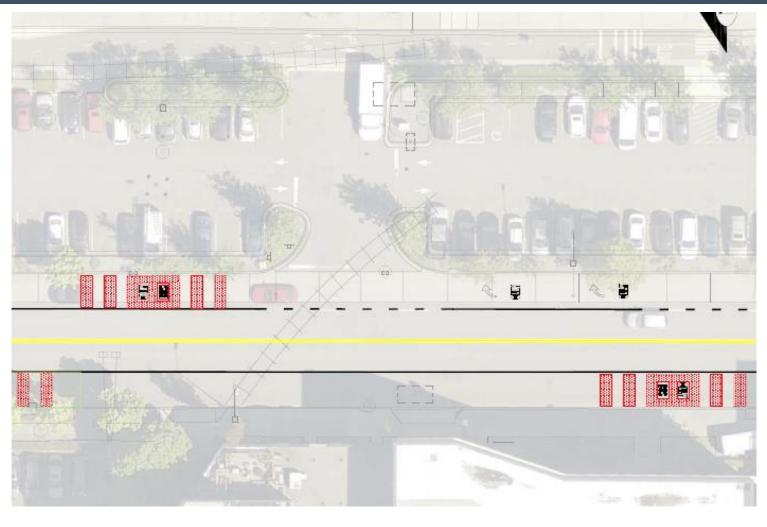




Project upgrades (Ex. Drainage, utilities, pavement)

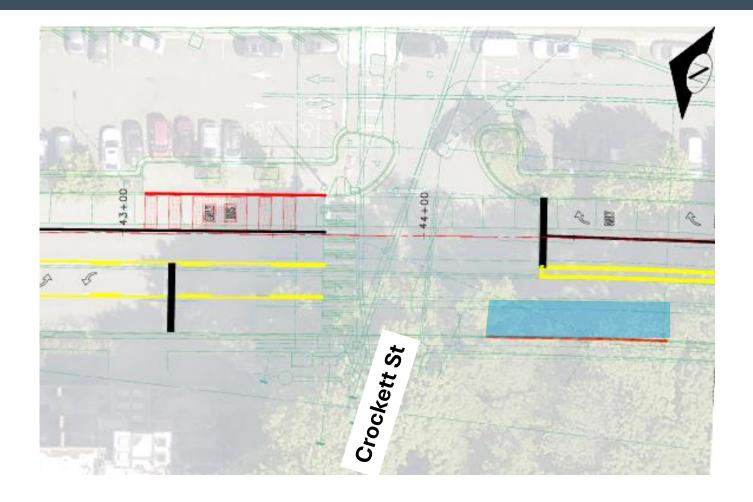






Project upgrades (Ex. Drainage, utilities, pavement)

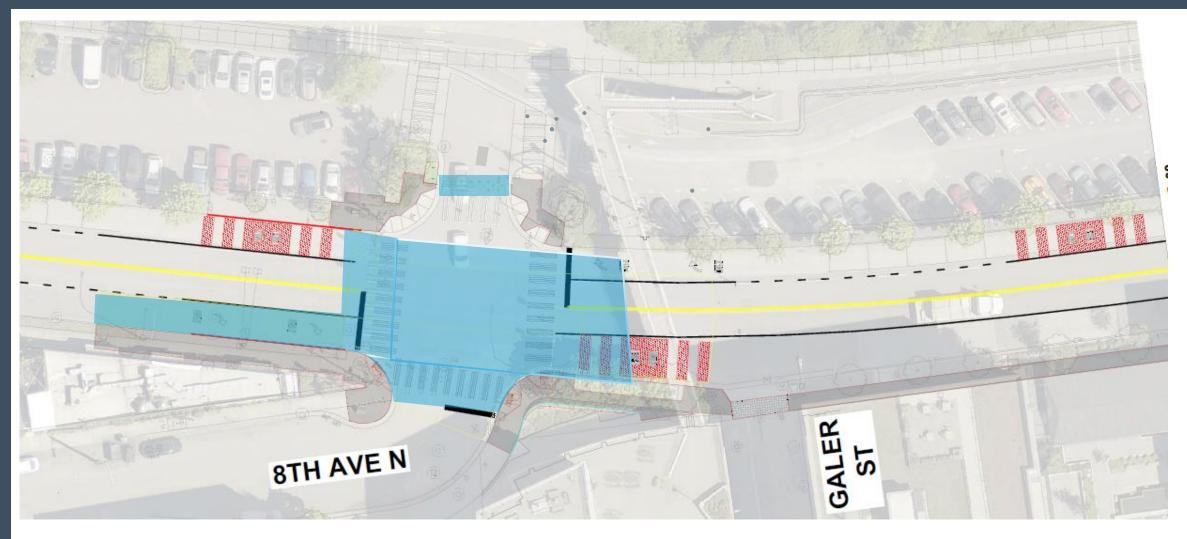




Project upgrades (Ex. Drainage, utilities, pavement)





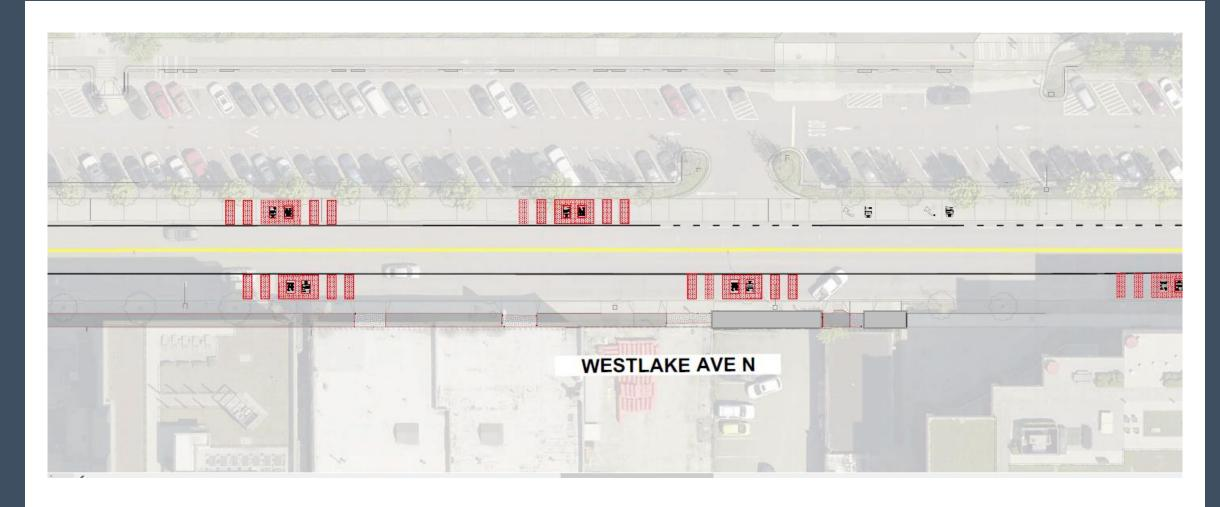


Project upgrades (Ex. Drainage, utilities, pavement)

Freight and Bus only lanes



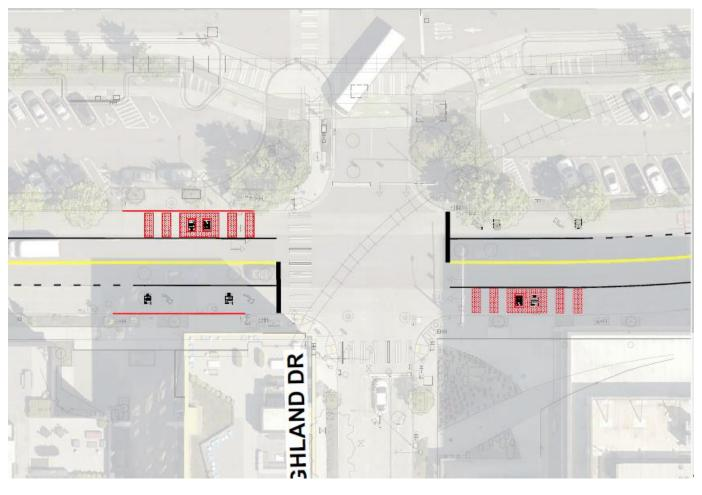
**Seattle**Department of Transportation



Project upgrades (Ex. Drainage, utilities, pavement)



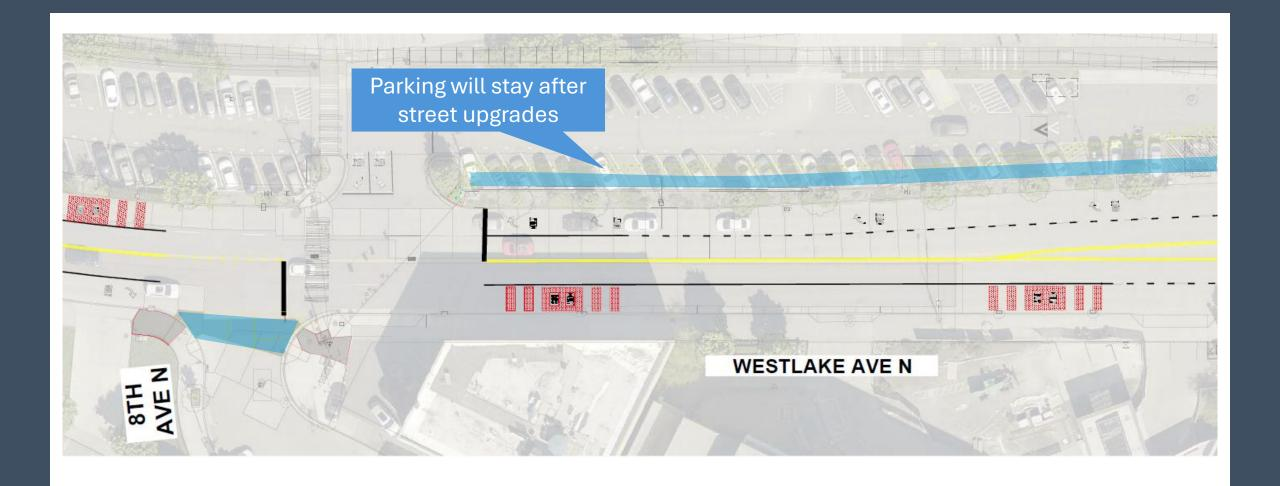




Project upgrades (Ex. Drainage, utilities, pavement)



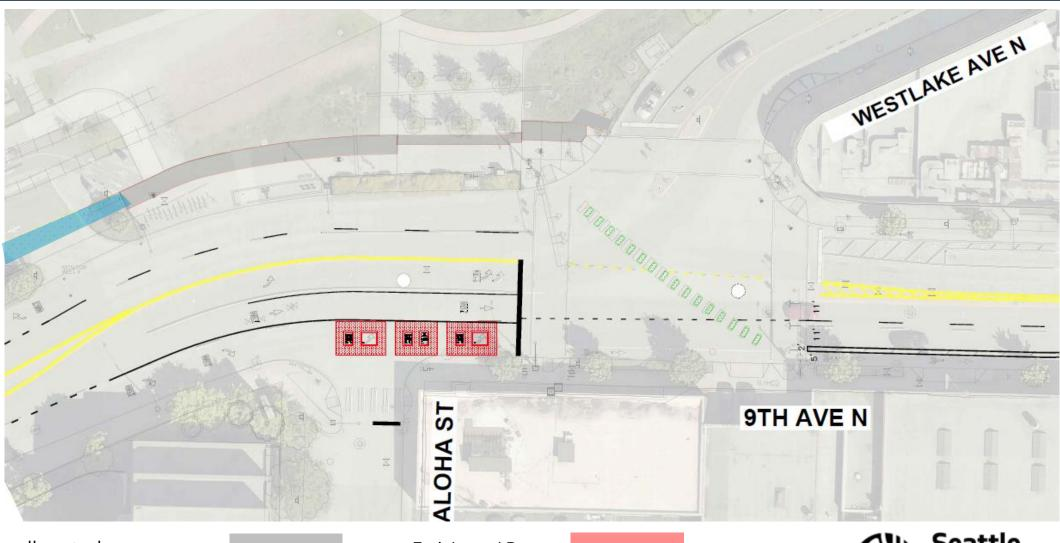




Project upgrades (Ex. Drainage, utilities, pavement)







Project upgrades (Ex. Drainage, utilities, pavement)

