

Metro RapidRide H Line Downtown Seattle to Delridge to Burien

Seattle Bicycle Advisory Board Therese Casper March 1, 2017







Our mission, vision, and core values

Mission: deliver a high-quality transportation system for Seattle

Vision: connected people, places, and products

Committed to **5 core values** to create a city that is:

- Safe
- Interconnected
- Affordable
- Vibrant
- Innovative

For **all**

Presentation overview

- 1. Seattle's RapidRide Expansion Program
- 2. Metro RapidRide H Line overview
- 3. Options to improve riding transit, walking, and biking
- 4. Outreach and next steps

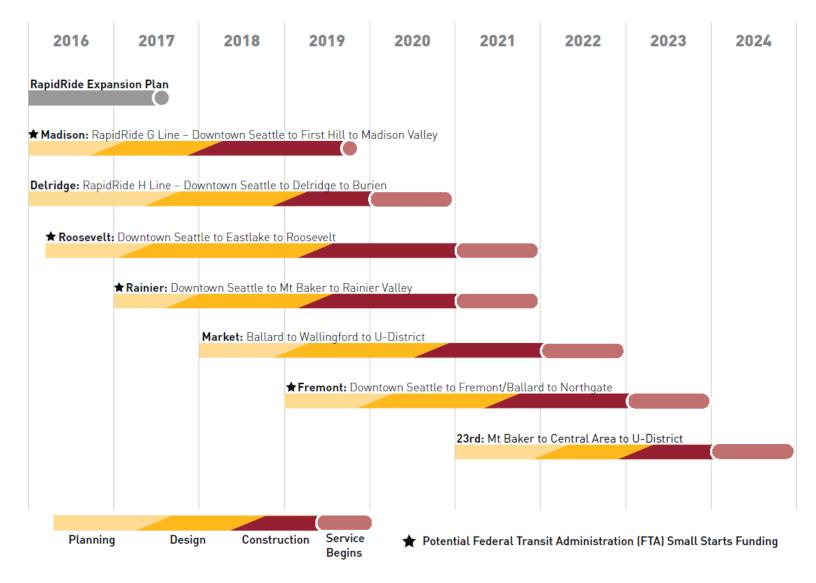


Service in Seattle

- Upgrades 7 lines
- Adds 50,000 daily riders by 2035
- Creates over
 a 60-mile network
- Offers **10-minute** or better service



Seattle program timeline



Schedule subject to change

2. Metro RapidRide H Line overview

Overview

Metro RapidRide H Line will:

- Serve Downtown Seattle to Delridge to Burien
- Upgrade King County Metro Route 120 to RapidRide
- Begins service in 2020

DELRIDGE - H LINE

Downtown Seattle to Delridge to Burien

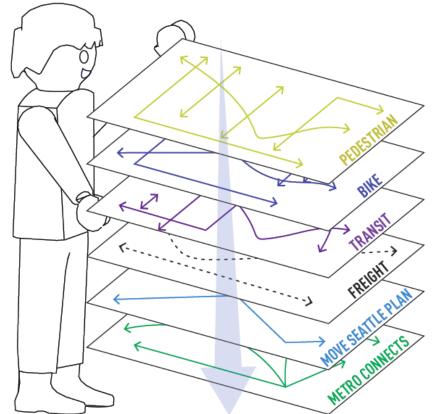




What we've done so far

Over the last two years, we've:

- Gathered existing conditions
- Considered what types of street improvements could be made
- Reviewed modal plans
- Gathered public feedback



Existing conditions

- 4 miles
- 235 driveways
- Bike lanes and sharrows
- Unrestricted on-street parking and no parking
- 6,300 daily bus boardings
- 22% of survey respondents use transit more than 3 times per week
- Average Daily Traffic declined about 10% since 2009



Community summary

	Delridge	Seattle
Population	20,800	624,681
Multi-family homes	42%	N/A
Single family homes	36%	N/A
Households without cars	9%	16%
Households below 200% of poverty	31%	26%

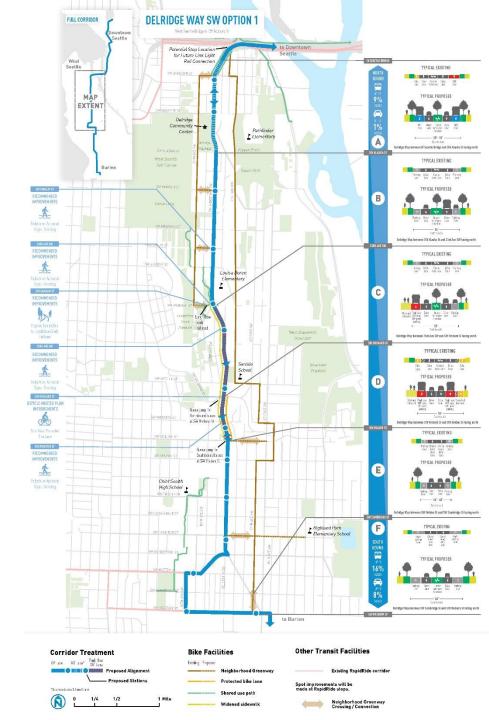
What we've learned



- Unique street with a varied streetscape
- Street design is heavily oriented toward people driving
- From the community:
 - want faster bus service and a safer street
 - divided on bike improvement locations (Delridge or adjacent residential streets)

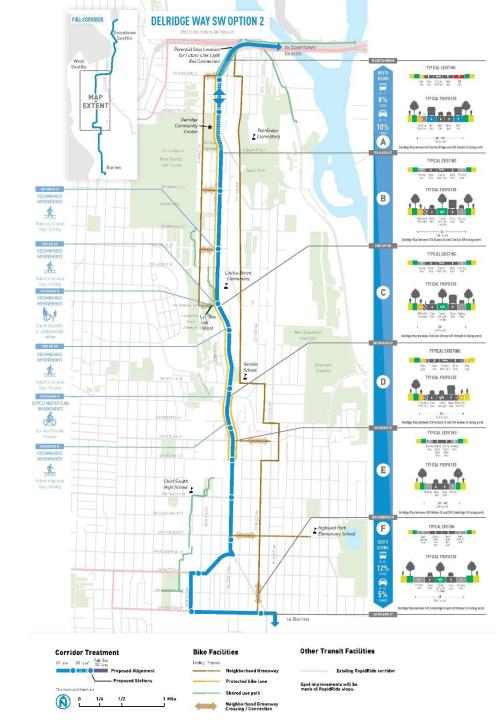
Option 1

- All day and peak period bus-only lanes
- Wider sidewalk from 23rd Ave SW to SW Holden St
- Improved pedestrian crossings
- New neighborhood greenways connections



Option 2

- All day bus-only lanes
- Keep existing protected bike lanes and add new protected bike lanes on portions of Delridge
- Improved pedestrian crossings
- New neighborhood greenways connections



Key improvements*

	Option 1	Option 2
New greenway connections	5	5
Improved pedestrian crossings	3	3
New ADA ramps	17	17
Bus only lanes	1.4 miles (all day) + 1.2 miles (peak hours only)	1.4 miles (all day)
Protected bike lane	0.3 miles	2.9 miles
Widened sidewalk	0.9 miles	0.0 miles
Landscaped median	2.5 miles	1.8 miles

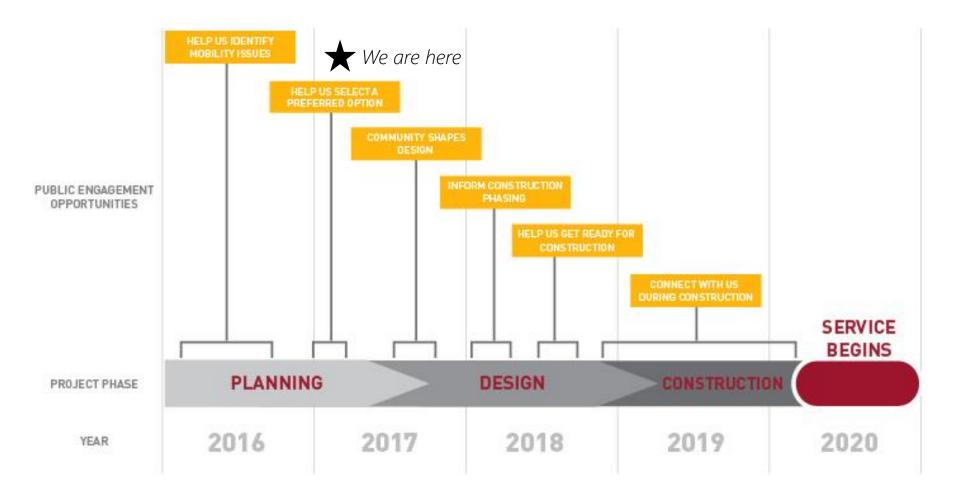
*Numbers are based on concept design and are subject to change

Outcomes*

	Option 1	Option 2
Bus travel time Range for north and southbound	Up to 9 – 16% faster	Up to 8 – 12% faster
Traffic travel time Range for north and southbound	Up to 1 – 8% faster	Up to 5 – 10% slower
On-street parking	Some all-day parking converted to off-peak parking only and new off-peak parking added	Up to 73% of parking retained as a mix of all-day and off-peak
Loading zones	No loading zones removed	Small number of loading zones relocated
Street trees For any street tree removed, two trees are planted within the neighborhood	Up to 80% of street trees retained	Minimal loss of street trees

*Numbers are based on concept design and are subject to change

Schedule & outreach opportunities



Next steps

- Solicit input on options
 - Online open house
 - Survey
 - In-person outreach to people who travel along the corridor
 - Community and advisory board briefings





RapidRide@seattle.gov | 206-684-5189 www.seattle.gov/transportation/rapidrideexpansion.htm

www.seattle.gov/transportation



MOVE SEATTLE

The Levy to

