



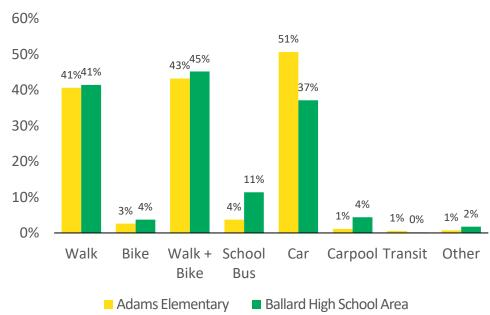




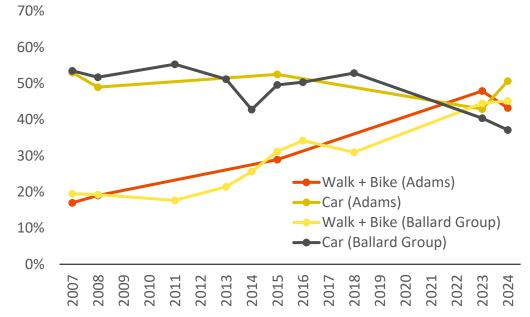


### **Adams Elementary School**

How are students getting to and from school?



#### How has getting to and from school changed over time?



## **Ballard High** School Area

- Adams
- Catharine Blaine
- Greenwood
- Lawton
- Loyal Heights
- Magnolia
- Salmon Bay
- West Woodland
- Whittier

44%













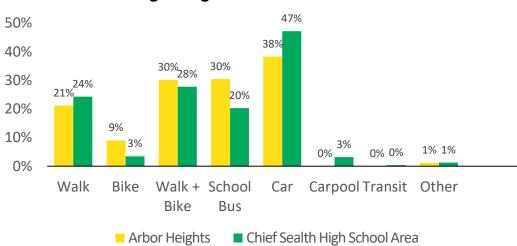






### **Arbor Heights Elementary School**

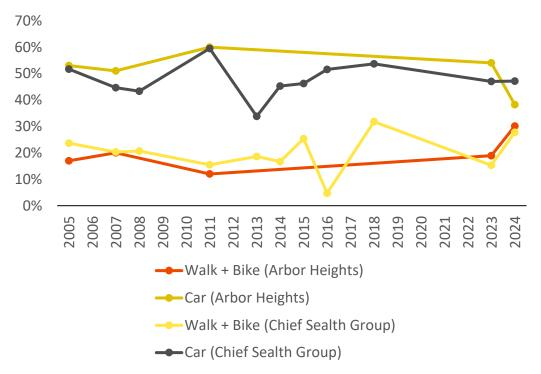
#### How are students getting to and from school?



## Chief Sealth High School Area

- **Arbor Heights**
- Concord International
- Highland Park
- Roxhill
- Sanislo
- West Seattle
- STEM K-8 @ Boren

#### How has getting to and from school changed over time?



31%

Students getting to your school in an active way

#### Notes

Walking and biking is increasing at your school!













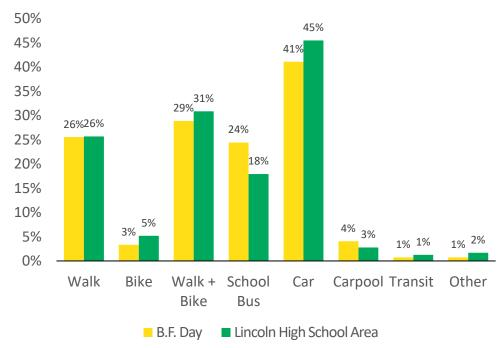




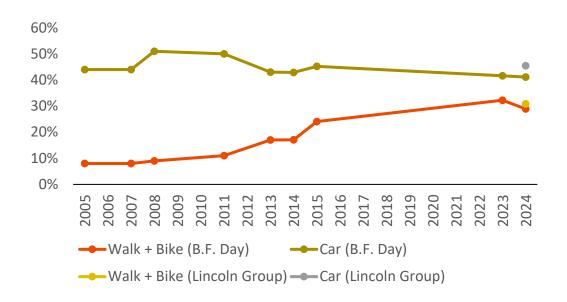


### **B.F. Day Elementary School**

How are students getting to and from school?



How has getting to and from school changed over time?



## Lincoln High School Area

- B.F. Day
- John Stanford International
- McDonald International
- John Hay
- Frantz Coe

30%













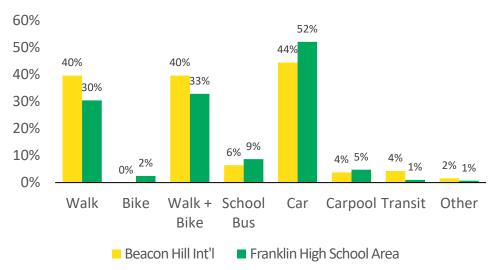




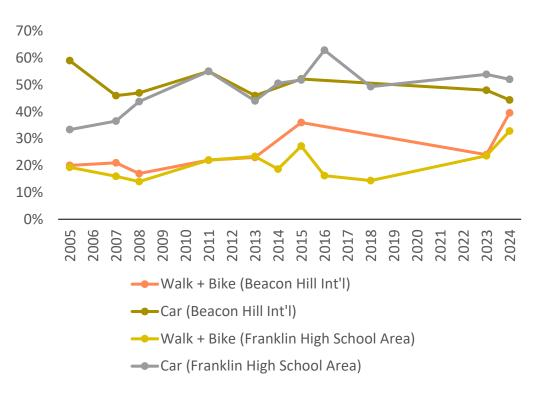


### **Beacon Hill Intl' Elementary School**

How are students getting to and from school?



### How has getting to and from school changed over time?



## Franklin High School Area

- Beacon Hill
- Dearborn Park International
- Hawthorne
- Kimball
- Martin Luther King Jr.
- Maple
- John Muir
- Orca K-8

42%

Students getting to your school in an active way

### Notes

Beacon Hill's response rate was 21% so responses may not accurately depict the whole school.













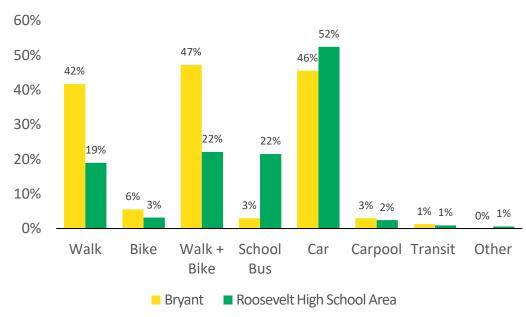




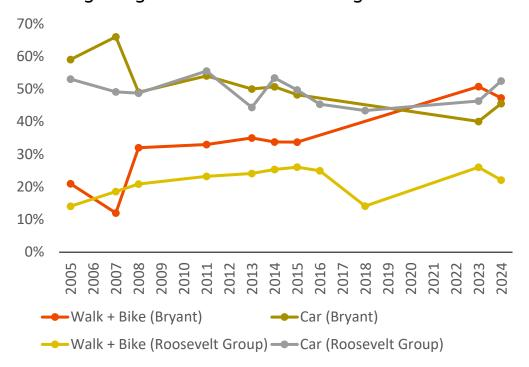


### **Bryant Elementary School**

How are students getting to and from school?



#### How has getting to and from school changed over time?



# Roosevelt High School

#### Area

- **Daniel Bagley**
- **Bryant**
- Cascadia
- Decatur
- Green Lake
- Laurelhurst
- Sand Point
- International
- **Thornton Creek**
- View Ridge

47%

Students getting to your school in an active way

### **Notes**

Bryant's response rate was 24% so responses may not accurately depict the whole school.













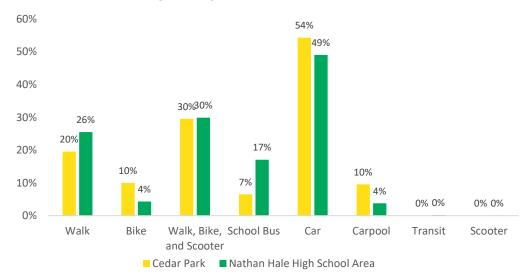




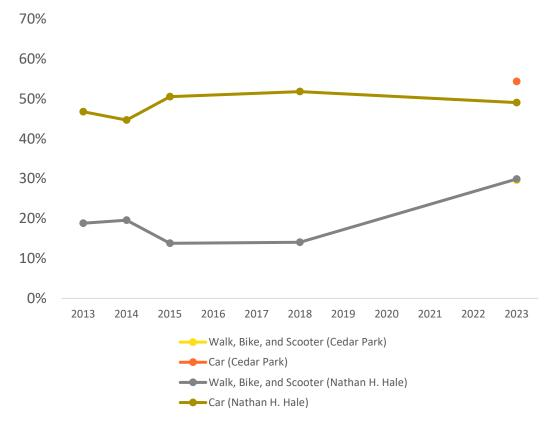


### **Cedar Park Elementary School**

How are students getting to and from school?



### How has getting to and from school changed over time?



## Nathan Hale High School Area

- Cedar Park
- Olympic Hills
- Olympic View
- John Rogers
- Sacajawea
- Wedgwood
- Hazel Wolf K-8
- Summit K-12

### 30%

Students getting to your school in an active way

### Notes

This is the first time your school has completed the travel tally.













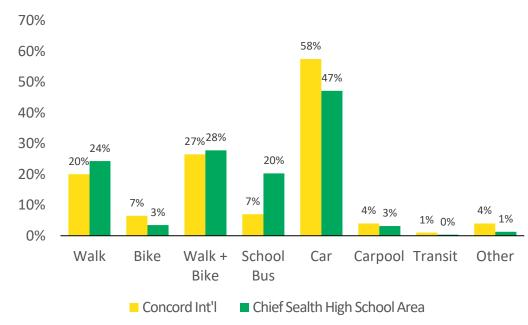




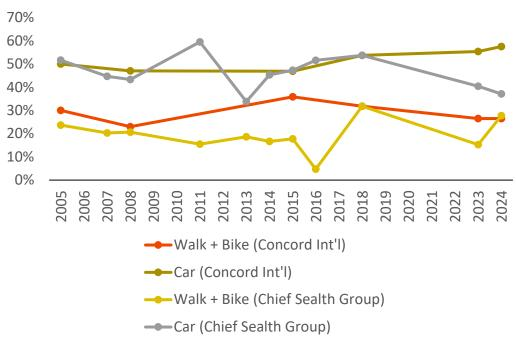


### **Concord Intl' Elementary School**

How are students getting to and from school?



### How has getting to and from school changed over time?



## Chief Sealth High School Area

- **Arbor Heights**
- Concord **Elementary School**
- Highland Park
- Roxhill
- Sanislo
- West Seattle
- Stem K-8 @ Boren

31%

Students getting to your school in an active way

#### Notes

Concord's bike rate is over double the district average!













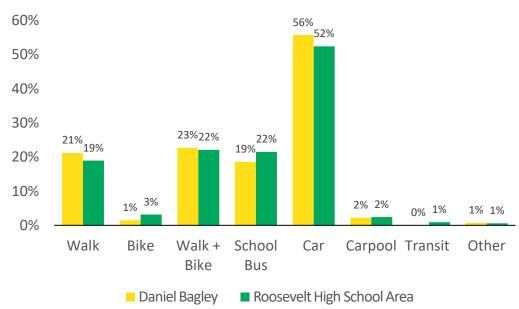




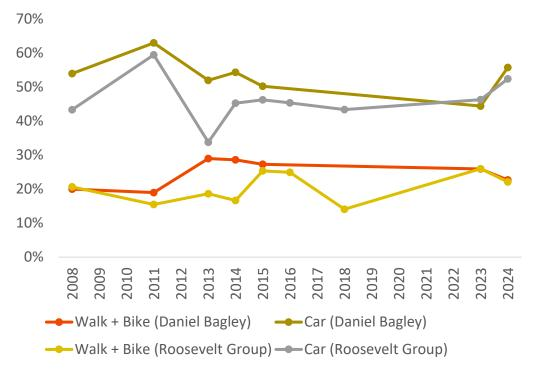


## **Daniel Bagley Elementary School**

How are students getting to and from school?



### How has getting to and from school changed over time?



## Roosevelt High School Area

- **Daniel Bagley**
- Bryant
- Cascadia
- Green Lake
- Laurelhurst
- Sand Point
- **Thornton Creek**
- View Ridge
- Decatur

28%

Students getting to your school in an active way

### **Notes**

Daniel Bagley's response rate was low so responses may not accurately depict the whole school.













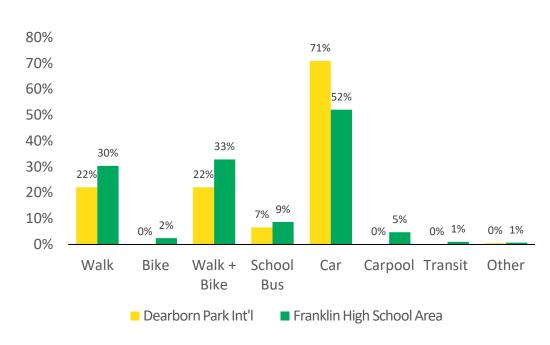






### **Dearborn Park Elementary School**

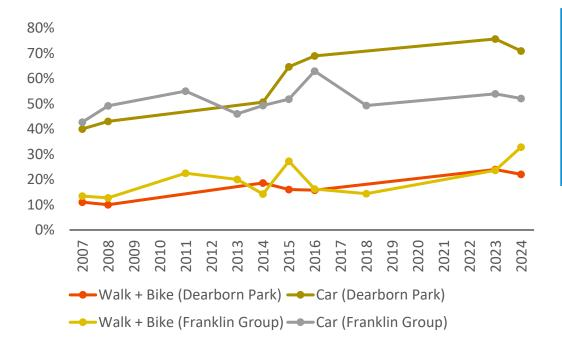
How are students getting to and from school?



## Franklin High School Area

- Beacon Hill International
- Dearborn Park
- Hawthorne
- Kimball
- Martin Luther King Jr.
- Maple
- John Muir
- Orca K-8

How has getting to and from school changed over time?



22%













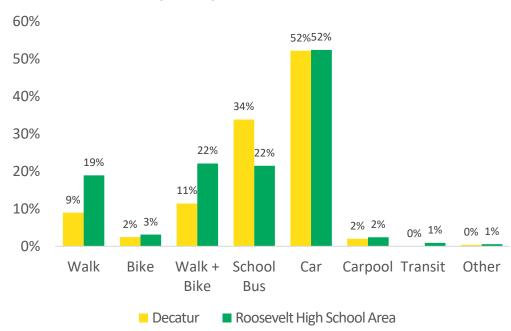




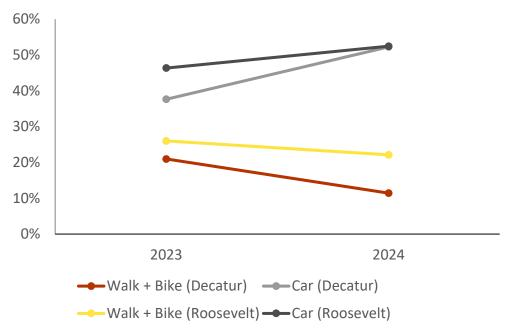


### **Decatur Elementary School**

How are students getting to and from school?



How has getting to and from school changed over time?



## Roosevelt High School Area

- **Daniel Bagley**
- Bryant
- Cascadia
- Decatur
- Green Lake
- Laurelhurst
- Sand Point
- **Thornton Creek**
- View Ridge

11%

Students getting to your school in an active way

### Notes

This is the second year your school has completed the tally.













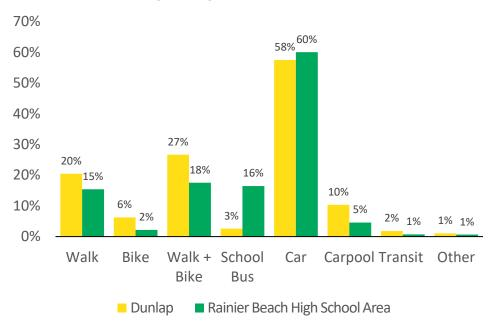




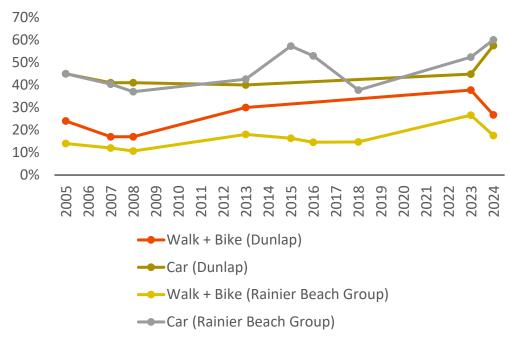


### **Dunlap Elementary School**

How are students getting to and from school?



How has getting to and from school changed over time?



## Rainier Beach High School Area

- Dunlap
- **Emerson**
- Graham Hill
- Rainier View
- **Rising Star**
- Wing Luke
- South Shore PK-8

28%













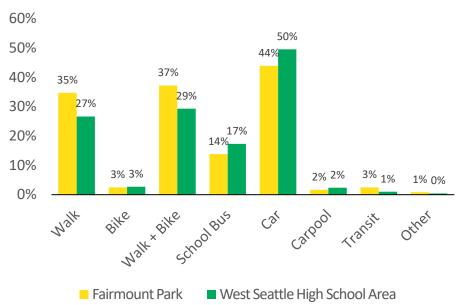






### Fairmount Park Elementary School

How are students getting to and from school?



### How has getting to and from school changed over time?



## West Seattle High School Area

- Alki
- Fairmount Park
- Gatewood
- Lafayette
- Sanislo
- Pathfinder K-8

38%

Students getting to your school in an active way

### **Notes**

Fairmount Park's response rate was 32% so responses may not accurately depict the whole school.













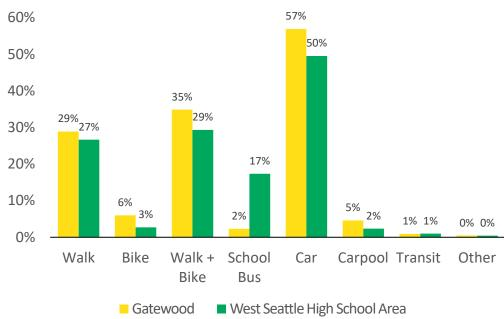


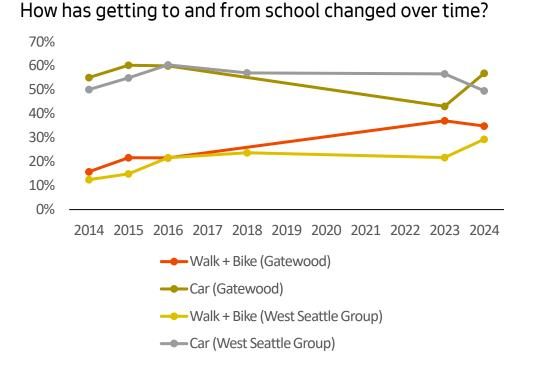




### **Gatewood Elementary School**

How are students getting to and from school?





## West Seattle High School Area

- Alki
- Fairmount Park
- Lafayette
- Pathfinder

35%

Students getting to your school in an active way

### Notes

Gatewood's response rate was 29% so responses may not accurately depict the whole school.













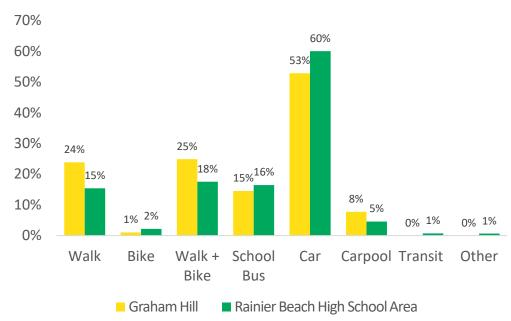




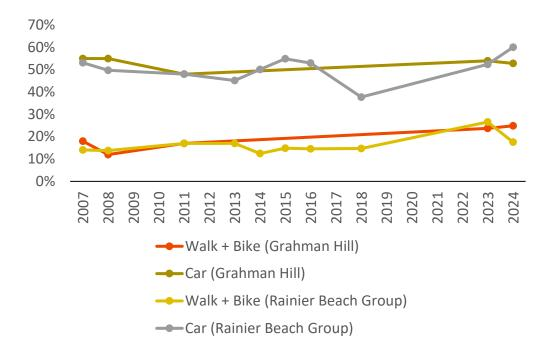


### **Graham Hill Elementary School**

How are students getting to and from school?



#### How has getting to and from school changed over time?



## Rainier Beach High School Area

- Dunlap
- **Emerson**
- Graham Hill
- Rainier View
- Rising Star
- Wing Luke
- South Shore Pk-8

25%













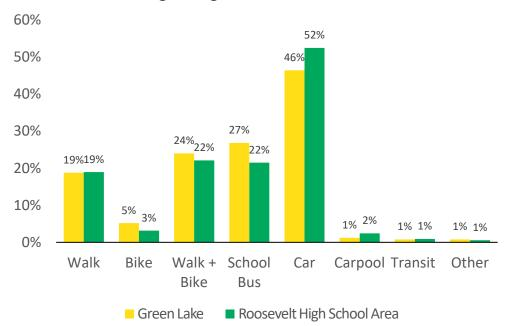




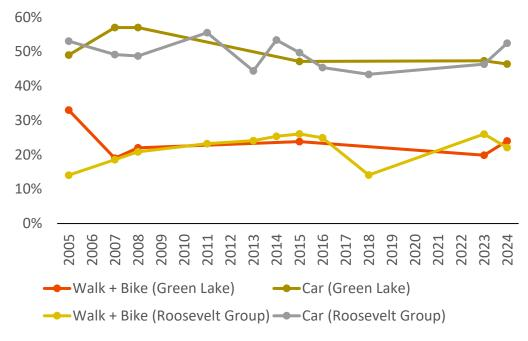


### **Green Lake Elementary School**

How are students getting to and from school?



How has getting to and from school changed over time?



## Roosevelt High School Area

- Bryant
- **Daniel Bagley**
- Cascadia
- Decatur
- Green Lake
- Laurelhurst
- Sand Point
- International
- **Thornton Creek**
- View Ridge

25%













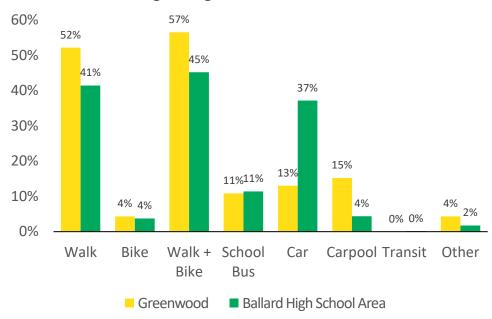




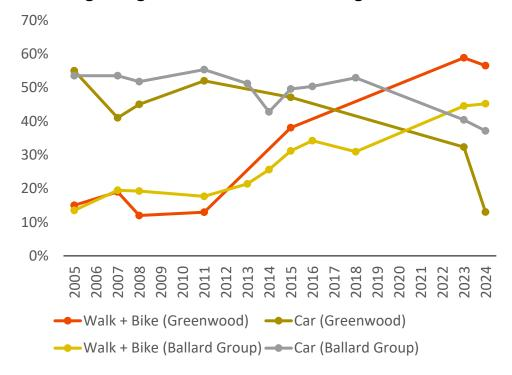


### **Greenwood Elementary School**

How are students getting to and from school?



#### How has getting to and from school changed over time?



## Ballard High School Area

- Adams
- Catharine Blaine
- Greenwood
- Lawton
- **Loyal Heights**
- Magnolia
- Salmon Bay
- West Woodland
- Whittier

61%

Students getting to your school in an active way

### Notes

Greenwood had a response rate of 7% so rates likely don't represent the whole school.













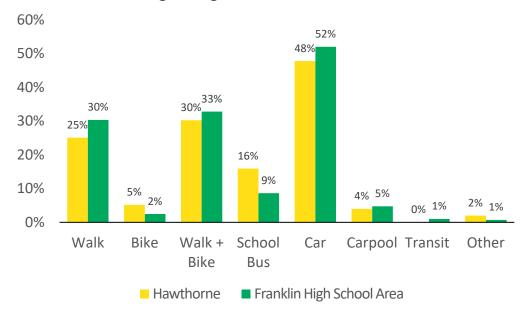




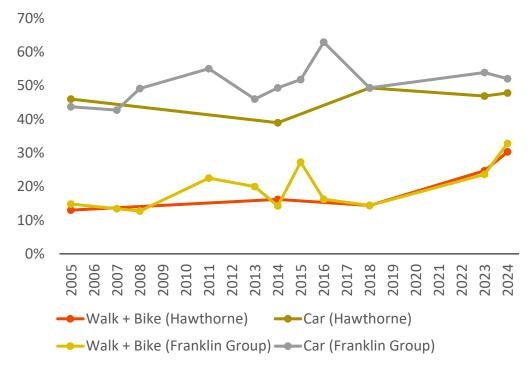


### **Hawthorne Elementary School**

How are students getting to and from school?



#### How has getting to and from school changed?



## Franklin High School Area

- Beacon Hill International
- Dearborn Park International
- Hawthorne
- Kimball
- Martin Luther King Jr.
- Maple
- John Muir
- Orca K-8

32%

Students getting to your school in an active way

### Notes

biking is increasing at Hawthorne!

Walking and













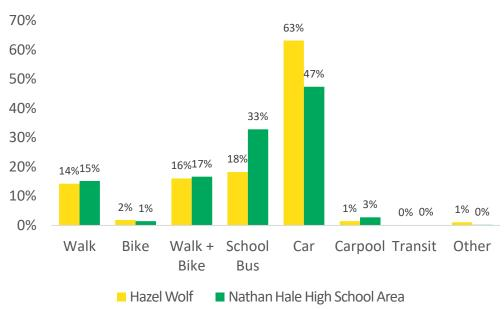




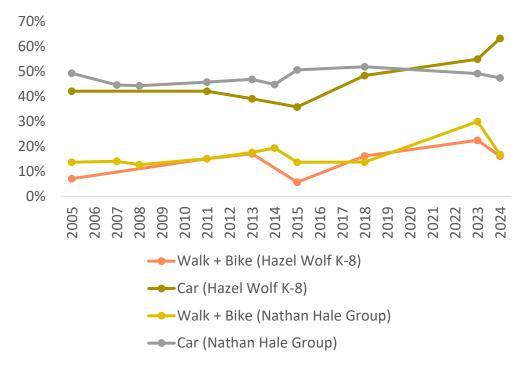


### **Hazel Wolf K-8**

#### How are students getting to and from school?



### How has getting to and from school changed over time?



## Nathan Hale High School Area

- Cedar Park
- Olympic Hills
- Olympic View
- John Rogers
- Sacajawea
- Wedgwood
- Hazel Wolf K-8

23%













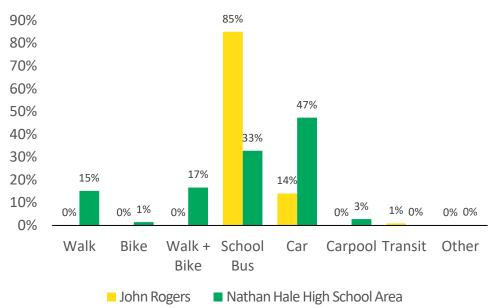




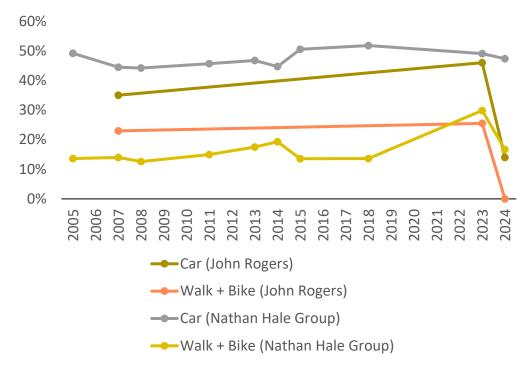


## **John Rogers Elementary School**

How are students getting to and from school?



#### How has getting to and from school changed over time?



## Nathan Hale High School Area

- Olympic Hills
- Olympic View
- John Rogers
- Sacajawea
- Wedgwood
- Hazel Wolf K-8
- Summit K-12
- Cedar Park

0%

Students getting to your school in an active way

### Notes

This tally was collected when John Rogers was at an interim site.













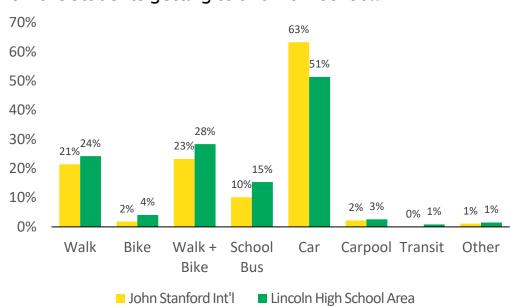






### John Stanford International

#### How are students getting to and from school?

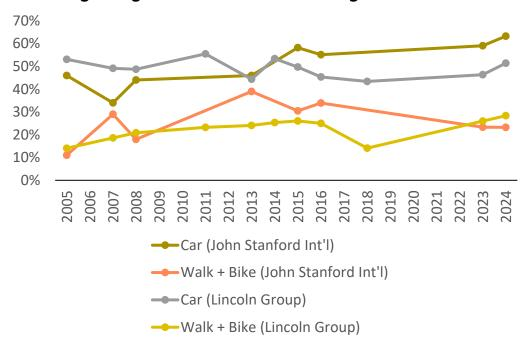


# School Area

Lincoln High

- Queen Anne
- John Stanford International
- McDonald International
- Hay
- B.F. Day

#### How has getting to and from school changed over time?



24%













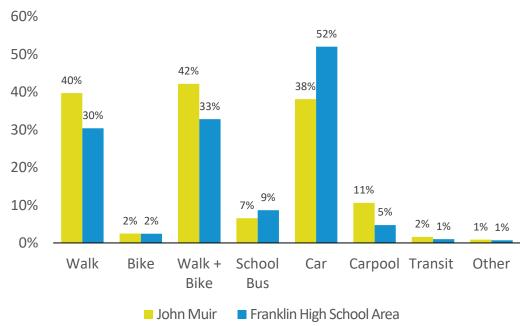


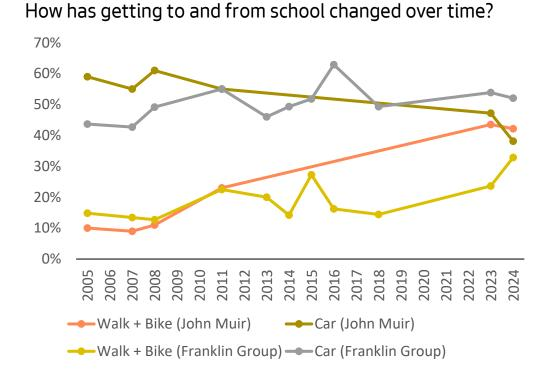




### **John Muir Elementary School**

How are students getting to and from school?





## Franklin High School Area

- Beacon Hill International
- Dearborn Park International
- Hawthorne
- Kimball
- Martin Luther King Jr.
- Maple
- Orca K-8

43%













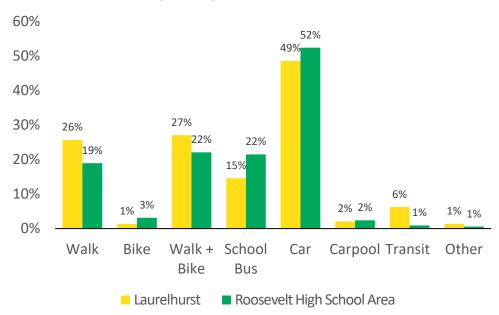




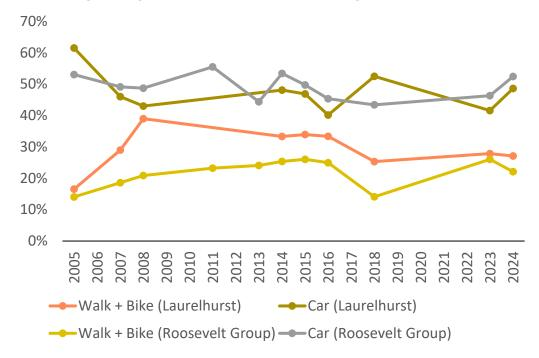


### **Laurelhurst Elementary School**

How are students getting to and from school?



#### How has getting to and from school changed over time?



## Roosevelt High School Area

- **Daniel Bagley**
- **Bryant**
- Cascadia
- Green Lake
- Laurelhurst
- Sand Point
- **Thornton Creek**
- View Ridge
- Decatur

28%













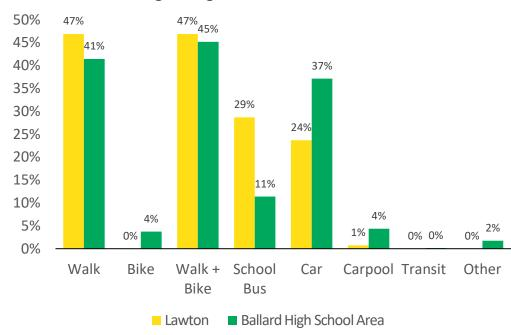




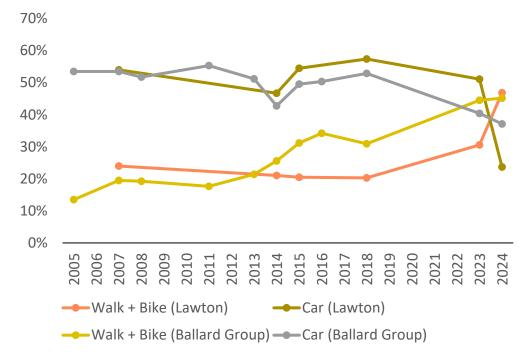


### **Lawton Elementary School**

How are students getting to and from school?



### How has getting to and from school changed over time?



## Ballard High School Area

- Adams
- Catherine Blaine
- Greenwood
- Lawton
- Loyal Heights
- Magnolia
- Salmon Bay
- West Woodland
- Whittier

47%













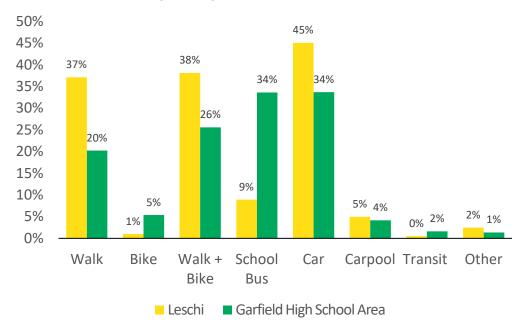




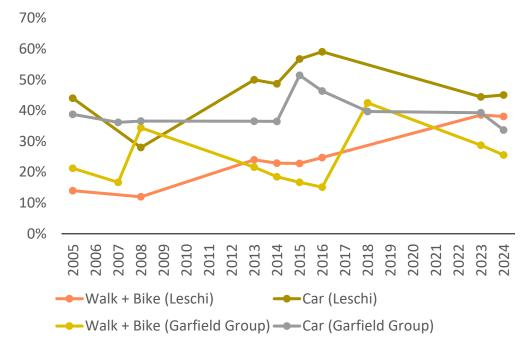


### **Leschi Elementary School**

How are students getting to and from school?



### How has getting to and from school changed over time?



## Garfield High School Area

- **Bailey Gatzert**
- Leschi
- Lowell
- Thurgood Marshall
- McGilvra
- Montlake
- Stevens
- Madrona
- **TOPS**

40%













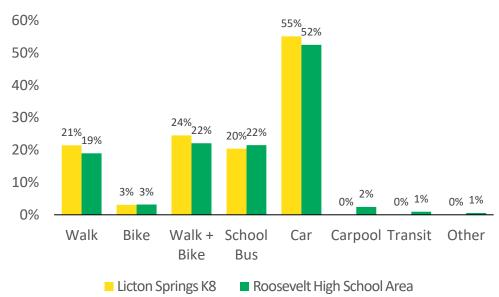




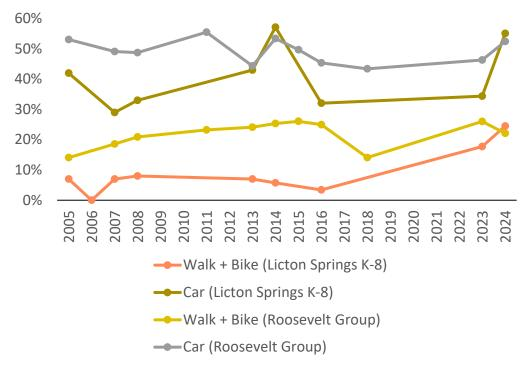


### **Licton Springs K-8**

How are students getting to and from school?



### How has getting to and from school changed over time?



## Ingraham High School Area

- Broadview Thompson
- North Beach
- Northgate
- Viewlands
- Licton Springs K-8

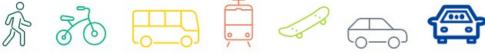
24%













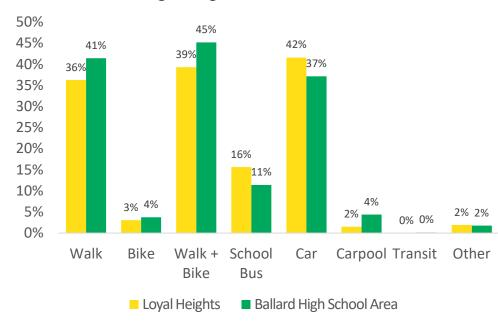




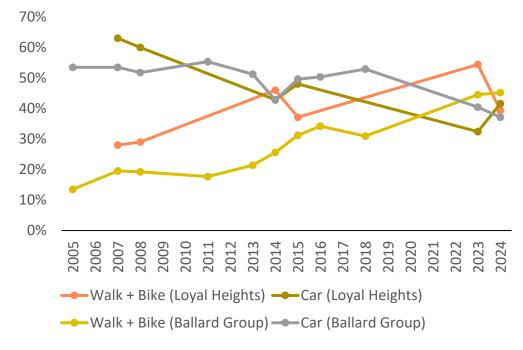


### **Loyal Heights Elementary School**

#### How are students getting to and from school?



### How has getting to and from school changed over time?



## Ballard High School Area

- Adams
- Catharine Blaine
- Greenwood
- Lawton
- **Loyal Heights**
- Magnolia
- Salmon Bay
- West Woodland
- Whittier

41%













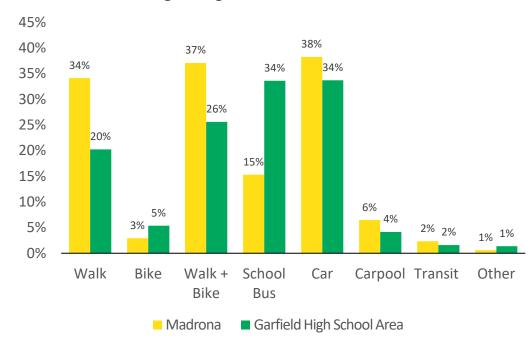




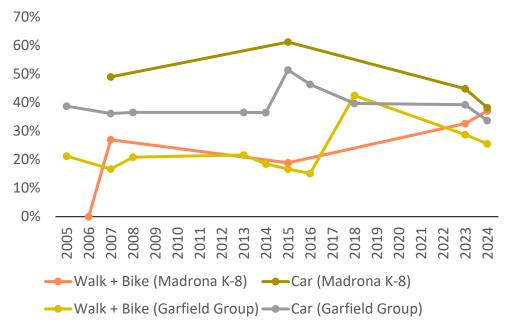


### **Madrona Elementary School**

How are students getting to and from school?



### How has getting to and from school changed over time?



## Garfield High School Area

- **Bailey Gatzert**
- Leschi
- Lowell
- Thurgood Marshall
- McGilvra
- Montlake
- Stevens
- Madrona
- **TOPS**

38%

Students getting to your school in an active way

#### Notes

Walking and biking is increasing at Madrona!













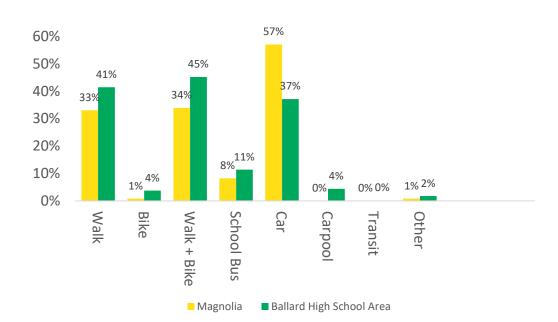




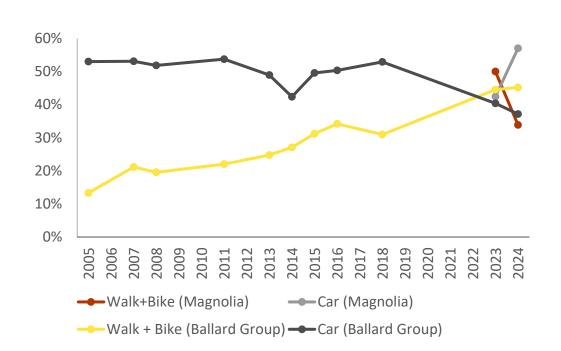


### **Magnolia Elementary School**

How are students getting to and from school?



#### How has getting to and from school changed over time?



## Ballard High School Area

- Adams
- Catharine Blaine
- Greenwood
- Lawton
- **Loyal Heights**
- Magnolia
- Salmon Bay
- West Woodland
- Whittier

35%

Students getting to your school in an active way

### Notes

Magnolia's response rate was 39% so responses may not accurately depict the whole school.













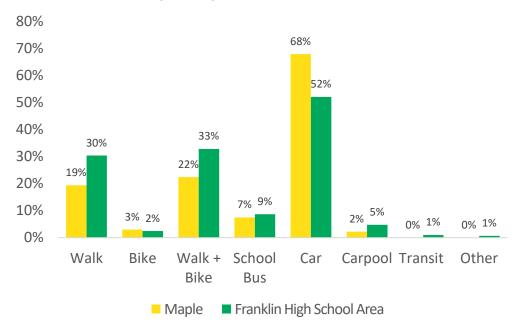




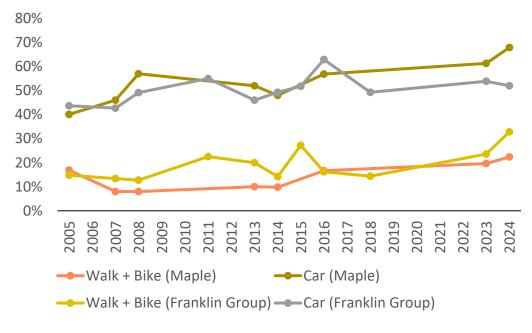


### Maple Elementary School

How are students getting to and from school?



### How has getting to and from school changed over time?



## Franklin High School Area

- Beacon Hill International
- Dearborn Park International
- Hawthorne
- Kimball
- Martin Luther King Jr.
- John Muir
- Orca K-8

22%

Students getting to your school in an active way

### Notes

Walking and biking are increasing at your school!













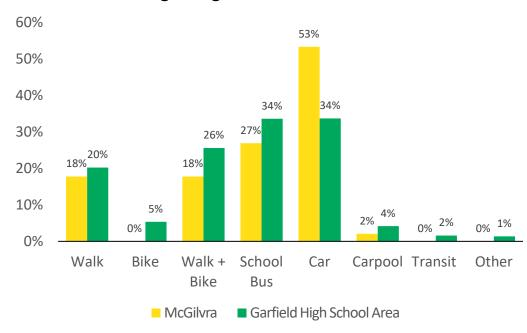






### McGilvra Elementary School

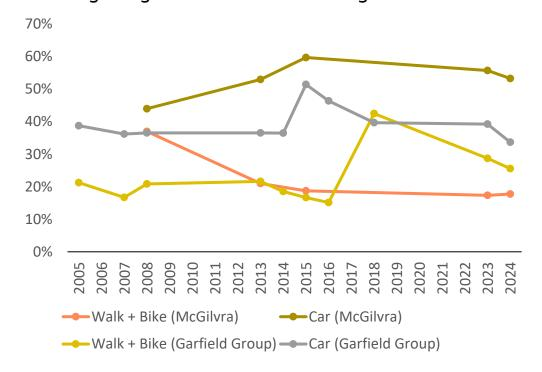
How are students getting to and from school?



## Garfield High School Area

- **Bailey Gatzert**
- Leschi
- Lowell
- Thurgood Marshall
- Montlake
- Stevens
- Madrona
- **TOPS**

### How has getting to and from school changed over time?



17%













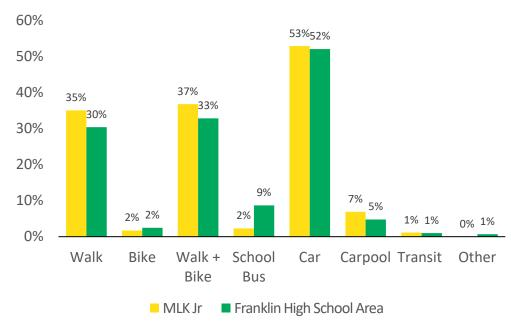




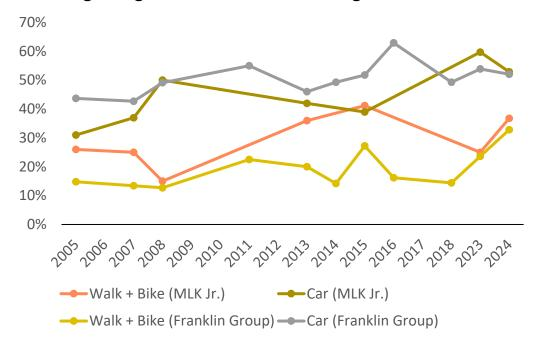


## Martin Luther King Jr. Elementary

How are students getting to and from school?



#### How has getting to and from school changed over time?



## Franklin High School Area

- Beacon Hill International
- Dearborn Park International
- Hawthorne
- Kimball
- Martin Luther King
- Maple
- John Muir
- Orca K-8

37%

Students getting to your school in an active way

#### **Notes**

Walking and biking is increasing across the district!

MLK Jr.'s response rate was 35% so responses may not accurately depict the whole school.













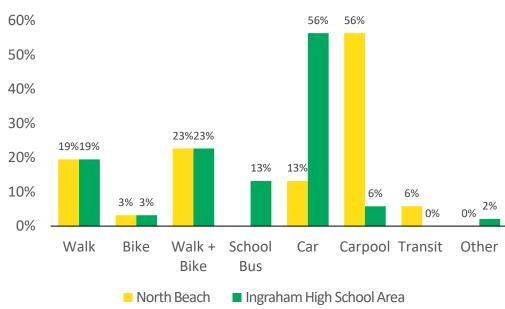






### **North Beach Elementary School**

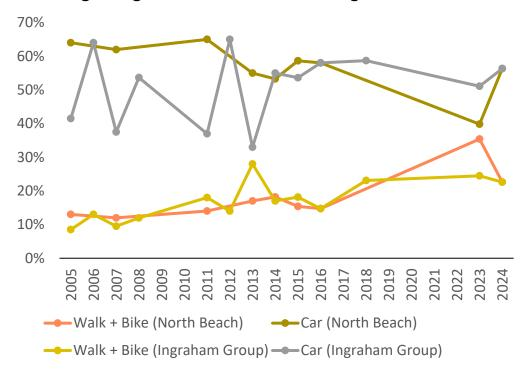
How are students getting to and from school?



## Ingraham High School Area

- Broadview Thompson
- North Beach
- Northgate
- Viewlands
- Licton Springs K-8

How has getting to and from school changed over time?



23%













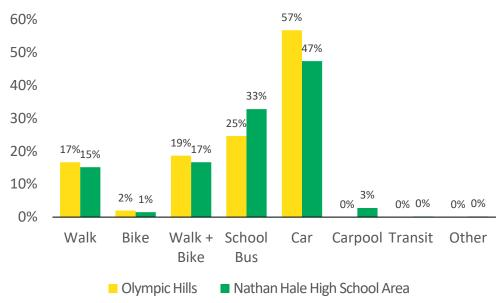






### **Olympic Hills Elementary School**

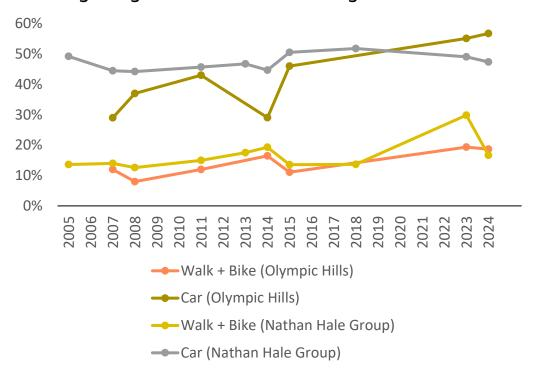
How are students getting to and from school?



## Nathan Hale High School Area

- Cedar Park
- Olympic Hills
- Olympic View
- John Rogers
- Sacajawea
- Wedgwood
- Hazel Wolf K-8

#### How has getting to and from school changed over time?



19%

Students getting to your school in an active way

### **Notes**

Olympic Hills' response rate was 29% so responses may not accurately depict the whole school.













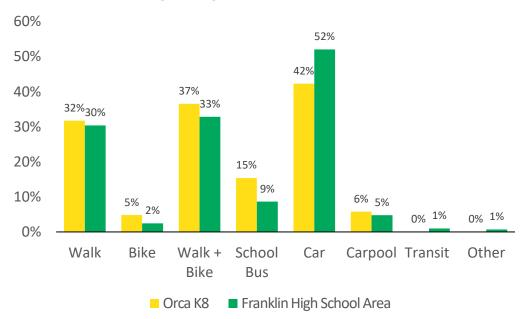




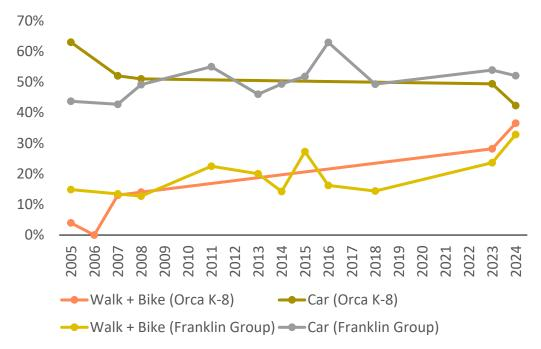


### Orca K-8

#### How are students getting to and from school?



#### How has getting to and from school changed over time?



## Franklin High School Area

- Beacon Hill International
- Dearborn Park International
- Hawthorne
- Kimball
- Martin Luther King Jr.
- Maple
- John Muir
- Orca K-8

37%

Students getting to your school in an active way

### **Notes**

Walking and biking is increasing at Orca!













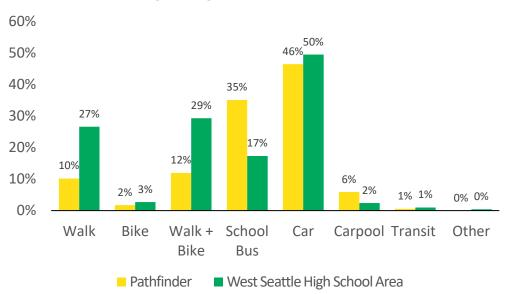






### **Pathfinder K-8**

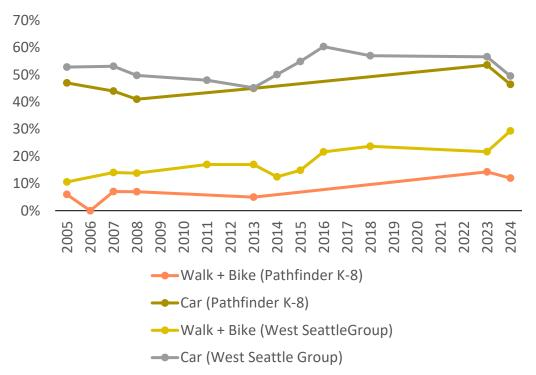
#### How are students getting to and from school?



## West Seattle High School Area

- Alki
- Fairmount Park
- Gatewood
- Lafayette
- Schmitz Park
- Pathfinder K-8

#### How has getting to and from school changed over time?



12%





#### 2024 K-5 School Travel Tally









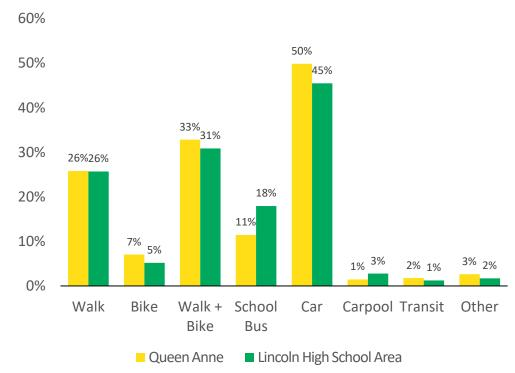




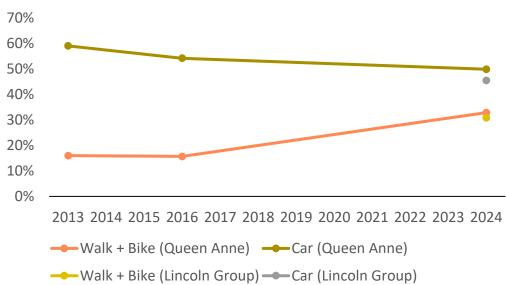


### **Queen Anne Elementary School**

How are students getting to and from school?



#### How has getting to and from school changed over time?



## Lincoln High School Area

- **Queen Anne**
- John Stanford International
- McDonald International
- Hav
- B.F. Day

36%

Students getting to your school in an active way

#### Notes

Walking and biking to school is increasing at Queen Anne.

This is the first Travel Tally Queen Anne has participated in since 2016.













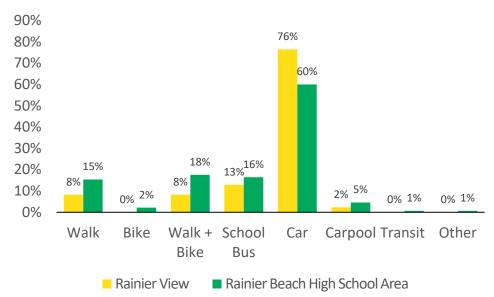






### **Rainier View Elementary School**

How are students getting to and from school?



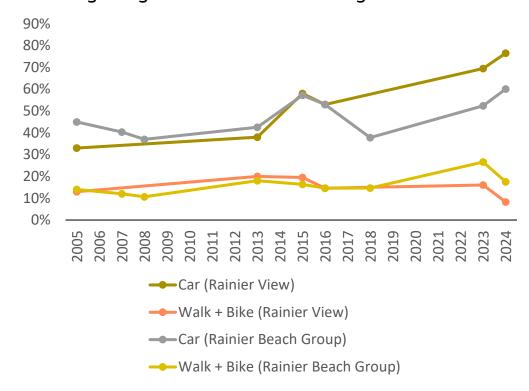
# Beach High School Area

Dunlap

Rainier

- Emerson
- **Graham Hill**
- Rainier View
- Rising Star
- Wing Luke
- South Shore PK-8

#### How has getting to and from school changed over time?



8%













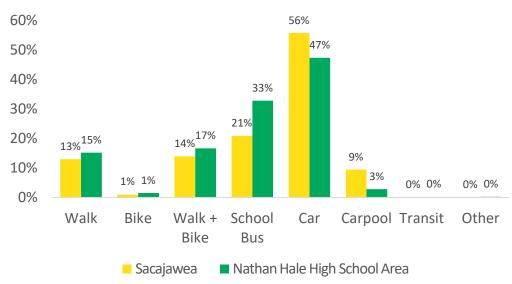




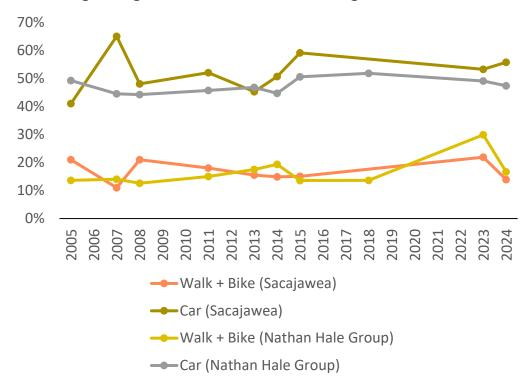


### Sacajawea Elementary School

How are students getting to and from school?



#### How has getting to and from school changed over time?



## Nathan Hale High School Area

- Olympic Hills
- Olympic View
- John Rogers
- Sacajawea
- Wedgwood
- Hazel Wolf K-8
- Summit K-12
- Cedar Park

14%













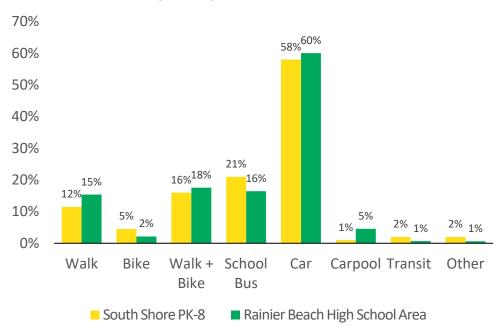




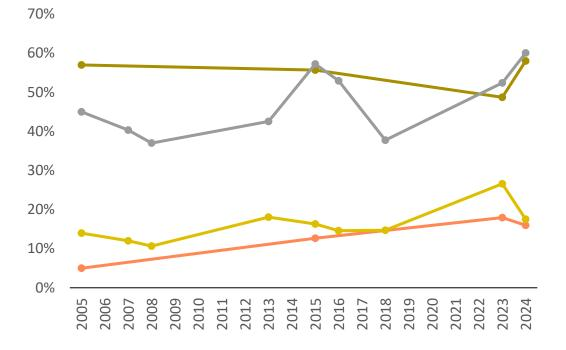


### South Shore PK-8

How are students getting to and from school?



How has getting to and from school changed over time?



## Rainier Beach High School Area

- Dunlap
- Emerson
- Graham Hill
- Rainier View
- Rising Star
- Wing Luke
- South Shore PK-8

18%

Students getting to your school in an active way

### **Notes**

South Shore's response rate was 29% so responses may not accurately depict the whole school.













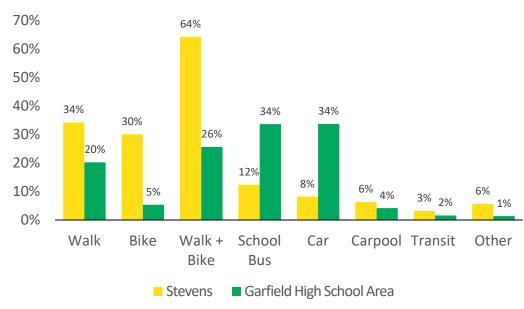






### **Stevens Elementary School**

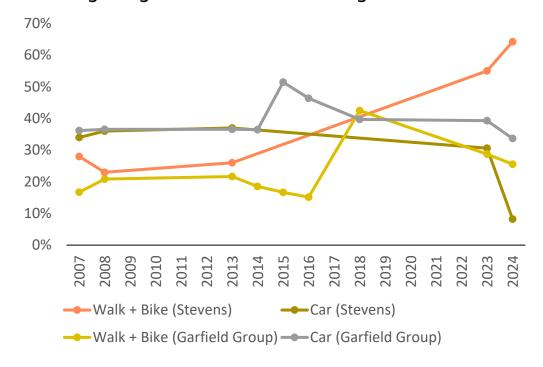
How are students getting to and from school?



## Garfield High School Area

- **Bailey Gatzert**
- Leschi
- Lowell
- Thurgood Marshall
- McGilvra
- Montlake
- Stevens
- Madrona
- TOPS K-8

#### How has getting to and from school changed over time?



70%

Students getting to your school in an active way

#### **Notes**

Biking rates at Stevens are 5 times the average across other schools in the area!













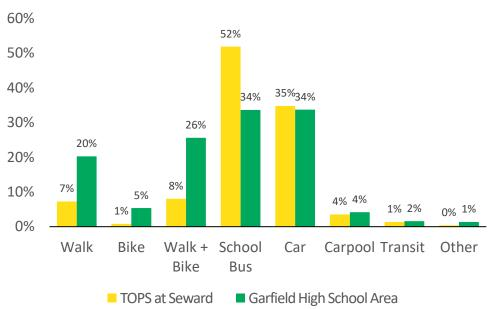


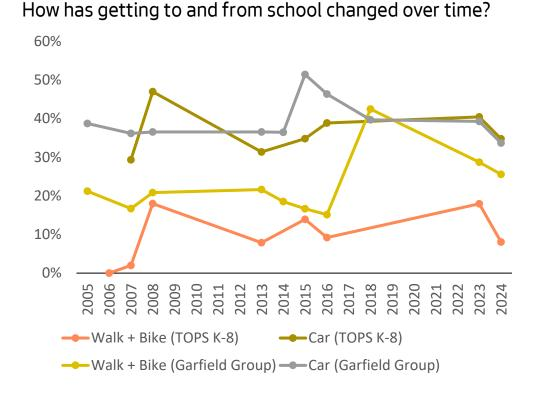




### Tops K-8

#### How are students getting to and from school?





## Garfield High School Area

- **Bailey Gatzert**
- Leschi
- Lowell
- Thurgood Marshall
- McGilvra
- Montlake
- Stevens
- Madrona
- TOPS K-8

8%

Students getting to your school in an active way

### Notes

Tops has a high rate of school busing.













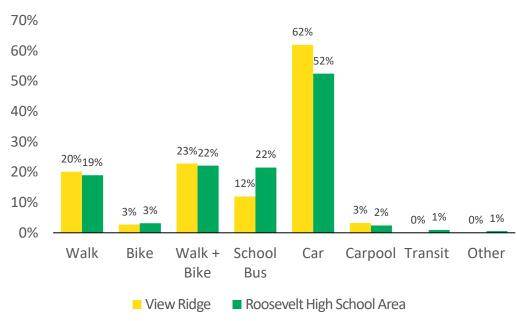






### View Ridge Elementary School

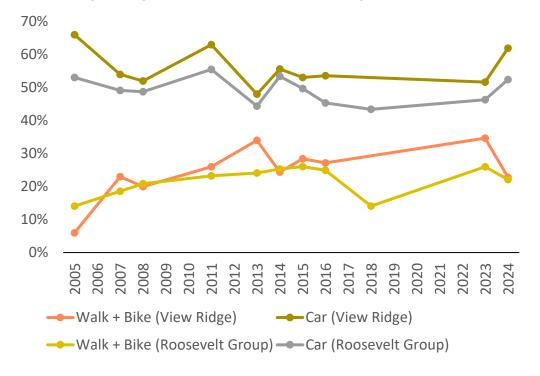
How are students getting to and from school?



## Roosevelt High School Area

- **Bryant**
- **Daniel Bagley**
- Cascadia
- Decatur
- Green Lake
- Laurelhurst
- Sand Point
- **Thornton Creek**
- View Ridge

#### How has getting to and from school changed over time?















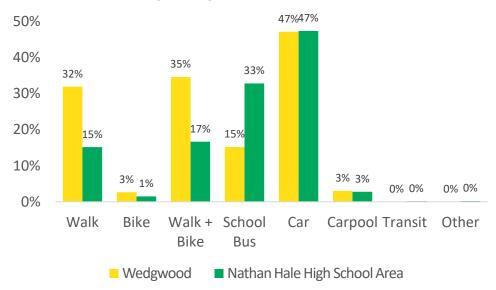




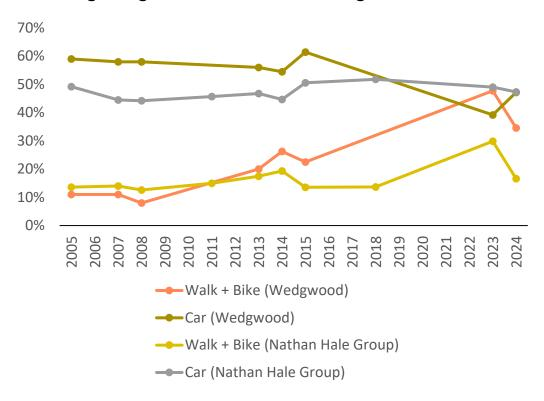


### **Wedgwood Elementary School**

How are students getting to and from school?



#### How has getting to and from school changed over time?



## Nathan Hale High School Area

- Olympic Hills
- Olympic View
- John Rogers
- Sacajawea
- Hazel Wolf K-8
- Summit K-12
- Cedar Park

35%

Students getting to your school in an active way

### **Notes**

Wedgwood's response rate was 37% so responses may not accurately depict the whole school.













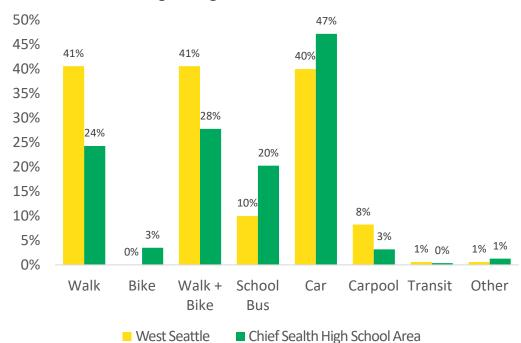




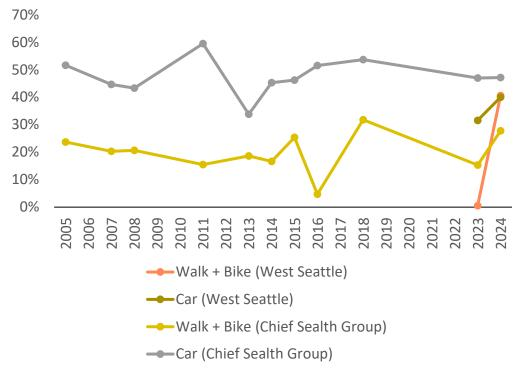


### **West Seattle Elementary School**

How are students getting to and from school?



### How has getting to and from school changed over time?



## Chief Sealth High School

#### Area

- **Arbor Heights**
- Concord International
- Highland Park
- Roxhill
- Sanislo
- West Seattle
- STEM K-8 @ Boren

42%

Students getting to your school in an active way

### Notes

West Seattle response rate was 25% so responses may not accurately depict the whole school.













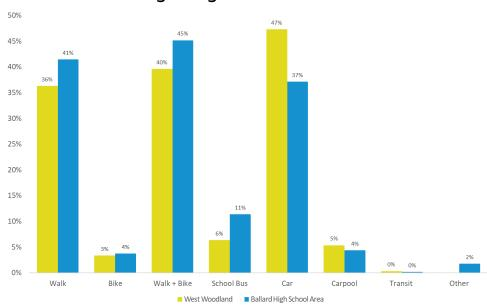






### **West Woodland Elementary School**

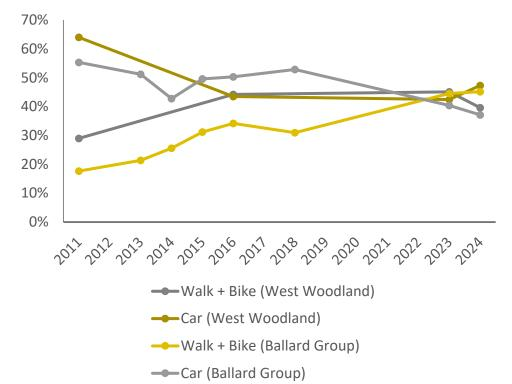
How are students getting to and from school?



## Ballard High School Area

- Adams
- Catherine Blaine K-
- Greenwood
- Lawton
- Loyal Heights
- Magnolia
- Salmon Bay K-8
- West Woodland
- Whittier

How has getting to and from school changed over time?



40%













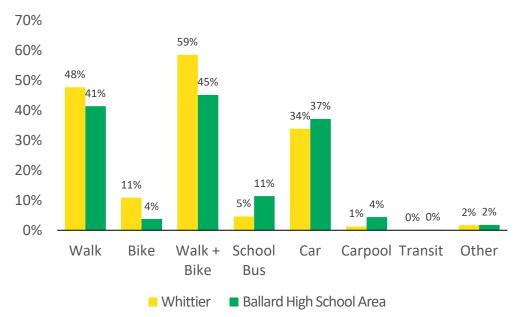




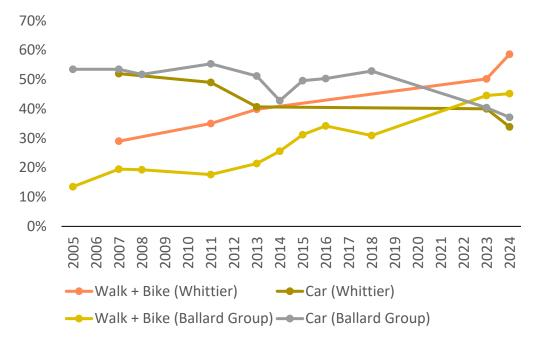


### Whittier Elementary School

How are students getting to and from school?



### How has getting to and from school changed over time?



## Ballard High School Area

- Adams
- Catherine Blaine K-
- Greenwood
- Lawton
- Loyal Heights
- Magnolia
- Salmon Bay K-8
- West Woodland
- Whittier

61%

Students getting to your school in an active way

### Notes

Walking and biking is increasing at Whittier!

Whittier's response rate was 35% so responses may not accurately depict the whole school.













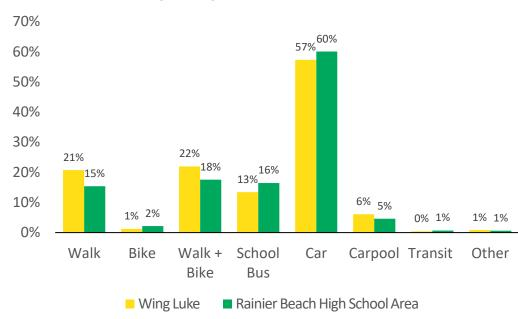




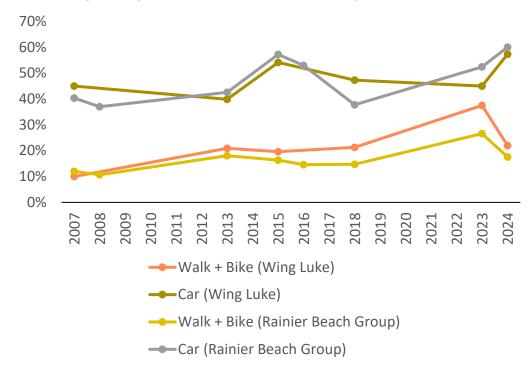


### Wing Luke Elementary School

How are students getting to and from school?



#### How has getting to and from school changed over time?



## Rainier Beach High School Area

- Dunlap
- **Emerson**
- **Graham Hill**
- Rainier View
- Rising Star
- Wing Luke
- South Shore PK-8

23%

Students getting to your school in an active way

#### Notes

Wing Luke's response rate was low so responses may not accurately depict the whole school.



