







Agenda-Beacon Hill Bike Project

- Purpose
- Background
- Funding
- Early design details
- Schedule
- Questions





Project purpose

Create a bicycle facility connecting people to businesses and community destinations in Beacon Hill. The facility will:

- Be all ages and abilities: flat, direct and intuitive
- Fill crucial gaps by connecting to protected bike lanes on 12th Ave S, S Columbian Way, S Myrtle St, and the I-90 and Chief Sealth Trails
- Serve SE Seattle communities



Project background

2019 outreach, lead by DON, resulted in a bike plan to build crucial connections, address geographic inequities, and to prioritize bike connections serving communities in SE Seattle

Project commitments

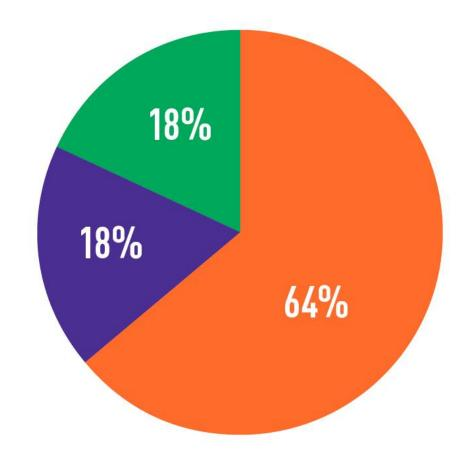
- 2019 Implementation Plan: Committed to begin planning, no funding committed
- 2021/22 Budget: Identified funding to finish design and construct
- 2021-24 Implementation Plan: Committed to constructing project
- 2022 planning: Identified route and preliminary design
- Levy to Move Seattle deliverable





Public engagement

- Launched outreach in 2020 and engaged with over 800 community members and 30+ communitybased organizations
- Result: 15th Ave S selected because 64% of people engaged preferred the route, traffic calming on this street was requested, and minimal impact to transit



Project funding

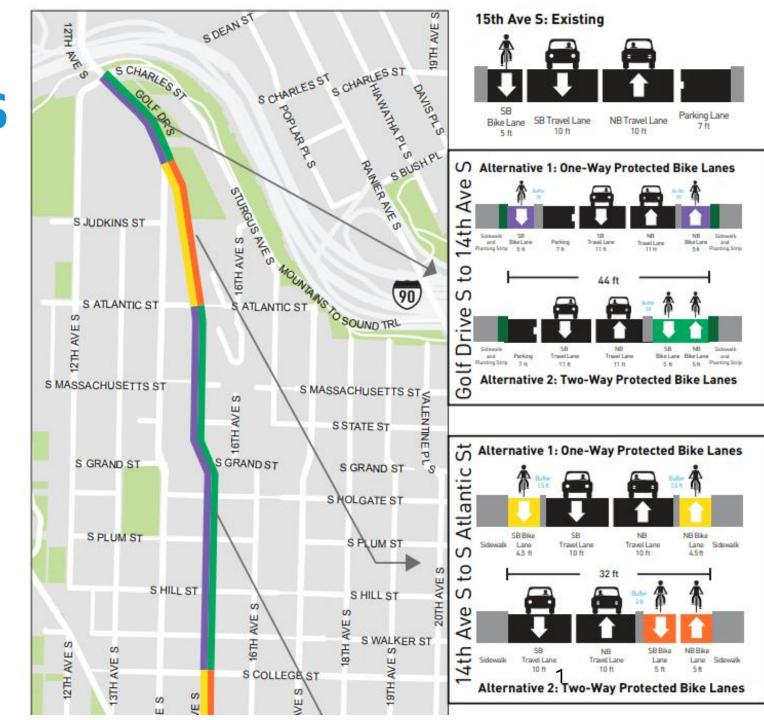
- Existing budget \$10 Million
 - Levy to Move Seattle
 - Gas tax
 - Street vacation
- PSRC Grant: \$1.1 Million (2025)



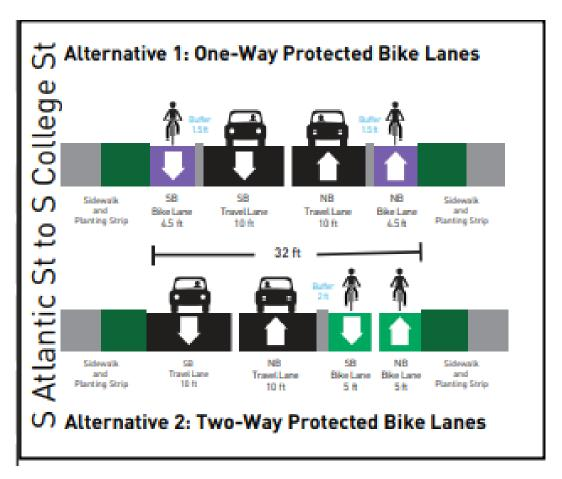


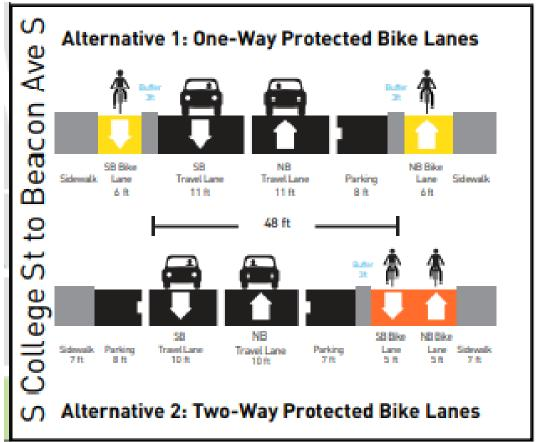
Early Design Cross sections - 15th Ave S





Early Design Cross sections - 15th Ave S





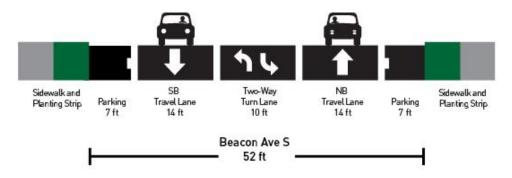
Early Design Cross Sections - Beacon Ave S



Existing Cross Sections - Beacon Ave S

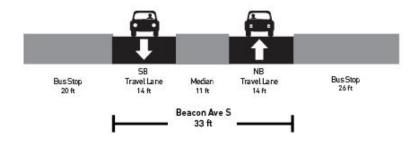
Beacon Ave S: Existing

15th Ave S to S Spokane St (typical roadway section)

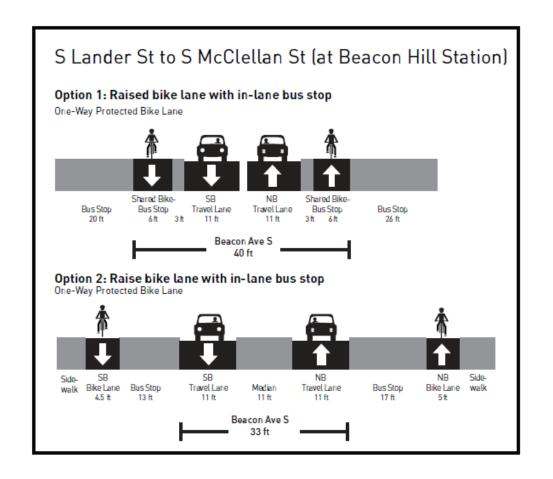


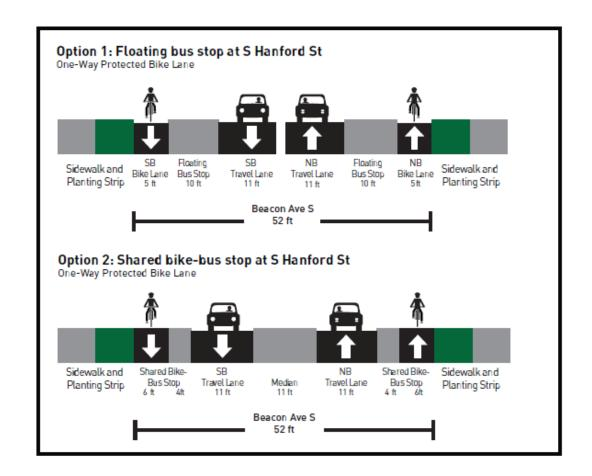
Beacon Ave S: Existing

S Lander St to S McClellan St



Early Design Cross Sections - Beacon Ave S





Early Design Cross Sections - Beacon Ave S

One-Way Protected Bike Lanes S Hinds St to S Spokane St Sidewalkand SB Right SB Left NB NB Sidewalkand Turn Lane Bike Lane Travel Lane Travel Lane Bike Lane Planting Strip Turn Lane Planting Strip 10 ft 10 ft 5 ft 11 ft 11 ft Beacon Ave S

52 ft

Project schedule

- Identify route and preliminary design 2022
- Engage community in early design—**Now**!
 - In person: Hilltop Red Apple (Wednesday, December 14, 4 6 PM)
 - Online survey, open until January 6, 2023
- Final design late 2023
- Construction 2024





Questions?

Stay in touch:



Hallie.OBrien@seattle.gov BeaconHillBike@seattle.gov



206.379-4387



www.seattle.gov/transportation/beaconhillbike.htm













