# Permanent Healthy Streets Designing for safety and community

Seattle Pedestrian and Bicycle Advisory Board Joint Meeting Summer Jawson & Sara Colling **1/5/2022** 



# Our Vision, Mission, and Core Values

Seattle is a thriving equitable community powered by dependable transportation. We're on a mission to deliver a transportation system that provides safe and affordable access to places and opportunities.

We value equity, safety, mobility, sustainability, livability, and excellence.



# **Permanent Healthy Streets**

- 2021 Stay Healthy Street Update
  - Permanent Healthy Street Process
  - Pilot Locations
  - Outreach
- Permanent Design
  - Principals
  - Standard Template
  - Neighborhood Greenway Coordination
- Next Steps
  - Funding
  - Project Status
  - Alki Point Update
- Questions





## **2021 Stay Healthy Streets Update**

- •Permanent Healthy Street Process
- •Outreach
- •Pilot Locations



## STAY HEALTHY STREETS

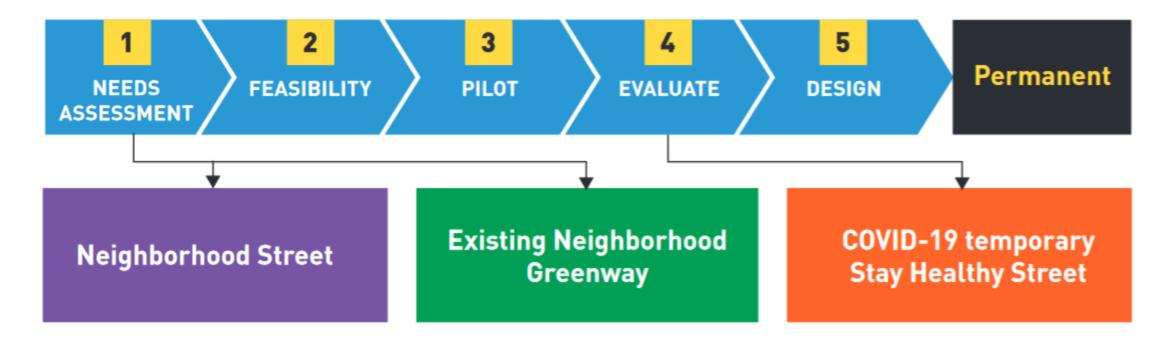
### **Process for Identifying Permanent Stay Healthy Streets**



If a Stay Healthy Street request does not progress to the next step recommended alternative programs include: Stay Healthy Blocks, block party and play street permits, home zones, neighborhood traffic calming, street murals, and Your Voice Your Choice participatory budgeting



### Begin by identifying which step your proposed Stay Healthy Street is at in this process.





### **Can this street become a Stay Healthy Street?**

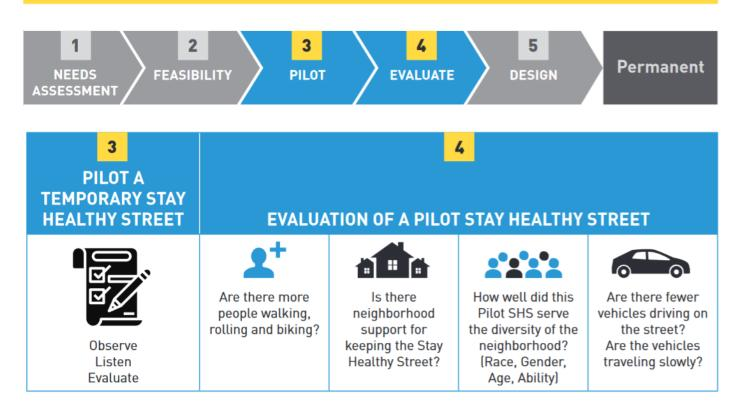


1 NEEDS ASSESSMENT			2 DETERMINE FEASIBILITY	
Access to Open Space	High Equity Need	High COVID-19 Infection Rate	Non-arterial Street*	Available mileage in Temp SHS Capacity
Request from historically underserved community	Geographic Distribution across city sectors	Access to Essential Services	No new signalized arterial crossings needed*	Existing land use access needs

\*Existing neighborhood greenways have already met non-arterial and crossing guideline feasibility criteria.



#### Is this street a good candidate for permanent implementation?

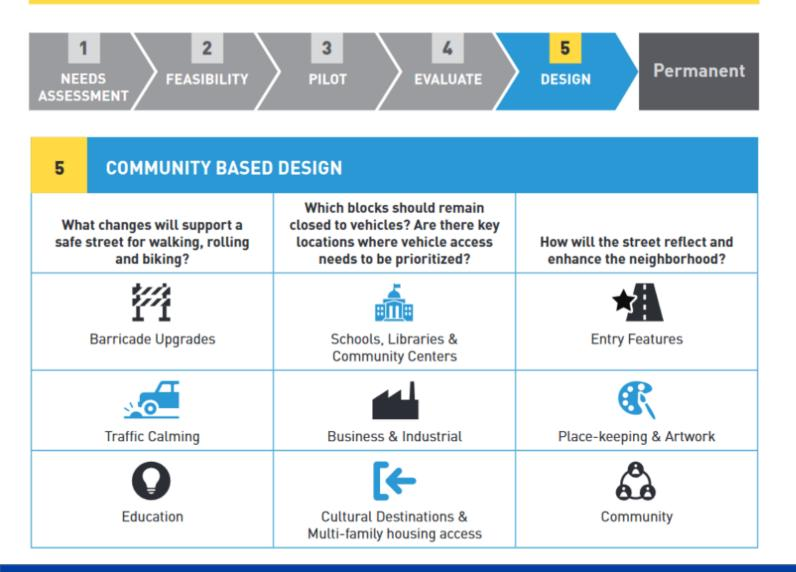


We've heard 2 primary themes in request for permanent healthy streets:

- Fully closed routes for walking, rolling and biking for all ages and abilities
- Fully closed blocks for easier community recreation, events, and extension of the public space in high density neighborhoods



#### What would a permanent Stay Healthy Street look like in this location?



How the community intends to use the permanent Healthy Street will influence the final design.



## 2021 communitybased pilots



## Little Brook Pilot

- Closed the block outside Little Brook Park
- Won a NACTO grant to partner with Lake City Collective
- Lake City Collective pulled together neighbors to put in a basketball hoop, build vegetable planter boxes, and hold events





# **Little Brook mural**



12



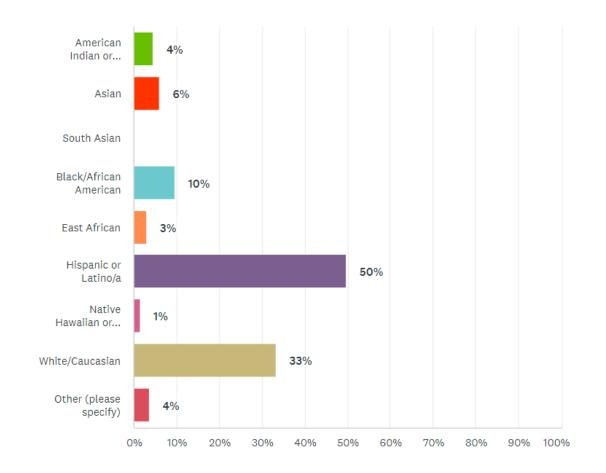
### Little Brook Neighbor Feedback

- Online and paper survey in 6 languages
  - Handed out at 8 events
- Email inbox and phone number
- Project webpage
- On-site signage with QR code for survey
- Directly speaking with us/Lake City Collective



#### How do you identify? (Check all that apply)

Answered: 135 Skipped: 6

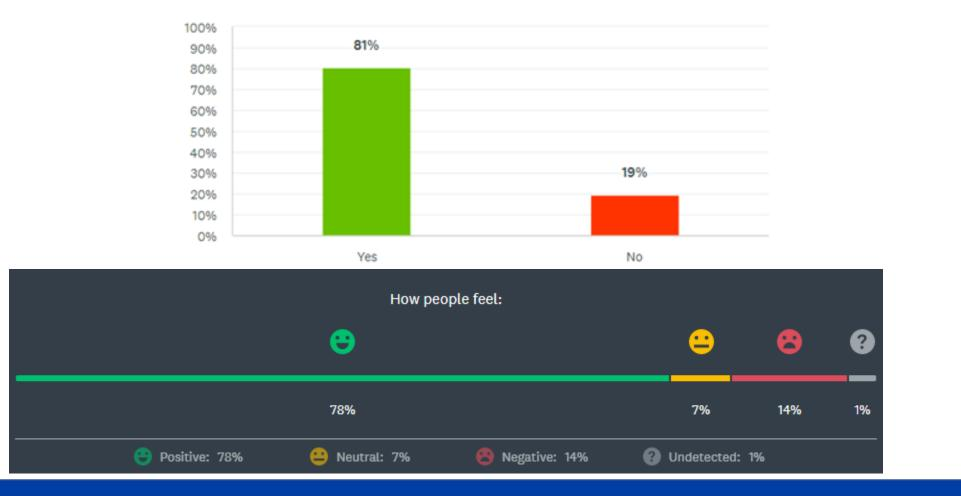




### Neighbor Survey Responses – Total

### Should we make this permanent?

Answered: 139 Skipped: 2

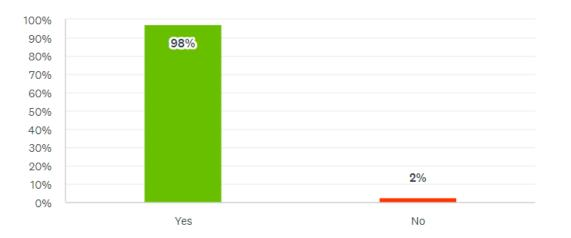


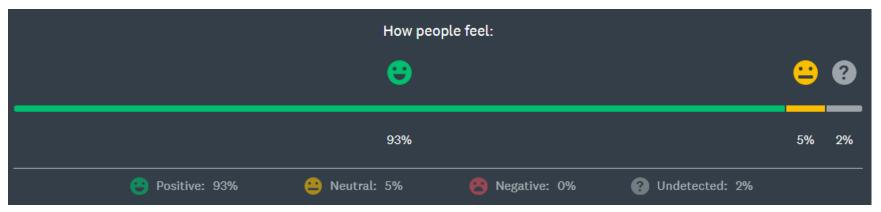


### Neighbor Survey Responses – In language

#### Should we make this permanent?

Answered: 42 Skipped: 0









## **Permanent Healthy Street Design**





7

VISION ZERØ

Vision Zero To end traffic deaths and serious injuries on city streets **Climate Change** 90% of personal trips are zero emission

### Public Space

- Community
- Health

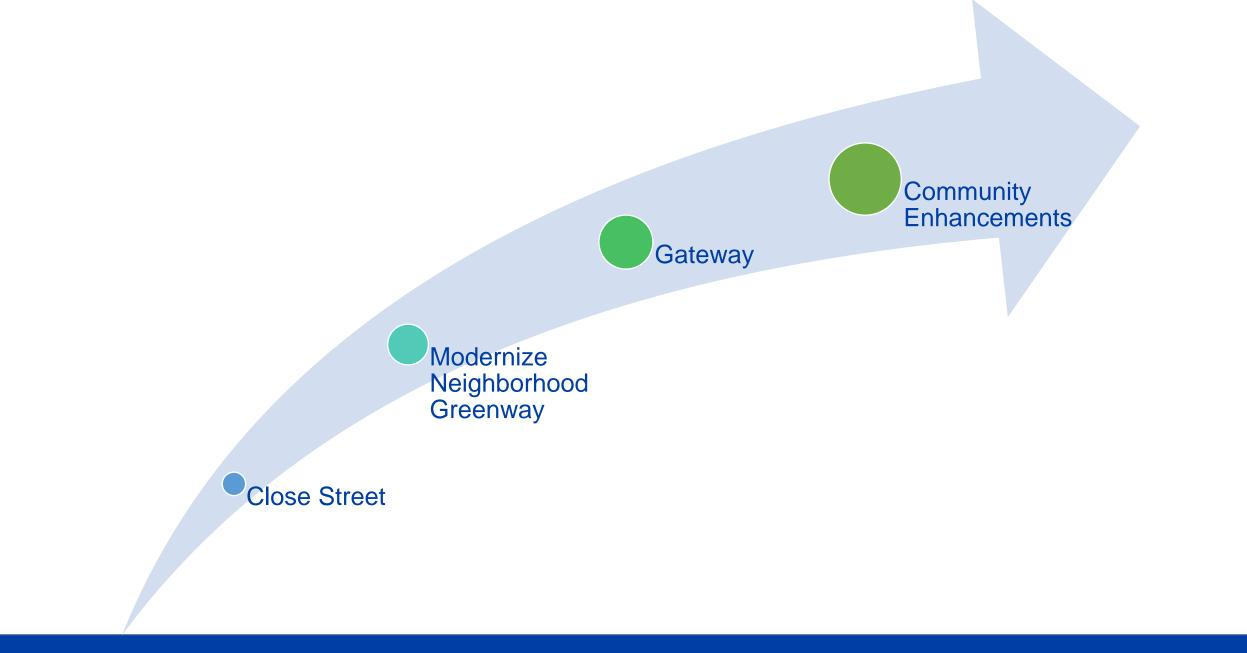
Shift priority to people walking and biking (RCW 46.61.250)

#### Change vehicle use

• Discourage pass through traffic

 Encourage slow speeds for those vehicles who do need local access








Non-arterial street

Healthy Street Gateway



#### Non-arterial street

Healthy Street Gateway




Planter: 42" Diameter x 30" Tall Sign Block: 22" Diameter x 23" Tall



# Bike races ateway te baron mumphy Elemeintsets Menu



## **Neighborhood Greenways & Healthy Streets**







1/5/2022

22

## **Next Steps**

- •Funding
- •Project Status
- •Alki Point Update





# Funding

- Coronavirus Aid, Relief, and Economic Security (CARES) Act
- City's Emergency Response Funds
- Maintenance and Operations Funds

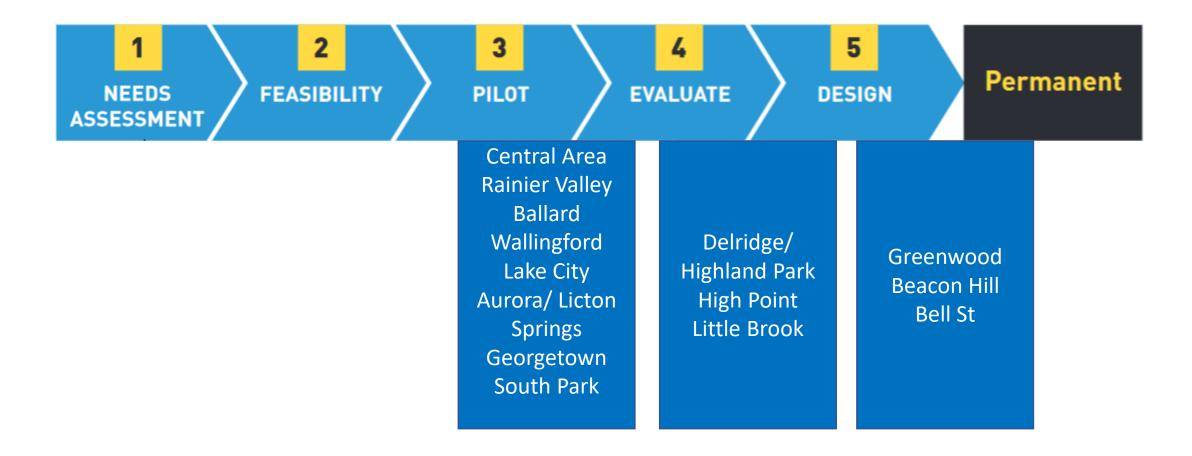


- Coronavirus Local Fiscal Recovery Fund (\$1.8M)
- To Be Determined





## **Healthy Street Project Status**





### Alki Point Keep Moving Street Status Update



### **KEEP MOVING STREETS**

#### Beach Drive

- Open Restaurant
- Temporary Pick Up Zone
- Temporary Closure Parks Coordination
- 3 ADA Parking

#### **Existing Bike Facilities**

- In Street, Minor Separation
- Multi-use Trail





# Alki Point – 2021 Outreach

- 2021 Survey
  - Open from September 3<sup>rd</sup> December 21<sup>st</sup>
  - 2,030 Responses
- Door-to-door to nearby businesses along Alki Ave SW (October 15<sup>th</sup>)
- Stakeholder meetings
  - Reached out to ~30 stakeholders to set meetings and ask them to provide feedback
- Phone calls
- Emails
- Micromobility Outreach Event (October 2<sup>nd</sup>)
- A-frames (along project from September to December)
- Notices requesting public feedback via project listserv, webpage, social media, West Seattle Blog, etc.



## Alki Point – Preliminary Survey Themes

- 2,030 respondents
  - Not everyone answered every question
- Almost 45% of survey takers use the street daily
- 65% of survey takers drive to get to Alki Point
- Top two values for a permanent design are:
  - Additional space for walking and biking
  - Maintaining access to Alki Point Parks

Q 13: If applicable, which improvement would make you feel safest walking or running?

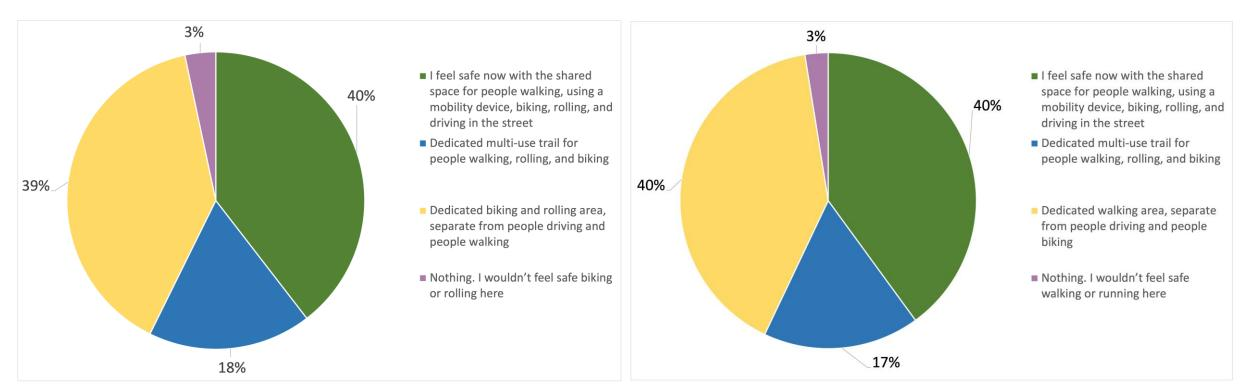
- **40%** felt safe with the current Keep Moving Street shared space
- **40%** favor separate space for walkers and rollers
- **17%** favor a multi-use trail



# **Alki Point – Preliminary Survey Themes**

Q 12: If applicable, which improvement would make you feel safest biking or rolling?

Q 13: If applicable, which improvement would make you feel safest walking or running?





# **Questions?**

**Email** <u>StayHealthyStreets@Seattle.gov</u> or <u>Summer.Jawson@seattle.gov</u>

Visit www.seattle.gov/stayhealthystreets

