Alaskan Way Safety Project Virginia St to Broad St Seattle Freight Advisory Board





Purpose: Share updated 30% design for the Alaskan Way Safety Project

Agenda:

- 1. Project overview
- 2. Initial design
- 3. Updated design
- 4. Project schedule & next steps
- 5. Questions & discussion



Project Overview

The Alaskan Way Safety Project will create seamless connections for people walking and biking, by building a protected bike lane (PBL) on Alaskan Way from Virginia St to Broad St to connect the future Waterfront bike path with the Elliott Bay Trail.

The project will also create intersection safety improvements, lane reconfiguration, and sidewalk and curb repair to make Alaskan Way a safe and accessible route for Seattleites and visitors alike.



Alaskan Way Safety Project area



Waterfront Changes

The Office of the Waterfront is leading several nearby projects that are improving bike access and changing vehicle traffic patterns along Alaskan Way and Seattle's central waterfront.



Completed waterfront bike path on Alaskan Way from S King St to Yesler Way





Waterfront bike path under construction between Yesler Way and Virginia St, planned opening by 2024

Recently opened Elliott Way provides gradeseparated through route for vehicles between central waterfront and Belltown



Pier 66 Cruise Operations

- Approximately 100 cruise sailings from April-October
- Up to 5,000 passengers getting on and off each ship over a 10-hour period
- Passenger loading occurs on the west side and freight staging is on the east side
- Traffic control plan is in place to support cruise operations and maintain through traffic
- Pier 69/Victoria Clipper Terminal has daily year-round sailings, but significantly less passenger loading activity



Photo of sailing day operations at Pier 66 (Port of Seattle)



Initial Design

- In spring 2022, we shared a design that included a full-time east side bike facility south of Wall St.
- This design avoided cruise operations at Pier 66, but required people biking to cross Alaskan Way twice, even on noncruise sailing days.
- We received a substantial amount of feedback from people concerned about this design, and we worked to evaluate a continuous west side option.



Initial design for Alaskan Way (spring 2022)



Updated Design

Normal Operations



Continuous two-way PBL on the west side of Alaskan Way

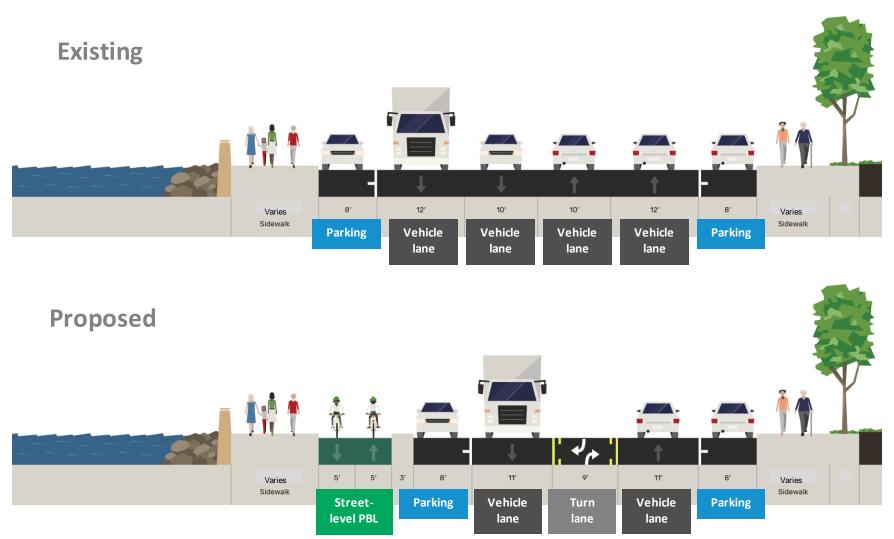
Cruise Operations



West side PBL closed between Wall St and Blanchard St, bike detour via path on east side of Alaskan Way



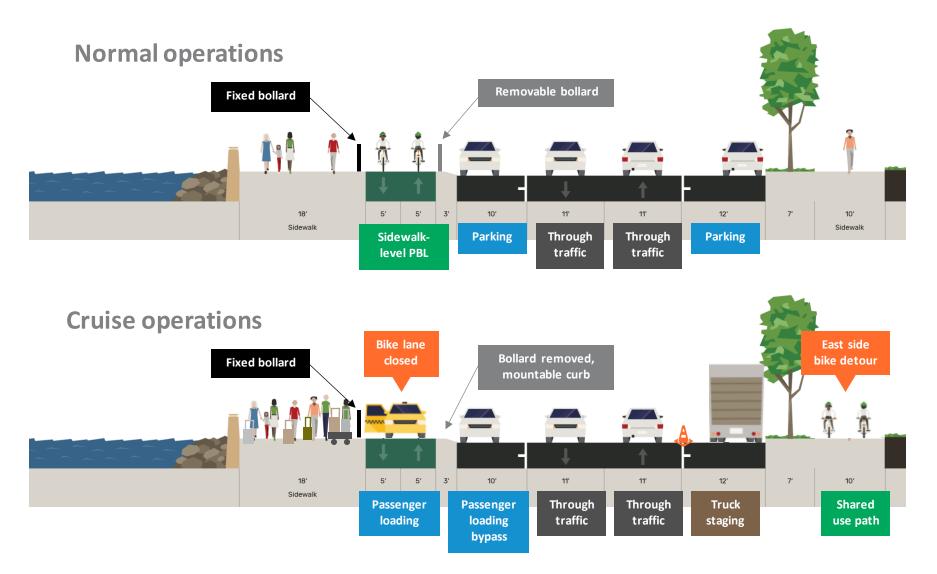
Typical Design



Typical cross-section and dimensions shown, design and dimensions may vary



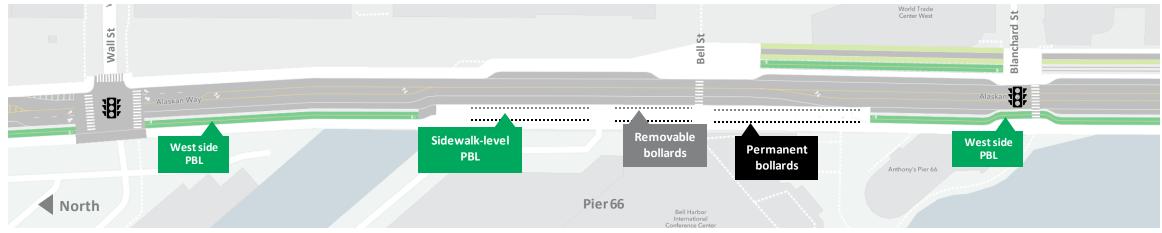
Pier 66 Design



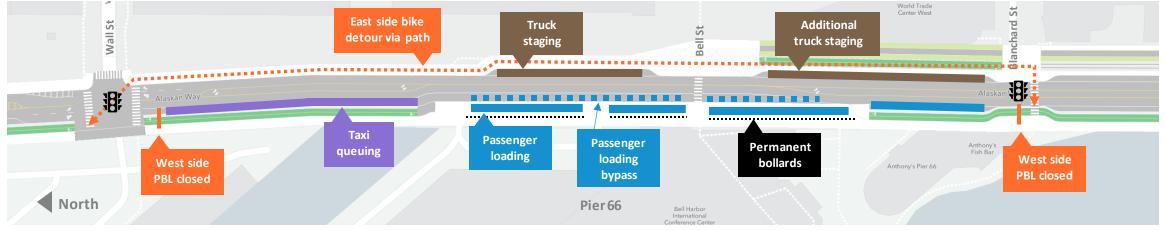


Pier 66 Design

Normal operations



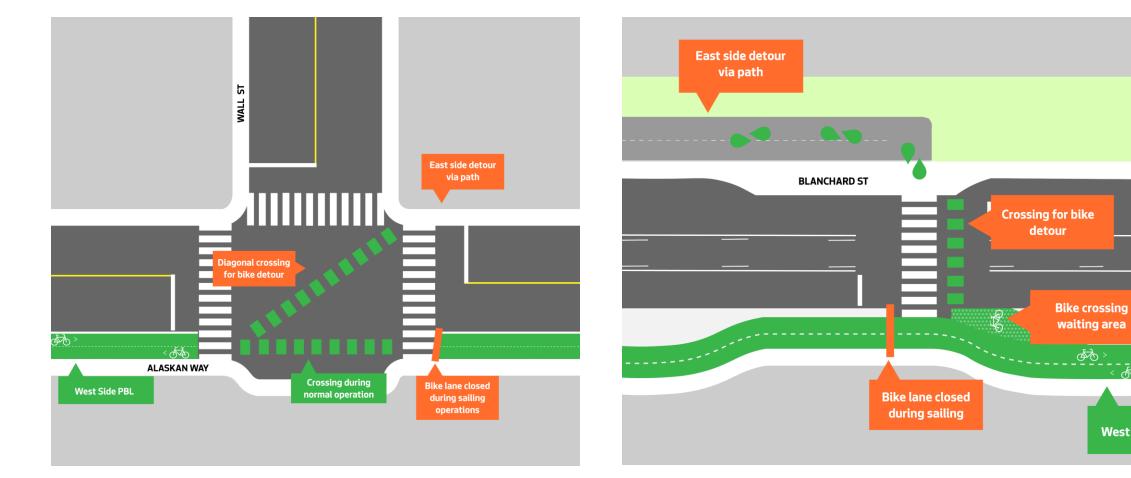
Cruise operations





Bike Detour Crossings

Wall St crossing



Blanchard St crossing



₩

West side PBL

₫<u>\$</u>} >

Safety elements

- A west side, two-way PBL separated from vehicles by a curb
- An east side, two-way path across from Pier 66, to provide an all ages and abilities bike detour route on cruise sailing days
- Redesigned street with one lane in each direction to slow speeding vehicles
- Sidewalk repair and upgraded ADA curb ramps
- Intersection safety improvements including:
 - Shorter pedestrian crossing distance
 - Leading Pedestrian Intervals (LPI)
 - Bike traffic signals
 - Restricted right turn on red
 - Vehicle left turn lanes

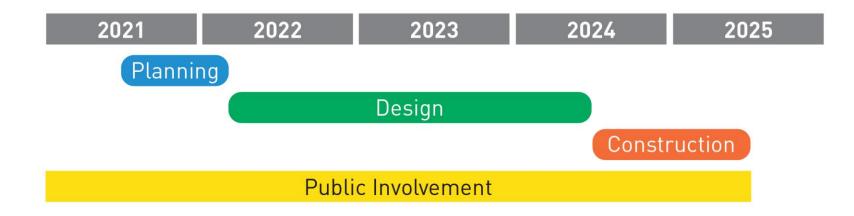


Example of a similar PBL design and safety elements along 2nd Ave in Belltown



Project Schedule & Next Steps

- Currently at 30% design
- Working towards 60% design by the end of July
- Plan to finish design by early 2024 with construction starting later in 2024







Stay in touch:



- AlaskanWaySafety@seattle.gov
- 206.775.8894
- (h)
- www.seattle.gov/transportation/AlaskanWayProtectedBikeLane



