

The City of Seattle

Landmarks Preservation Board

Mailing Address: PO Box 94649 Seattle WA 98124-4649 Street Address: 700 5th Ave Suite 1700

LANDMARK NOMINATION

Name: Frances Skinner Edris Nurses Home Year Built 1923

Currently known as the American Cancer Society office building.

Street and Number2120 1st Ave N
Assessor's File Number080900-2695
Legal Description Parcel A of City of Seattle Short Subdivision 77-96, recorded
December 13, 1977 under Recording Number 7712130694, as amended by document
recorded January 31, 1978 under Recording Number 7801311074, in King County,
Washington.
Present Owner: Arbor Space LLC
Present Use:Office Building for the American Cancer Society
Address of Owner: 8 Boston St #1 Seattle, WA 98109
Original Owner: Children's Orthopedic Hospital of Seattle
Original Use: Nurses Dormitory for the adjacent Children's Orthopedic Hospital
Architect: A. H. Albertson
Builder: Unknown

This highly intact building, of the <u>Colonial - Georgian Revival</u> style, was originally the nurses' home for Children's Orthopedic Hospital on top of Queen Anne Hill. At that time, most nurses were young single women, and hospitals customarily provided group housing for them. The initial nurses' home was the Fresh Air Cottage, the hospital's first structure, built in 1908. It was razed; and this building constructed in 1923.

Submitted by: Brian Regan	
Brad Regor	
Address: 8 Boston St #1, Seattle, WA 98109	
Phone: 206 283-9350	
Date <u>1-15-18</u>	
Reviewed: Historic Preservation Officer	Date _

Frances Skinner Edris Nurses Home

TABLE OF CONTENTS

DESCRIPTION OF APPEARANCE	Page No.
Exterior Interior Setting: Immediate Neighborhood	4 5 7
STATEMENT OF SIGNIFICANCE: Neighborhood History Newcomers Eden Hill Seattle Children's Orthopedic Hospital	8 8 9 9
HISTORY OF THE SUBJECT Short History of Nursing Francis Skinner Edris The Fresh Air House Architect A. H. Albertson	11 13 13 14
<u>BIBLIOGRAPHY</u>	15
MAPS & PLANS Neighborhood Location Map Site Map (Survey) Site Map (Zoning) Old Plat Maps Seattle Building Permit History Cards – DCI Micro Original Plans – 1923 Remodeling Plans – Dept. Of Health – 1968 Remodeling Plans – Dept. Of Health – 1970 Assessor's Cards	16 17 18 19 film 21 23 29 32 38
PHOTOGRAPHS Neighborhood Context Photos Photos of Subject – Exterior Photos of Subject – Interior	40 42 46 51
Appendix A - Abraham Horace Albertson (Architect)	56
Photos of Buildings Designed by A.H. Albertson	59

DESCRIPTION OF CURRENT & HISTORICAL APPEARANCE

Exterior:

Style: Colonial - Georgian Revival: The name of the style reflects the late-19th-century fascination with homes built by the early English and Dutch settlers, an affection that intensified through the World War I and II years before peaking in the mid-1950s. Colonial Revival is essentially a mixture of styles, all uniquely American. Colonial Revival sought to follow American colonial architecture of the period around the Revolutionary War, which drew strongly from Georgian architecture of Great Britain.

The present physical appearance and characteristics of the building exterior are essentially <u>unchanged</u> from the original.

The rectangular building is concrete frame construction with mostly red brick cladding; and with some stucco and tan-colored terracotta accents. The cornice is of terracotta in a leaf pattern with a twisted band below. A second terracotta course runs between the second and third stories, with an egg-and-tongue pattern and a twisted band below. The entry is toward the north end of the west façade, with a flat-roofed concrete porch approached by several steps from the north side. The porch roof is supported by two groups of turned wood posts and thin square columns with capitols. The door itself is oak with leaded glass and is flanked by eight-light sidelights. Most windows are six-over-six with double-hung wood sash; a group of four windows is just north of the entry on the first and second floors feature turned wood trim.

The roof is hipped and clay-tiled. From the north end of the roof, there are two intact brick chimneys serving the extant wood-burning fireplaces on the floors below. Also present are some cupolas or other vents, possibly covered with weathered copper. The outside edge of the roof is lined with copper gutters leading to scuppers, collector boxes and rain leaders, all of which may be the originals, if only in form and location based on the original elevations. These need some repair and/or cleaning based on water leaking from them onto the adjacent masonry.

To the south of the front entry on the west façade is a three-sided bay on the first and second stories which is clad with stucco and has three six-over-six windows on each floor. Between the windows are turned mullions, similar to the turned pieces at the entry. The rear (east) side has another entry porch with a shed roof supported by two pairs of square columns. The north elevation, on Boston Street, has a narrow drive down to a garage door opening to the daylight basement, now used as a secondary entry. Windows on the rear and both end elevations are

primarily six-over-six, with turned mullions on the first floor. The daylight basement level is clad with stucco and also has six-over-six windows.

Please also see comparative historical photos, current photos, aerials and blueprints in the photos section.

Interior:

The building is four levels: a basement with 3 floors above. From what's legible on the old plans (attached), the original floor layout intended a gracious environment for the young nurses who were to reside there. In the north part of the daylight basement was a garage and a large area for receiving new arrivals and staging departures and supplies. The basement also included a large kitchen, laundry, meeting (dining?) rooms and big storage rooms.

The main floor featured a formal entry on the west side, with reception rooms on both sides of it. On the north end was a large "sitting room" with a big wood-burning fireplace (extant). The remainder of the main floor contains a hallway connecting 2 bathrooms with tub and showers and 8 individual sleeping rooms with closets. The main stairway, leading up across the hall from the main entry, featured a banister with turned wood styles (extant but painted over and damaged).

The 2nd floor also had a sitting room with fireplace (extant), as well as 2 bathrooms with tub and showers and several individual sleeping rooms of various sizes. The top (3rd) floor plan is a copy of the 2nd, but with no sitting room.

It's difficult to glean from the old records or visual inspection what the **original interior finishes** were. The upper floors are now covered with direct glue-down commercial carpeting; but one small area where the carpet was pulled back revealed what may be fir or oak flooring beneath.

The present floor layouts are similar to the original layout in most respects. However, the various owners and occupants have made many floor plan and interior finish alterations and other modifications.

As can be seen in the 1968 Dept of Health plans attached:

The former reception room just south of the main floor entry was closed off from the entry with a reception wall/window; its south wall was removed and the 2 now-adjoining rooms turned into an office (Room #104 extant). One of the bathtubs in Room #110 was replaced with a urinal to make it a men's room. An interior demising wall was removed to make Room 108 an office. They also removed and added walls on the 2nd floor to make an enlarged office #202, reducing the size of the sitting room (#200) to make an office there; and opened up a wall adjoining #200 and #201. On the 3rd floor, at least one closet was removed. Almost all spaces throughout the upper 3 floors were converted into offices or conference rooms; and some windows were changed. The bathrooms were ventilated, and

some plumbing fixtures and cabinets added/replaced. No basement plan is available from that remodel. Also, it's unclear how any interior finish surfaces were repaired/modified at that time.

In the <u>1970 remodel plan</u> (attached) by the Dept of Health, for the Queen Anne Family Planning Clinic, a portion of the basement was converted to a clinic with 2 exam rooms replacing the original kitchen and laundry. A wall was installed in the large room across the hall, creating a reception room and a conference room. Some windows there were altered, door transoms removed, a new drop ceiling, cabinets and carpeting installed - according to the plan.

The 1970's Seattle economy must have been rough. According to permit records, the building was vacant in the late 70's and used as a "haunted house" by the KJR Variety Club. The American Cancer Society applied for a permit on 4/3/78 to substantially remodel the building into their offices; and the permit was issued one month later.

Most changes made to the interior by the American Cancer Society can be best seen in the attached plans drawn for them by Bittman Sanders Hasson, Architects in <u>1977 and 1978</u> as follows:

<u>Basement:</u> Walls were installed in the former storage rooms to make more, smaller rooms. There's now a mechanical room, a bathroom and a dumbwaiter serving a kitchen area where the family planning exam rooms used to be. Various code upgrades, including self-closures on doors.

<u>Main Floor:</u> It appears that the interior doors may have been replaced – See Door Schedule. There is also a wall added where one was previously removed in the reception office.

2nd & 3rd Floors: Hard to tell what, if any, floor plan changes were made.

It may have been at this time also that the extant acoustic ceilings were installed throughout the upper 3 floors of the building, attached to shallow frames against all ceilings. These acoustic frames are set inward of the walls, leaving about a one-foot border around them in the halls and all rooms. Through these borders, a gaggle of exposed electric cables are run - primarily in the hallways. See typical hallway photo attached.

Apart from the acoustic ceilings, the main floor ceiling height is 9' and all others are 8'.

The interior walls, which are painted plastered concrete or stucco over wood frame. All wood trim and doors are also painted over. See interior photos. Interior doors are painted 3-panel wood, likely fir. Most office space doors include a small inoperable transom over them, which are either painted shut or boarded and painted over.

Almost all windows seem to be of the original wood frame, single pane, with the

exception of some in the basement that were apparently replaced in the 1968 remodel plan. Also, according to the ACS, the window above the south side exterior door was recently replaced with a steel frame window after some water leakage.

Per an appraisal by Kidder Mathews of 11/28/17, "The interior finish is of average quality and condition. It consists of tile, commercial-grade carpet, painted drywall walls, and acoustic-panel ceilings. The basement is partially finished. The building is comprised of three floors of office space above a partially finished basement. The top three floors are each laid out with several private office suites, closets, breakrooms and restrooms flanking a central hallway. There are two stairwells at north and south-ends of the building. There are two restrooms on each office floor, with the top floor having a third."

See interior photos attached.

SETTING: IMMEDIATE NEIGHBORHOOD

The subject is located on the top of Queen Anne Hill, an affluent neighborhood and geographic feature in Seattle, northwest of downtown. The neighborhood sits on the highest named hill in the city, with a maximum elevation of 456 feet (139 m). It covers an area of 7.3 square kilometers (2.8 sq. mi), and has a population of about 28,000.

The subject property stretches along the east side of 1st Ave N, the full block between Boston and Crockett Streets. It's one block east of the main commercial strip, Queen Anne Ave North. The area around Queen Anne Ave and Boston Street is the center of a small commercial business district populated by 1 to 4-story retail and mixed-use retail/office or retail/residential buildings, mostly serving the Queen Anne neighborhood. The largest of these is the Safeway store and parking lot immediately west across 1st Ave N from the subject.

To the SW on Queen Anne Avenue is a large 4-story mixed-use building anchored by Trader Joe's, a bank and other retailers. On both sides of Boston Street, between the subject and Queen Anne Avenue are other 1 and 2-story commercial buildings, including one at 2-10 Boston St of some historical note.

The zoning of the nearby area is a mixture of commercial (NC2-40), low-rise multifamily (LR2) and single family. The subject, the adjacent Queen Anne Manor retirement home east of it, and those properties on both sides of Boston Street to the north are all zoned LR2. To the south, across Crockett Street, east of 1st Ave N is zoned single family residential. To the west, all zoning across 1st Ave N is NC2-40'.

The development in these zones generally reflect the current zoning code. The single-family homes to the south, across Crockett street from the subject, are

typical well-maintained Queen Anne craftsman bungalows built around 1905-1907. The buildings adjacent, east of the subject comprise the former historic Children's Orthopedic Hospital, now the Queen Anne Manor retirement home, and range from 1 to 5 stories. To the north is Boston Street, and across Boston Street is a boxy, flat-roofed, 3-story 1959 apartment building designed in the style of the time. Directly in front of the subject, across 1st Ave N to the west, is the Safeway grocery store and its large surface parking lots.

The aerial and street-level photos attached (and of course, Google maps) provide a clear perspective of the current immediate surroundings of the subject.

STATEMENT OF SIGNIFICANCE:

Neighborhood History:

The top of Queen Anne Hill was slow to develop, with some of the first residences being located around 1889-1890 about 8 blocks south of the subject on 1st Ave N, near Galer Street. Please see photo of these early homes and an aerial of them attached. Upper Queen Anne developed quickly after that.

The hill became a popular spot for the city's early economic and cultural elite to build their mansions, and the name derives from the architectural style typical of architecture popular in the 1880s; but the hill's steep slopes made it one of the last neighborhoods in Seattle to be completely developed.

The hill that came to be known as Queen Anne was formed by the Vashon Glacier more than 13,500 years ago. The hill was almost surrounded by water, Smith's Cove and Salmon Bay and the marsh that connected them on the west, Lake Union on the east, and a creek that connected Lake Union and Salmon Bay to the north. Native Americans of the Shilshole, Duwamish, and Suquamish tribes camped around the base of the hill to gather fish and shellfish, and to hunt. When settlers from the United States arrived on Puget Sound, the Duwamish lived in permanent settlements of cedar long houses south of the hill at what became downtown Seattle. The Shilshole lived on the north side of Salmon Bay. A meadow south of the hill was called baba'kwob or prairies. It stretched between Lake Union and Elliott Bay and the tribes trapped ducks flying between Lake Union and Elliott Bay in nets.

Newcomers

In 1851, members of the Arthur A. Denny (1822-1899) Party arrived and began filing claims to the land. David Denny (1822-1899) liked the meadow (the alternative was dense forest) and he claimed 320 acres there. The newcomers called the area Potlach Meadows because the Duwamish gathered there for tribal festivals. On January 23, 1853, a famous Seattle honeymoon, that of David and Louisa (1827-1918) Denny, was spent on this land. The claim was bounded by

Lake Union and Elliott Bay and what would become Depot Street (Denny Way) and Mercer Street.

Eden Hill

Settlement of "Eden Hill", as Queen Anne hill was then known, began around the base. Thomas Mercer (1813-1898) settled just north of the Denny claim next to Lake Union. Dr. Henry Smith (1830-1915) staked out the cove on the west that would bear his name. John Ross picked the area on the north along The Outlet, the shallow creek that connected Lake Union to Salmon Bay. Edmund Carr chose the northwest corner, on the south side of Salmon Bay.

Eden Hill was slow to develop. The thick forest and steep slopes discouraged settlers who needed flat, open land on which to build their farms. Loggers found plenty of tall timber elsewhere where geography was more cooperative. A military road cut through the forest in the 1860s followed a Native American trail on the east side of the hill that would later become Dexter Avenue. In 1872, David Denny subdivided 500 acres into building lots, but these were slow to sell. He even offered a two-for-one deal if the buyer immediately erected a house. The hurricane of March 1875 helped settlement by knocking down thousands of trees, but some houses and barns went as well. George Kinnear (1839-1912) moved to Seattle from Illinois in 1878 and launched the transformation of Eden Hill into a residential district.

Beginning in 1902, electric street car lines reached to the top of the hill along Queen Anne Avenue and up the easy grades of 5th Avenue N and 10th Avenue W. The 18 percent grade of Queen Anne Avenue was equipped with a system of counterweights built under the street to pull cars up and slow them down the hill. The grade up Queen Anne became known as The Counterbalance. These routes made possible the development of the top of the hill and homes and businesses soon followed. During the first decade of the twentieth century, many fine homes were built on the south side of the hill to take in views of Mount Rainier, Elliott Bay, and the growing city.

Seattle Children's Orthopedic Hospital

The Queen Anne Manor, adjacent to the subject on the east, was the former home of the historic Seattle Children's Orthopedic Hospital, the "COH", built originally in 1907 by the Women's Hospital Association to provide medical care to children regardless of their ability to pay. They first opened a ward at Seattle General Hospital on First Hill, but in 1908 they opened the Fresh Air Cottage on this block. They sought a Queen Anne site because it was among the highest points in the city and thus was felt to have the healthiest air. A three-story, 27-bed hospital was built in 1911, designed by Somervell and Cote. A fourth floor was added in 1921, expanding capacity to 78 beds. In 1928 the entire facility was re-designed by A. H. Albertson, with a new wing with glazed terra cotta tile and an arched entrance

portico on Warren Avenue North. The original Fresh Air Cottage was razed at this time.

Per the book, "Hope on the Hill" by Walt Crowley and David Wilma: "In the spring of 1898, a 5-year-old Seattle boy named Willis Clise suffered and eventually died of what was called "inflammatory rheumatism." There was no treatment, and no doctor west of Philadelphia who specialized in childhood ailments. Willis's mother, Anna Clise, embarked on a mission to create an association dedicated to providing surgical and other hospital care to children, regardless of class, race, or ability to pay.

She organized a board of like-minded Seattle women and in 1908 opened an eight-bed treatment and recovery facility. Today Seattle Children's is a regional medical center, a leader in pediatric medicine research, and is consistently ranked among the top 10 children's hospitals in the nation."

Per the Seattle Children's Hospitals history site: "The COH and the guilds to fund it were initially started by Wisconsin-born Anna Herr Clise. Her husband James W. Clise and their newborn daughter Ruth arrive in Seattle on June 7, 1889, after James's sister urges the family to leave their home and prosperous real-estate business in Colorado and join her in Seattle. The family establishes a new home at the foot of Queen Anne Hill, just 38 years after the 24-member Denny Party – Seattle's original settlers – landed on the beach at Alki Point in 1851. James quickly becomes one of Seattle's leading real-estate developers and financiers. By 1893, Anna and James have added two more children – both boys – to Seattle's swelling population of 43,000.

Just as hordes of gold prospectors flood Seattle for provisions on their way to the Yukon Territory, tragedy strikes the Clise family when their youngest son, 6-year-old Willis, becomes seriously ill. For all their money and connections, Anna and James are powerless to help Willis, and he succumbs to untreatable inflammatory rheumatism (acute swelling of the body's joints) on March 19, 1898. At the time of Willis's death, the closest children's hospital is in San Francisco; however, the most advanced treatments for children are at Children's Hospital of Philadelphia, some 2,800 miles away. Eight years after Willis' death, Anna and James escort their 17-year-old daughter Ruth to Miss Baldwin's Finishing School outside Philadelphia. It is late summer 1906.

In Philadelphia, Anna's cousin, Dr. John Musser, who had established a ward for crippled children at Children's Hospital of Philadelphia, gives her a tour of the hospital – the first institution in the United States dedicated to pediatric medicine. In Syracuse, Anna gets a tour of the Hospital for Women and Children, an organization founded by a group of the city's leading women to treat female and childhood ailments and to train nurses.

On the week-long railroad journey back to Seattle, Anna reflects on Willis's painful illness and dreams of starting an organization – like those she toured on the East Coast – to treat sick and crippled children in Seattle. On January 4, 1907, six months after her trip to Philadelphia, Anna gathers 16 of her friends – a Who's Who of the city's leading women – to discuss the lack of treatment options for children in local hospitals. The women – almost all mothers – agree to form an association to provide surgical care for children with orthopedic disorders regardless of patients' race, religion or gender. Each of the original members agrees to pay an annual membership fee of \$10; each also antes up an additional \$10 to launch the treasury.

Since Seattle's poor have no money, the women decide that all children will receive care regardless of the family's ability to pay. They agree that support for the hospital will have to come from the community. On January 11, 1907, Anna Clise files the articles of incorporation for the Children's Orthopedic Hospital Association. This institution becomes the first pediatric facility in the Northwest and the third on the West Coast."

In 1947, the COH became affiliated with the new University of Washington medical school. All the pediatric functions moved to a new facility on Sand Point Way NE in 1953 and evolved there into the now-renown Seattle Children's Hospital.

The old hospital building on Queen Anne was then purchased by King County and served as a Health Department clinic; and was later converted to its current use as the Queen Anne Manor retirement home.

HISTORY OF THE SUBJECT

Short History of Nursing:

"It is hard to believe that comparing two Queen Anne buildings constructed to house single women would involve European Renaissance history, the impact of the Protestant rebellion on the Catholic Church and the exploitation of women workers in American hospitals. The buildings are the 1924 Frances Skinner Edris Nursing Home at First Ave. N. and Boston St., adjacent to the original Queen Anne site of Children's Orthopedic Hospital; and the exquisite 1930 Saint Anne Convent at First Ave. W. and W. Comstock.

The historic link between the two buildings can be traced to the Reformation in the 16th century and the spread of Protestantism in Europe. Before the advent of Protestantism, all the nurses in European hospitals were nuns in the Catholic Church. Where Protestants became predominant, Catholic institutions including schools, universities and hospitals were shut down or replaced. The priests, monks and nuns who served in them were dispersed. As Sister Joseph of the

Sisters of Providence Order who founded the state's first hospital made clear, unlike 16th c. Central Europe or England, there was a place in the United States for hospitals associated with the Catholic Church. By the 20th c. in the United States, the women working as nurses in Protestant-managed and secular hospitals were not unlike the nuns they had replaced, single and in need of training and housing. Most American hospitals built homes for the women they required to care for their patients. As with the original Seattle Children's Hospital.

Both the convent and the home for nurses stand as obsolete witnesses of discrimination against women. Like the nuns, the young women at Frances Skinner Edris Nursing Home lived sequestered lives in small rooms, with few recreational opportunities. Protected, so to speak, from the temptations of life in the city, they were on-call at all hours to meet patient needs and the demands of their male doctor bosses. They lived in stark contrast to the doctors and their families who occupied fine homes built in the 1920s, especially along Boston Street and Fifth Avenue North." - Queen Anne Historical Society

In 2000, the City of Seattle began a systematic and comprehensive effort to survey and inventory historic resources in the City. To date, surveys and inventories of eight neighborhoods have been completed as well as neighborhood commercial districts and residential properties built prior to 1906. As part of that, the subject and 2 other buildings nearby have been identified as "appearing to meet the criteria of the National Register of Historic Places". One these is the Butterworth Building at 2-10 Boston Street; and another is the Queen Anne Manor, adjacent to the subject and mentioned above.

Regarding the subject – the <u>Frances Skinner Edris Nurses Home</u> - the survey states:

"This highly intact building was originally the nurses' home for Children's Orthopedic Hospital. At that time, most nurses were young single women, and hospitals customarily provided group housing for them. The initial nurses' home was the Fresh Air Cottage, the hospital's first structure, built in 1908. It was razed; and this building constructed in 1923.

It was purchased by King County following the hospital's move in 1952, and has been the home of the American Cancer Society since the 1980s. It is the most intact reminder of the early hospital, as the adjacent building has had extensive alterations.

Children's Orthopedic Hospital was founded in 1907 by the Women's Hospital Association to provide medical care to children regardless of their ability to pay. They first opened a ward at Seattle General Hospital on First Hill, but in 1908 they opened the Fresh Air Cottage on this block. They selected Queen Anne because it was among the highest points in the city and thus was felt to have the healthiest air. A three-story, 27 bed hospital was built in 1911, designed by Somervell and Cote. A fourth floor added in 1921 expanded capacity to 78 beds. In 1923, a new nurses' home, designed by A. H. Albertson, replaced the Fresh Air Cottage. In

1928 the entire facility was re-designed by Albertson, with a new wing with glazed terra cotta tile and an arched entrance portico on Warren Avenue North. In 1947 the hospital became affiliated with the new University of Washington medical school, and all the pediatric functions moved to a new facility on Sand Point Way NE in 1953. The building was purchased by King County and served as a Health Department clinic.

According to the DON Historic Inventory <the suggestion of a morgue is perhaps incorrectly conflated with the Queen Anne Manor next door>: "In 1968 the clinic closed, and the building was used for county offices and the morgue until being turned into a retirement home." This appears in conflict with the 1968 remodeling plans filed by the "Department of Health" wherein some windows were altered; and some interior wall were removed and others added; and then again in 1970 for the Queen Anne Family Planning Clinic. See details in the Dept. of Health plans attached.

Per the book, "A Place for Children": "Two major gifts also made possible the <u>Frances Skinner Edris Nurses Home</u> in 1922: One was another donation from Mrs. D. E. Skinner; the second from Mrs. C. D. Stimson. It was then named in memory of Skinner's daughter, Trustee Frances Skinner Edris."

<u>Francis Skinner Edris</u> was the mother of Jeannette Katherine Rockefeller, who married Winthrop Aldrich Rockefeller, son of John D. Rockefeller. Winthrop was also married to Barbara 'Bobo' Sears, ex of Richard Sears II.

Per seattlechildrens.org/about/history: "COH Trustee Frances Skinner Edris, the daughter of Trustee Jeanette Skinner and William Edris, passed away 24 hours after giving birth to a daughter. Stunned trustees and community members donate generously in her memory, and in 1924, the Frances Edris Nurses' Home opens on hospital property with room for 40 nurses."

The Fresh Air House

Per HistoryLink.org: "On June 1, 1908, the Children's Orthopedic Hospital Association opens Fresh Air House on what is now the COH property. Sometimes called Fresh Air Cottage, the frame structure houses convalescing patients who have been operated on at Seattle General Hospital. There is room for 12 patients and a matron. In 1911, a three-story hospital will open next to the cottage.

Hospital Trustee Maude Parsons is credited with locating the property on Queen Anne Hill. As a member of the Association's Building and Grounds Committee, she traveled by streetcar all over Seattle searching out likely properties for a hospital to serve crippled children. At the suggestion of another trustee, Parsons climbed the stairs of the water tower on Queen Anne Hill where she could see the neighborhood. She spotted three vacant lots on Warren Avenue between Boston and Crockett. The location was ideal, being on streetcar lines and distant from the noise and pollution of downtown.

The trustees bought the lots for \$5,500. Parsons entered into a contract with the board to build the cottage. Not all the neighbors were thrilled with the new institution and they combined to block the building permit before the Board of Public Works and the City Council. Dr. James E. Crichton represented the neighbors and state, stating that "the institution would be an offense to the residents of the vicinity by reason of the nature of the cases it will receive" (CHRMC Archives). The neighbors suggested that the convalescing children be relegated to the "Pesthouse" on Beacon Hill where the County lodged contagious disease cases. Despite neighborhood opposition, the permits were approved.

The children were cared for by nurse Mabel Hardie. At the time, crippled children were often kept out of school because of their disabilities. The trustees arranged for a teacher from the Seattle School Board to tutor patients. The trustees built a fence within the property line to allow planting of a hedge.

The hedge was to serve as "a screen for the children against any person who might be offended by the sight of them" (Minutes of the Board of Trustees, CHRMC) and would help keep out intruders. It also shielded children during construction of the new building. Fresh Air House served young patients until 1911, when a proper, three-story hospital opened on the same block."

Architect A. H. Albertson (1872-1964), who designed the subject Nurses' Home, and redesigned and expanded the COH building, was one of Seattle's most prominent architects. He received his architectural training at Columbia University and came to Seattle in 1907 as the representative of Howells & Stokes, a New York firm preparing a development plan for the Metropolitan Tract in downtown Seattle. He later worked with Joseph W. Wilson and Paul D. Richardson, a partnership that continued until 1939. Among Albertson's best-known works are the Northern Life (now Seattle) Tower (1927-29), the downtown YMCA (1929-31) and, on Capitol Hill, St. Joseph's Church (1929-30) and Cornish School (1920-21). Other work on Queen Anne includes the Mrs. Grant Smith residence at 619 W. Comstock Street (a designated landmark) and St. Anne's Convent. (1930). In 1939 Albertson joined the state office of the Federal Housing Administration, retiring as its chief architect in 1949. He died in 1964.

Please see a more complete bio and photo of Mr. Albertson in Appendix A attached.

BIBLIOGRAPHY

http://qahistory.org/childrens-orthopedic-hospital/

http://www.historylink.org/Search

http://www.seattle.gov/neighborhoods/programs-and-services/historic-

preservation/historic-resources-survey#historicresourcessurveydatabase

https://en.wikipedia.org/wiki/Queen_Anne,_Seattle

Queen Anne Community on the Hill - by Kay Frances Reinartz, PhD 1993 Publisher: Queen Anne Historical Society

A Place for Children by Emilie B Schwabacher

Hope on the Hill by Walt Crowley and David Wilma

https://en.wikipedia.org/wiki/Queen Anne, Seattle

https://pauldorpat.com/2010/10/09/seattle-now-then-the-top-of-queen-anne/

http://web6.seattle.gov/DPD/HistoricalSite/QueryResult.aspx?ID=1086707535

COH

http://web6.seattle.gov/DPD/HistoricalSite/QueryResult.aspx?ID=1094310164

2120

Shaping Seattle Architecture by Jeffrey Karl Ochsner 1994 UW Press

http://www.historylink.org/File/3414

http://www.seattlechildrens.org/about/history/

City of Seattle Dept. of Construction and Inspections Microfilm

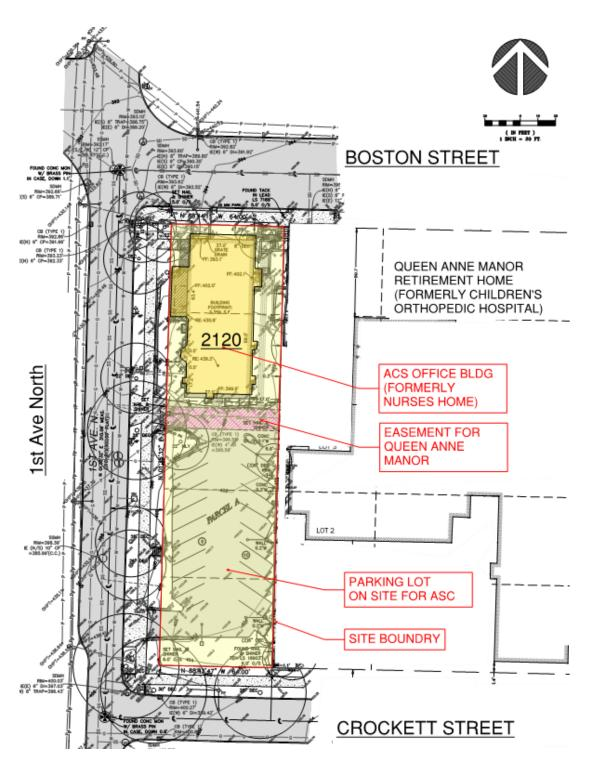
Pacific Coast Architecture Database http://pcad.lib.washington.edu/person/2219/

http://archiveswest.orbiscascade.org/ark:/80444/xv14636 RE: A.H. Albertson

NEIGHBORHOOD LOCATION MAP



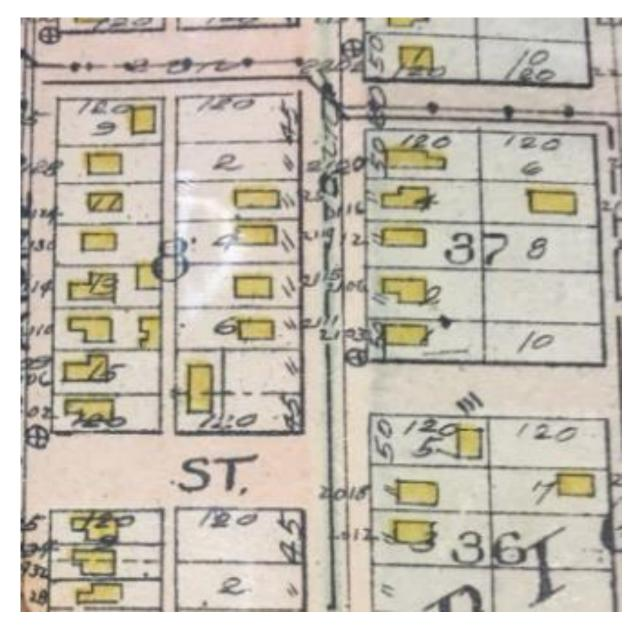
Site Map (Survey):



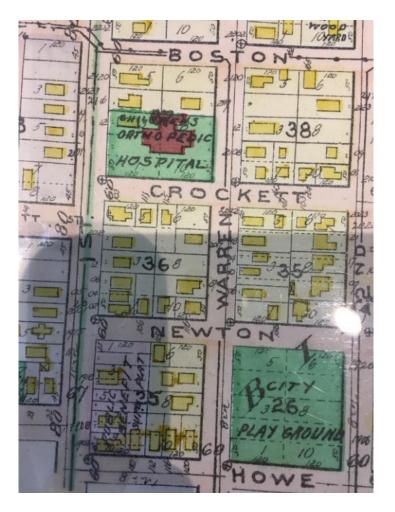
Site Map (Zoning):




OLD PLAT MAPS



1908 Plat Map Showing the Subject Block 37 From Baist's Real Estate Surveys



1912 Map Showing the Subject Block 37 From:



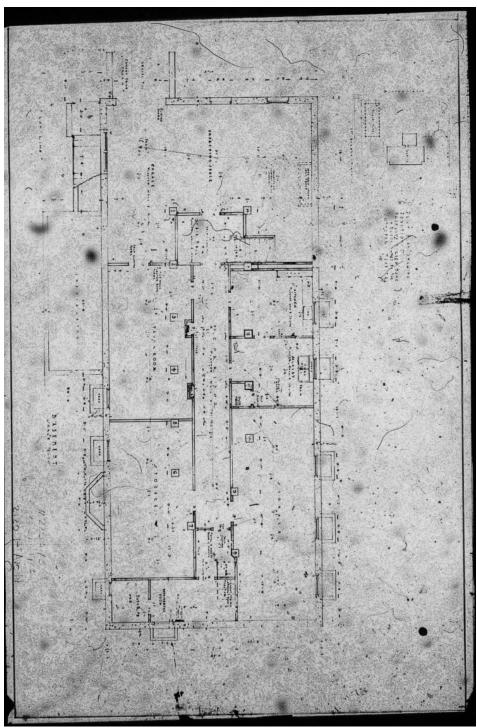
<u>Seattle Building Permit history cards – DCI Microfilm</u>

ALL BOX IN THE LIBERTY OF	101		*oo Bigelow				
PERMIT NO.	DATE.	COST	WORK	510	\$12E	CONST.	DECUPANCY
11893	1992	225	Build	14	20x24	FR	Cottage
13944	1902	30	Put on siding				
19296	1903	7.5	Build addition	1	Add. 12x18	Fā	
21376	1903	1.5	titarmai paren				
30433	1904	250	Alber-martition				
224913	1923	15,000	Bulld foundation for	3	37x90	FP	Nurses! Home
225473			(Children's Orthopedic)				Hospital
397024	1949	1,037	install sprinkler system			FF	Nurses' Home
498157	1962	- 10	Change use of nurse's quarters remaphilitation of ambulator	s to o	sarters f	or .	Home for mbulator, paties

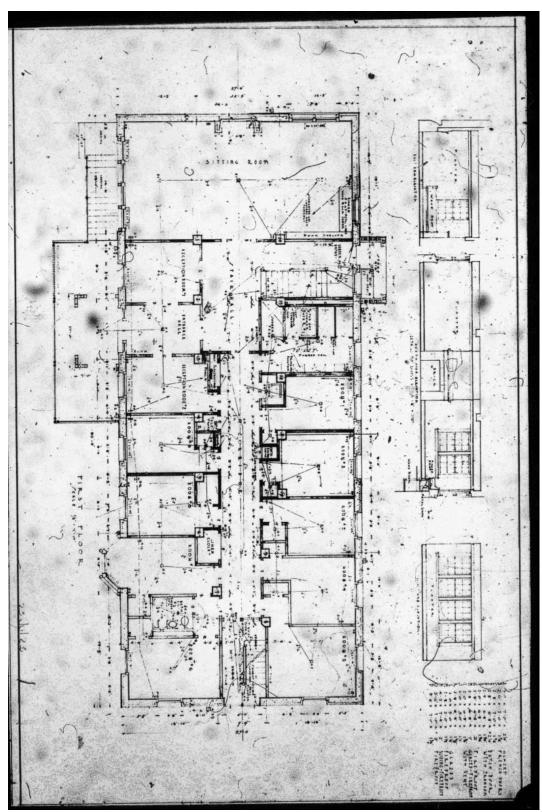
2120 19	t North		CARD #2 Lot h & 5 BLM 37 ADD Bigelow				2 gW 13**
BUILDING	BATE	COST	WORK	570	SIZE	CONST	OCCUPANCY
527548	1964	5,000	Alter por of exist bldg	3	e inconstruction of	rieringue T	O Offices access ory to Hospital plant use.
529399	1968	35,000	Alter bldg & occupy as temp. off	lices		n	0 - Offices
229), 19	1968	1,500	Alt. 2nd fl & occupy as County	nffic	109		
536916	1970	7,500	Alt.hanament	3		I	0 - Offices (acc. to hospital
130617	1914						
demination of the			P. C.				
in and the second							

Carried Street	non-mail.				-			
15	FORM ORIGINAL	corr					5763	146
13	ZAL MOLL FACE AL	MOLA	DEP	Y OF SI	MILDINGS	Microfile		NUMBER
	54267 O	250,00	HOT	ING - U	DIGHTD BY	INVEX	1/6 50	5 50
9	55499 3	50 = WOUNT		576344	i (#1	CAND	PERMI	True -
	ALSO KNOWN AS					W.64	3430 Test	FEE
	AI 2121	C FIR	ST AUG	NOR	TH on	La 1-5	Block_	37
	a BIGEL		110-25		on Lot is .	54 25	C Alley	THRU CO
		to Newhell much Co. caps	3 1/2	25,000		192.	(0)	778
	town 7m	0		Dener's Yoke	Stop Deat Value	Life of Permit	Plans Fried	Cian
	= 7 4	T (Cocana)	-117	No Shire	2	1		1-1-1
	CFFCE	1 (00000)	Occupentions	Ass. Street		New Descoult	Reported	
	Chicagon Province of the				And Smiller till	Jensey Dental	·	11
	I HIZ				Non-Street	N/C	1	(DD)
	Permission is here approved plans ar	nd specifications	s pertaining ther	eto, subject to	compliance i	with the Cross	nereon and according to the C	arding to th
•	Permission is here approved plans or TO A	MAKE TING	INTERU OFFICE BU	OR AL	TERAT	TONS 4 AM	TO OCU	arding to the
•	Permission is here approved plans on EYIS AS A	MAKE TING	INTERL OFFICE BY ACCES ANS.	DR AL B) BU SOLUTIONS PERM	TERAL TE	TONS 4 AM	TO OCUL AA D COT	arding to the
•	Permission is here approved plans or TO A EXIS AS A MAIN SPECIAL APPROVALS STARTING OF THE PROPERTY OF T	MAKE TING N OFFI DIAIL) CONSTRUCTION CANCE LN, SANC	INTERL (DEFINE ICE BY ACCES ANS N WITHOUT A BY ICE SO	OR AL DR AL D'CT., SSORY GEORGE JILDING PERM CLETY C	TERA	TONS 4 AM	TO OCU AND OCCUPAND IMPRISOR	PEROPE
•	Permission is here approved plans or TO A EYIS AS AT MAIN SPECIAL APPROVALS STARTING Owner AIMER Architect BITT MAIN AFC.	MAKE TING N OFFI DIATI) CONSTRUCTION CANCE LN, SAND	INTERL CE BU ACCES ANS. NWITHOUTABL R SOU DERS, HA	DR AL BO SORY FOR 1209 TO	TERAL TE	MONS G AND BLISH KIN G LOCATION	TO OCU AND DOCUMENT OF THE PROPERTY OF THE PRO	PP
	Permission is here approved plans or TO A EXIS AS AI MAIN SPECIAL APPROVALS STARTING OWNER AIMER Architect BITI MAIN Address 406 STARTING Address 406 STARTING OWNER AIMER Architect BITI MAIN AACH Address 406 STARTING OWNER AIMER	MAKE TING N OFFI DIATI) CONSTRUCTION CANCE LN, SAND	INTERL CE BU ACCES ANS. NWITHOUTABL R SOU DERS, HA	DR AL BO SORY FOR 1209 TO	TERAL TE	MONS G AND BUSH KING	TO OCU AND DOCUMENT OF THE PROPERTY OF THE PRO	PP
	Permission is here approved plans or TO A EYIS AS AT MAIN SPECIAL APPROVALS STARTING Owner AIMER Architect BITT MAIN AFC.	MAKE TING N OFFI DIATI) CONSTRUCTION CANCE LN, SAND	INTERL CE BY ACCES ANS: NWITHOUT A BY CR SOIL	OR AL OR AL O'CT. SSORY GETY CO SSAN PR (223	TERA TERA TERA ALLOIN ESTA PAR PAR TIS PUNISH Ontractor S-2911 in	MONS G AND BLISH KIN G LOCATION	TO OCUL AND OTHER AND IMPRISON AND IMPRI	PER PORTER OF THE PORTER OF TH
	Permission is here approved plans or AMPIA SPECIAL APPROVALS STARTING OF ARCHITECTURE Enginess AMPIA Notify ACC Application mode Permit issued Address Approvals Architect Application mode	MAKE TING N OFFI DIANI) CONSTRUCTION CANCE LN, SAND	INTERL (OFFICE BY ACCES ANS. NWITHOUTABL R SOL DERS, HA BLDO 4-3	OR AL OR AL O'CT. SSORY GETY CO SSAN PR (223	TERA TERA TERA TERA TOTAL T	MIN THE CTOME TONS A MIN TONS BULLE BY FINE MIN THE WINTER	OCU AAD OCU AAD OCU AND MARISON COT COT COT COT COT COT COT C	PEROPERATE OF STATE O
	Permission is here approved plans or approved plans or EY/S AS AT MAIN SPECIAL APPROVALS STARTING OF STRUCK, Engineer AMERIC Address GOG Application mode Permit issued Addisonal Permits or Special Application Are Beginness for Special Application and Beginness for Special Application and Beginness for Special Application Are Beginness for Special Application and Beginness for Special Application and Beginness for Special Application and Beginness for Special Application Application and Beginness for Special Application Application and Beginness for Special Application and Beginness for Special Application and Beginness for Special Application Application and Beginness for Special Application and Begi	MAKE TING N OFFI DIAIL) CONSTRUCTION CANCE N, SAND	INTERL (OFFIE LCE BY ACCES ANS: NWITHOUT A BI R SOI DERS, HA BIDG 4-3 1072	OR AL OR AL OR AL O'CT., SORY GEORGIA STORY CLETY CO SSAN Ph (223 Ph (223 Ph (223 Ph (233 Ph (233	TERAN LOIN ESTA PAR SALE SALE SALE SALE SALE SALE SALE SALE	MIN THE CTOME TO ASS	OCU AND COT	PERODE PARAMENT PERODE AND A PEROD A PER
	Permission is here approved plans or approved plans or EY/S AS AT MAIN SPECIAL APPROVALS STARTING OF STRUCK, Engineer AMER Architect BUT MA Notify Afc. Address 400 c S. Application made Permit issued Additional Permits or Special Approvals Are Required For Special Permits or Special Approvals Are Required For Special Permits or Special Permits	MAKE TING N OFFI DIAIL) CONSTRUCTION CANCE N, SAND	INTERL OFFICE BY ACCES ANS: N WITHOUT A BY CR SON DERS, HA BIDG 4-3 1072 APPROVALOR PA	OR AL OR AL OR AL OR AL OR OR OR OR OR OR OR OR OR O	TERA	MIN THE CTORE TONS A ANT BLISH KING TO ABLE BY FINE MALE BY FINE MALE BY FINE MILLIANS COSE and the MILLIANS COSE and the MILLIANS COSE AND MILLIANS COSE AND MILLIANS COSE AND MILLIANS COSE MILLIANS COS	AND IMPRISON ACERS S William Permit Stations Company Stations	PERODE PARAMENT PERODE AND A PEROD A PER
	Permission is here approved plans or approved plans or EY/S AS AT MAIN SPECIAL APPROVALS STARTING OF THE STRUCK, Enginess Application made Permit issued Address UOG S Application made Permit issued Address Approvals Are Required For Special Approvals Are Required For Special Application of Special Applications of Special Appl	MAKE TING N OFFI DIALLI) PC CONSTRUCTION CANCE N, SAND H 105,0 20,0	INTERL COFFIE ACCES ACCES ANS: N WITHOUT A BILL R SOI DERS, HA 2-3 1072 APPROVALOR OO - PA	PROPERINTED SUPERINTED SUPERINTED TERATION PARIAMOE TERATION TERATION	TERAN ALLOIN ESTA PARISON ESTA ESTA PARISON ESTA ESTA PARISON ESTA ESTA ESTA ESTA ESTA ESTA ESTA ESTA	MIN THE CTORE TONS A ANT BLISH KING TO ABLE BY FINE MALE BY FINE MALE BY FINE MILLIANS COSE and the MILLIANS COSE and the MILLIANS COSE AND MILLIANS COSE AND MILLIANS COSE AND MILLIANS COSE MILLIANS COS	AND IMPRISON ACT STAND IMPRISON ACT STAND IMPRISON AND	PER PORTER OF THE PER PORTER O
	Permission is here approved plans or approved plans or EY/S AS AT MAIN SPECIAL APPROVALS STARTING OF THE STRUCK Engineer AMERICAN APPROVALS Architect BITT MAIN Notify AFC Additional Permits or Special Approvals Approval	MAKE TING N OFFI DIALID CONSTRUCTION CANCE N, SAND H 105,0 20,0	INTERL OFFICE BY ACCES ANS: N WITHOUT A BY CR SON DERS, HA BIDG 4-3 1072 APPROVALOR PA	PALOTING PERINTER SUPERINTER TERATIO RIVINGE ATLANCE TO TO THE	TERA TERA TERA TERA TERA TILOIN ESTA PAR TILOIN TILOI	MIDNAS G AND GBUSH KING TO ABLE BY FINE NAME 1 100 of the 100	AND IMPRISON ACT STAND IMPRISON ACT STAND IMPRISON AND	PERODE PEROD PERODE PER

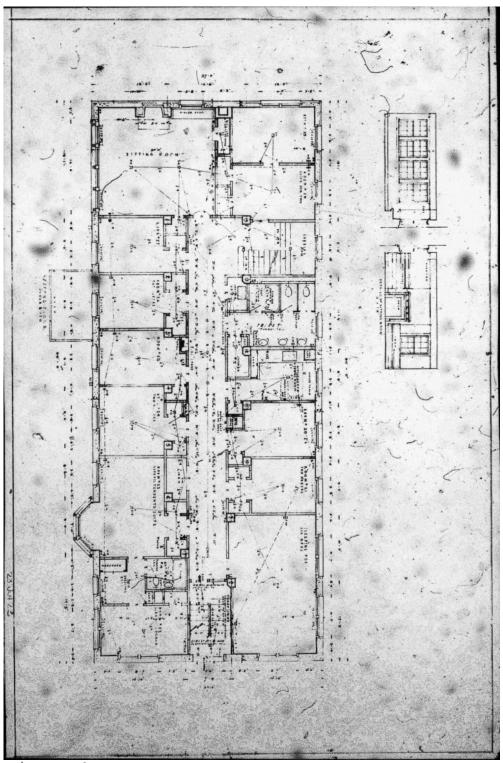
Original Plans - 1923



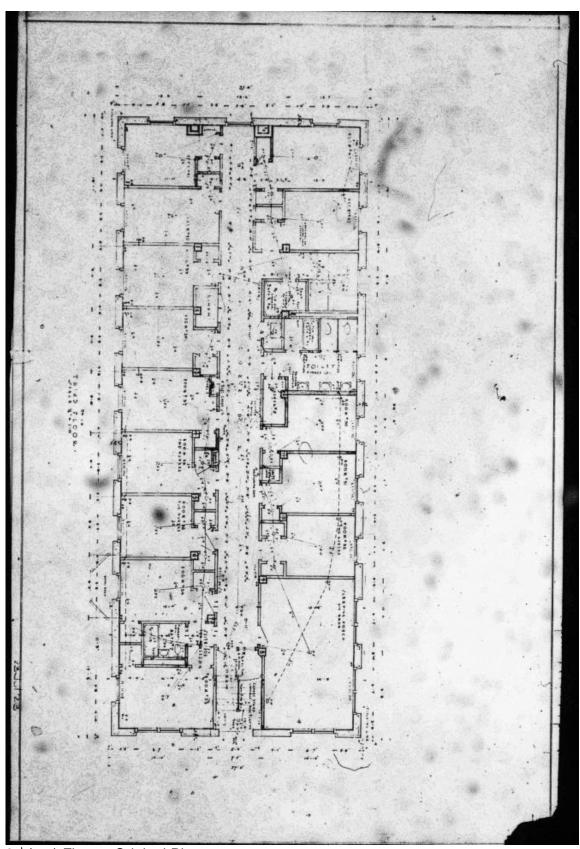
Basement Level – Original Plan



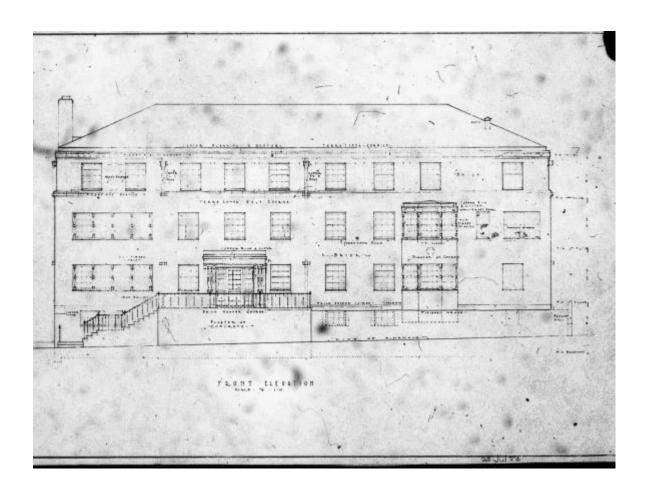
Main Floor – Original Plan

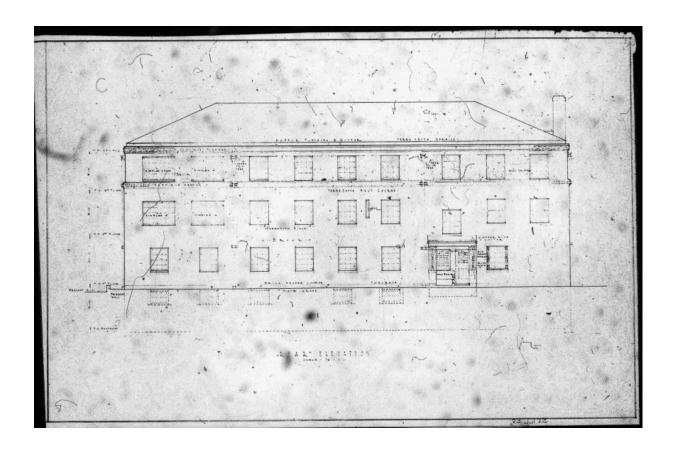


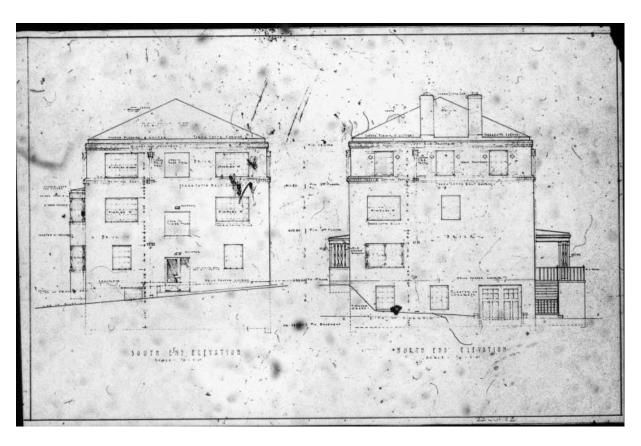
2nd Floor – Original Plan



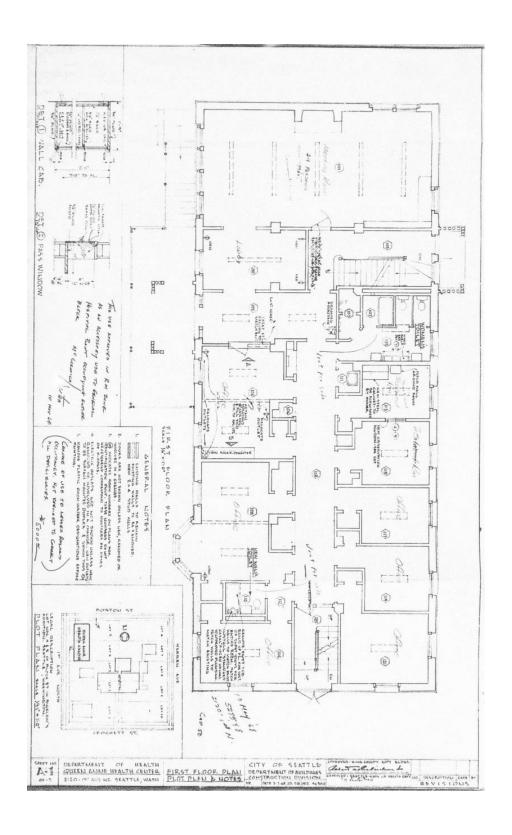
3rd (top) Floor – Original Plan

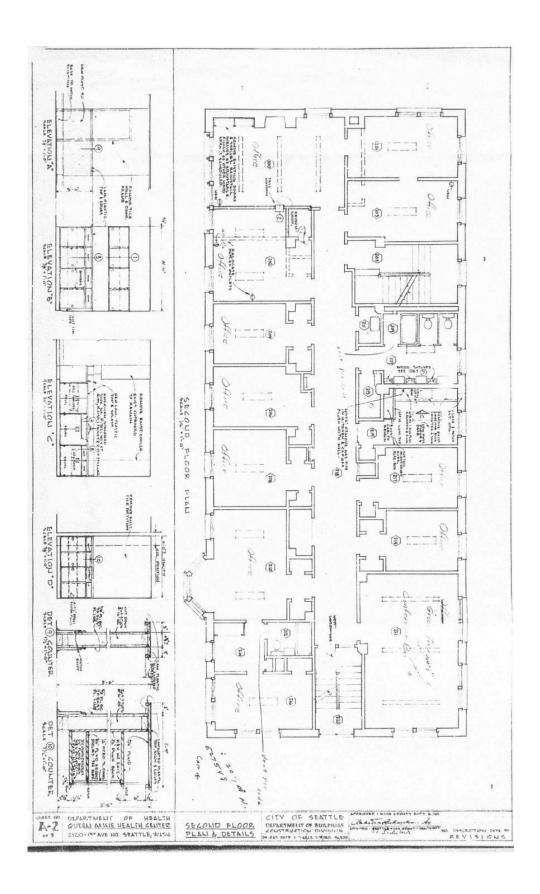


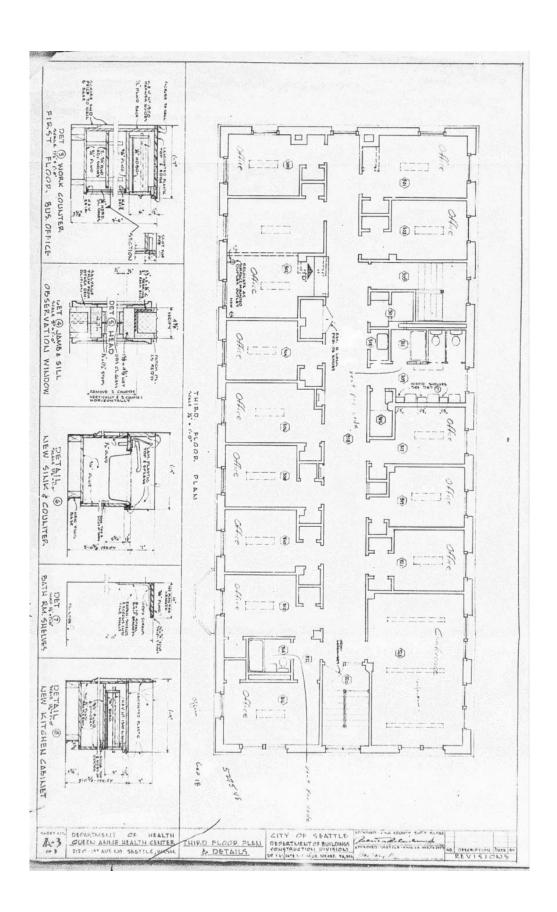




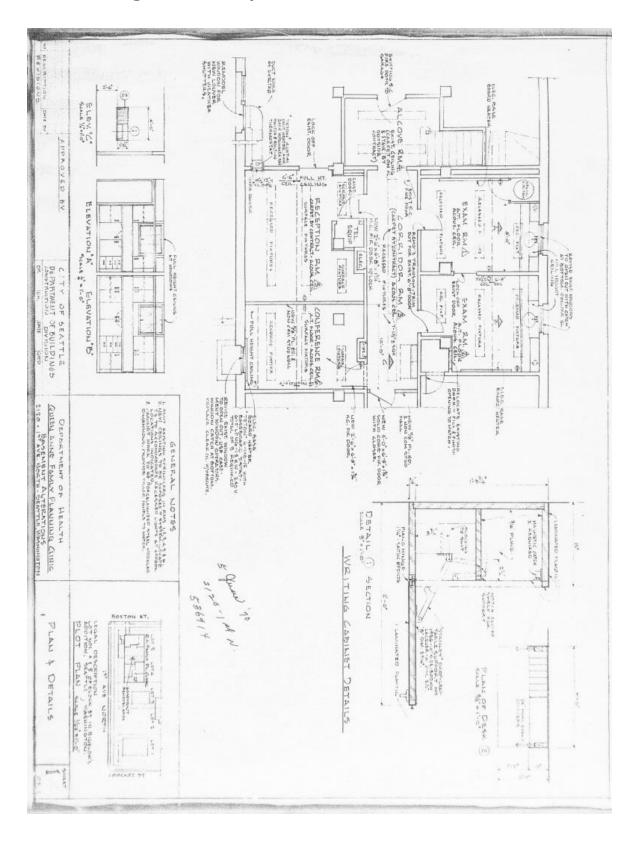
Remodeling Plans – Dept. of Health – 1968






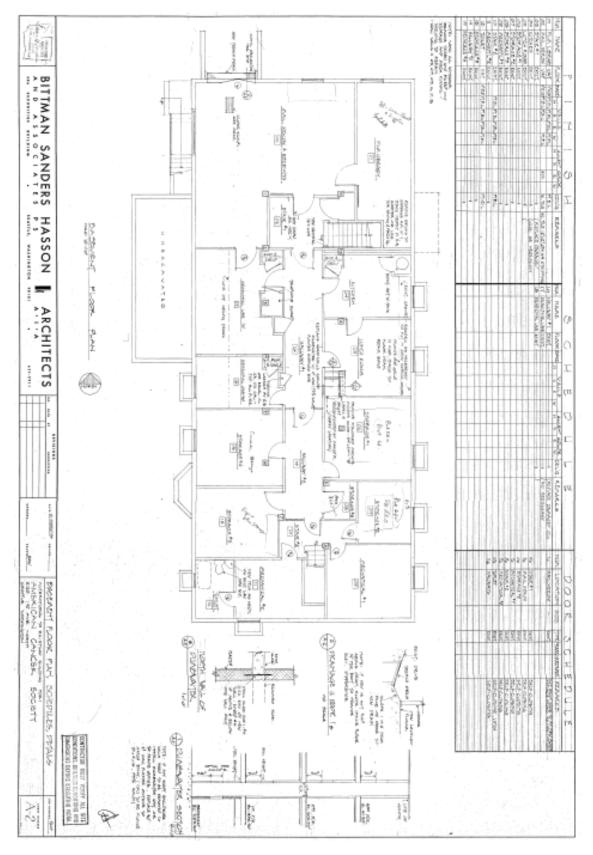



Remodeling Plans - Dept. of Health - 1970

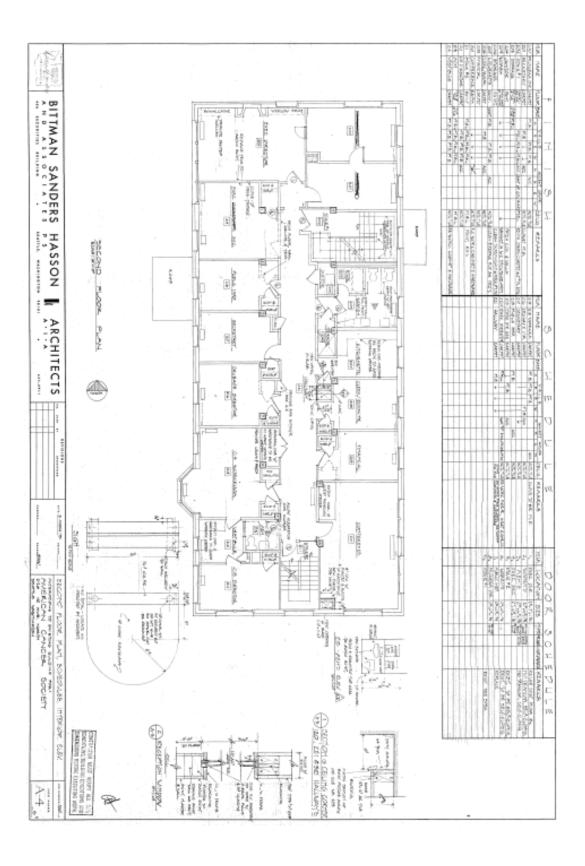



Remodeling Plans - 1978








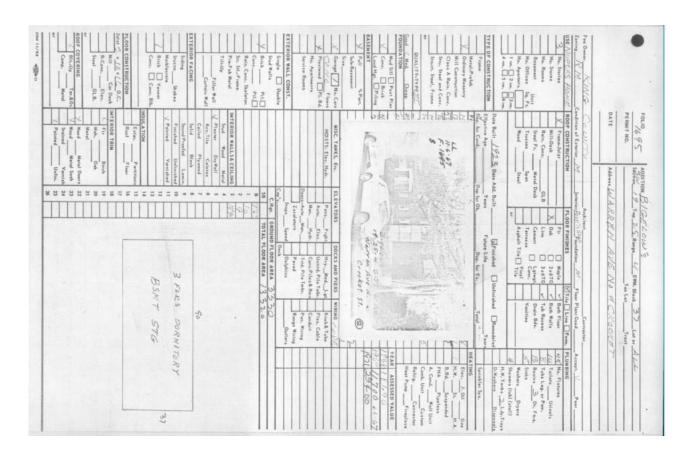




Assessor's Cards



	ADDITION BIGBLOW'S		NAME ORTHOPEDIC HOSPITAL
	ESCRIPTION TWP.	N. RANGE EWH B	BLOCK 37 CACTOR LOT NO. All
E CO.			
1			
	ADDRESS - PROPERTY		CONT. PURCHASER
	FEE OWNER ORTHO	pagie sto	CONTRACTOR
1/27/38 - 326180 B	BASEMENT 100%	STORE FRONTS	EXTRA FEATURES - NODE
\$	Concrete	None	EATRA FEATURES
6 BUILDING		110210	CONSTRUCTION - Solid- Good
HOSPITAL			MISCELLANEOUS
4-Stories			7 CONDITION: EXTERIOR GOOD INTERIOR GOOD FOUND GOOD
66 Rooms		Brick, Solid	8 MAIN SUPPORT COLUMN X FOOTING SPAN FT.
	FOUNDATION	Brick, Solid	9 FIRST FLOOR JOIST INCH CENTERS BRIDGED 10 BUILDING - Finished
	Concrete		
	Roof		YEAR BUILT 1910 REMODELED Floor Add. 1928 & Add 3
	Tar & Gravel		YEAR BUILT 1910 REMODELLO FLOOT AGG. 1928 & AGG. 1 EFFECTIVE AGE 26 YEARS FUTURE LIFE 34 YEARS DIMENSIONS See Plan x 185 443 Square Ft. AREA CUBIC Ft.
INTERIOR	on Slab		DIMENSIONS See Plan X 10 1 14 Square Ft. AREA CUBIC FT.
Plastered	- A 2		206363
	1 4 1 1		140 1-Sty Add.
FLOORS	14 1		IMPROVEMENT VALUE
Coment; Linol	eum Over		MAIN BUILDING \$ 40420.
FIRE PLACE	100	6	OTHER BUILDINGS S NONE
Non		CA STATE	TOTAL \$ 40420.
PLUMBING 77 F1	xtures-		Assessed Value 50% \$ 20210.
10 Tubs- Leg ; 39 Basins 17 Toilets; 11 Sinks			DATE /1938 LAND INFORMATION
TILE WORK	II SINKS	BIGELOW'S B- 3"	1. Size X
None		ORTHOPEDIS HOS	
			2. STREET - ROAD Yes-Paved
WIRING		N.W. COR: WARR	EN AVE. + CRACKETT ST. No Alley 3. SIDEWALK SOURCE
		THE REAL PROPERTY.	Concrete Sewer
HEATING			4. LANDSCAPING
Steam			Lawn & Shrubs; Cond.Good
ELEVATORS			5. TREND VALUES Static
1 - 4 Landings			6. Use
CEILING - HEIGHT			Pesidential
			7. District - Medium- Old
0			
	CONSTRUCTION FLO	on Roof Stv. D	DIMENSION AMEA VALUE
- The state of the			FLOOR PLAN
NONE			
C Owner C	ONTRACT PURCHASER D	ATE FILE NO.	PRICE MYGE GOAL
KING (V-53	
111100 0	0 2		






1967 Assessor's Photo - West (front) Façade.

PHOTOGRAPHS



Anna Herr Clise, Founder of Children's Orthopedic Hospital



Nurses Croquet - East Side of Subject Building - undated



East Side of Building – From the 1933 COH Annual Report




Original top-of-Queen Anne settlement, 1889 – See: Setting: Immediate Neighborhood and History above.

NEIGHBORHOOD CONTEXT PHOTOS



Neighborhood from East of Subject

(Subject is in center with Red Tile Roof.)



Neighborhood from South of Subject - (Subject has Red Tile Roof.)



(Subject has Red Tile Roof.) Neighborhood from West





Back Side of Safeway – Directly Across 1ST Ave N from Subject




1st Ave N - SW from Subject - SF Houses and Baptist Church



Homes South of the Subject lot across Crockett



Queen Anne Manor on North Side of Crockett St. – Subject and subject's parking lot can be seen on the left.



Queen Anne Manor on South Side of Boston St. - Subject is seen on the right.



Apartment Building Directly Across Boston St. - North from Subject



Commercial Buildings NW of Subject

PHOTOS OF SUBJECT - EXTERIOR



Front (West face) of Subject



North Side



South Side



Front Side (West face) - May 2008



Aerial - from East



Front Porch – Main Entry



Detail of Windows, facia and rain leader on front of Subject

PHOTOS OF SUBJECT - INTERIOR



Main entry interior – Front door.







Kitchen Finish – 2nd Floor – South





Storage Room in Basement



Boiler Room in Basement




Boiler Room in Basement



Boiler Room in Basement

APPENDIX A

Abraham Horace Albertson (Architect)



Portrait of Abraham H. Albertson, c. 1912; from the State of

Washington, Department of Archaeology and Historic Preservation

A.H. Albertson was born in Hope, New Jersey in 1872, and attended Columbia University, where he earned a Ph.B. in Architecture in 1895. He married Clare D. Fox in 1915. Albertson moved to Seattle in 1907, as an associate of the New York firm Howells and Stokes. During World War I, Albertson established an independent practice, A.H. Albertson and associates, which later became Albertson, Wilson and Richardson in 1924. After the end of World War I, Albertson also formed the partnership Howells and Albertson. Between 1939 and 1949, Albertson was also the architect for the Washington State office of the Federal Housing Authority. He was also a member of the Federal Fair Rentals Commission between 1917 and 1919, and the chairman of Seattle's Building Code Commission in the early 1920s. He was a member of the American Institute for Architects, and was made a fellow in 1934. He designed, among other buildings, Everett's City Hall, and the Medical Dental Building, the Montlake Bridge, the Northern Life building, St. Joseph Catholic Church, the Metropolitan Tract, and several buildings for the University of Washington in Seattle.

Professional History

Corporal, U.S. Army, New York State National Guard, 71st Infantry Regiment, Spanish-American War in Cuba, 1898; Albertson served with the New York soldiers assembled by Col. Theodore Roosevelt (1858-1919) who fought at the Battle of San Juan Hill and the Siege of Santiago, Cuba. Draftsman, Clinton and Russell, Architects, New York, NY, c. 1895-c. 1905; Albertson was an early employee of the architectural firm of Clinton and Russell that was founded in 1894. Supervising Architect, Howells and Stokes, Architects, New York, NY and Seattle, WA, 1907-1917; Partner, Howells and Albertson, Architects, Seattle, WA, 1920-1928; Principal, Abraham H. Albertson and Associates, Seattle, WA, 1929-1933; Partner, Albertson, [Joseph] Wilson and [Paul] Richardson, Architects, Seattle, WA, 1935-1937; Chief Architect/Supervisor, Federal Housing Authority, Washington State Office, Seattle, WA, 1939-1949. Albertson retired in 1949.

Professional Service

Member, American Institute of Architects (AIA), Washington Chapter, 1910-1911; National Director, AIA, the first Pacific Northwest architect to hold that title. Chairman, City of Seattle, Building Code Committee; Albertson authored the Seattle Tenement House Law. Director, Social Welfare League, Seattle, WA. Albertson was the Seattle representative of Howells and Stokes during planning and construction of the Metropolitan Tract, a large parcel of land in Downtown owned by the University of Washington. He supervised the construction of the White-Henry-Stuart Building, Cobb Building, Stimson Building and the Metropolitan Theatre. Member, Federal Fair Rental Committee, 1917-1919. Vice-chairman, State of WA, Emergency Public Works Board; Chairman, Bi-state Federal Historical Monuments Survey; WA State Architectural Advisor, Home Owners Loan Corporation; State of WA Chief Architect, Federal Housing Administration, c. 1938;

Professional Awards

In 1932-1933, Albertson was one of 321 WA residents (155 from Seattle) listed in "Who's Who in America." (See "New Who's Who Lists 155 Names of Seattle Folk," *Seattle Times*, 09/16/1932, p. 3.) Fellow, American Institute of Architects (FAIA), 1934, elected for Design and Service to the Institute.

Archives

The University of Washington (UW) Libraries, Special Collections Division, maintains the Abraham Horace Albertson Papers, 1908-1962. The UW Libraries Catalog indicated: "The Abraham Horace Albertson papers are comprised of correspondence, a notebook, and writings related to Albertson's professional activities as an architect, a member of various boards and commissions, and the architect for U.S. Federal Housing Administration in Washington State. Topics include architecture, design, urban planning, the Northern Life building, the Metropolitan Tract, Everett's City Hall, the Federal Housing Administration, the Home Owners' Loan Corporation, the regulation of building heights and skyscrapers, living and housing conditions in Seattle, and a camping trip. Correspondents include Edmond S. Meany, S. Edward Paschall, Margaret Bundy Callahan, B. Marcus Priteca. F.C. Staunton, John Mead Howell of Howell and Stokes, M.W. Bean, Ellis F. Lawrence and the American Institute of Architects. Access may be restricted." (See "Abraham Albertson," UW Libraries Catalog, < www.lib.washington.edu> Accessed 10/10/2014.)

Education

College

Ph.B. in Architecture, Columbia University, New York, NY, 1895.

Personal

Relocation

Born in New Jersey, Albertson lived in Hackettstown, NJ, in 1880. He moved to New York, NY, to attend Columbia University and subsequently lived in that city for approximately 10 years. His time in New York was broken by his service in Cuba during the Spanish-American War. He moved to Duluth, MN, in 1905, and thence to Seattle, WA, in 1907, acting as the Supervising Architect of Howells and Stokes's Seattle, WA, Office. In Seattle, Albertson supervised the design and construction of Howells and Stokes buildings within the Metropolitan Tract of Downtown Seattle, one of the large ensembles of office buildings planned in the US at the time. In 1930, Albertson and his wife lived in a house that he owned at 508 34th Avenue in Seattle.

At the end of his life, he resided at 508 34th Avenue in Seattle. He passed away following a two-week illness in 1964. At his death, no public services were held at Richardson's request.

Parents

Both of A.H. Albertson's parents were born in NJ. Edward Horace Albertson was a retail grocer, born 12/1840. His mother, was Victoria Newman Albertson, was born c. 1841. According to the U.S. Census of 1880, A.H. had one brother, Charles, born c. 1869 in NJ. In 1910, his parents lived in Bangor, PA.

Spouse

A.H. Albertson married Clare D. Fox (born c. 1872 in IL-died 04/14/1946 in Seattle, WA) on 02/06/1915 in Kitsap County, WA; her father came from NY, her mother, IL. Both A.H. and Clare married late in life, he at 42, she, 43. Months after Clare's death, he married again on 11/26/1946 to Elizabeth G. Henry in Seattle.

Biographical Notes

At Columbia University, Albertson belonged to the Phi Kappa Psi Fraternity.

Albertson once sailed alone from Bremen, Germany on 08/30/1913, bound for New York. Member, Pacific Northwest Academy of Arts; Member, Downtown Rotary Club, Seattle, WA; Member, Washington Athletic Club (WAC), Seattle, WA.

Associated with the firms:

Albertson, Abraham H., and Associates, Architects; Albertson, Wilson and Richardson, Architects; Howells and Albertson, Architects; Howells and Stokes, Architects

PHOTOS OF BUILDINGS DESIGNED BY A.H. ALBERTSON:



The Cobb Building 1301 4th Avenue, Seattle, Washington,




Seattle Tower (Northern Life building) (Abraham Albertson with Joseph Wilson and Paul Richardson, 1929), Seattle, 1930s



Downtown Seattle YMCA (1929-31)



St. Anne's Convent, Queen Anne Hill



Cornish School, Seattle



HISTORIC STUART-BALCOM HOUSE - 619 W. Comstock Street (a designated landmark)



Exterior photo of the Arena Building, Seattle, WA, c. 1930; from the University of Washington Libraries, Special Collections Division



St Joseph School, Seattle