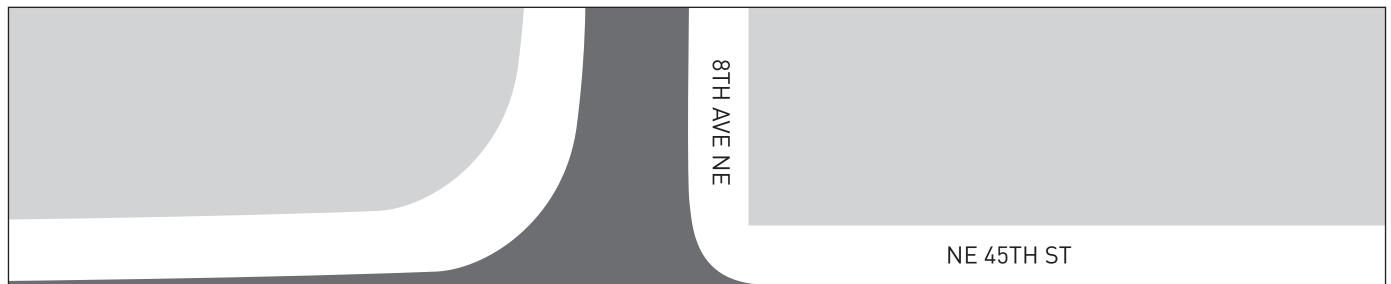


Route 44 U-District Segment, NE 45th St and • • 8th Ave NE

Concept benefits: This concept will provide safer passage for people walking across NE 45th St.

This concept will:

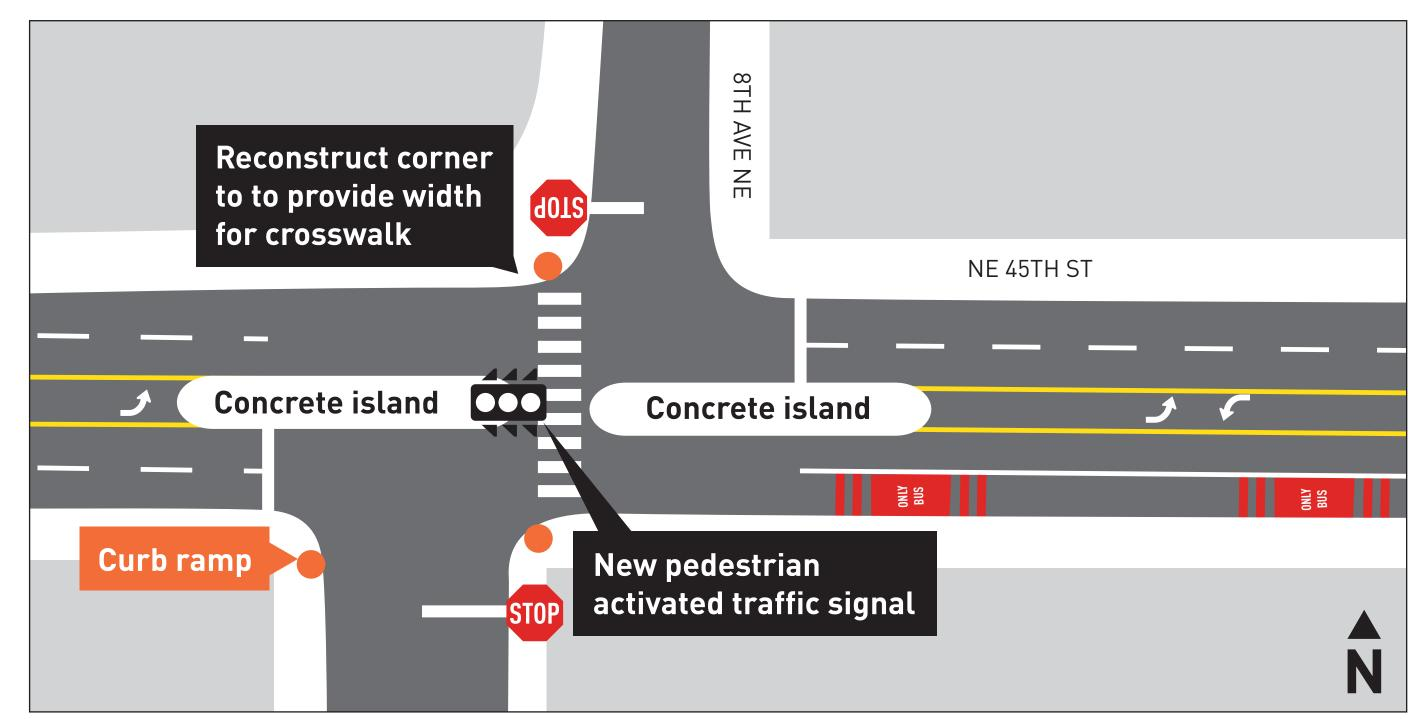
Before



- Add pedestrian crosswalk across NE 45th St
- Add traffic signal on NE 45th St
- Add concrete island on NE 45th St to restrict left turns for all legs of the 8th Ave NE intersection
- Reconstruct the NW corner of NE 45th St/ 8th Ave NE to provide curbspace for the new crosswalk
- Construct new curb ramps

5 Ν

After







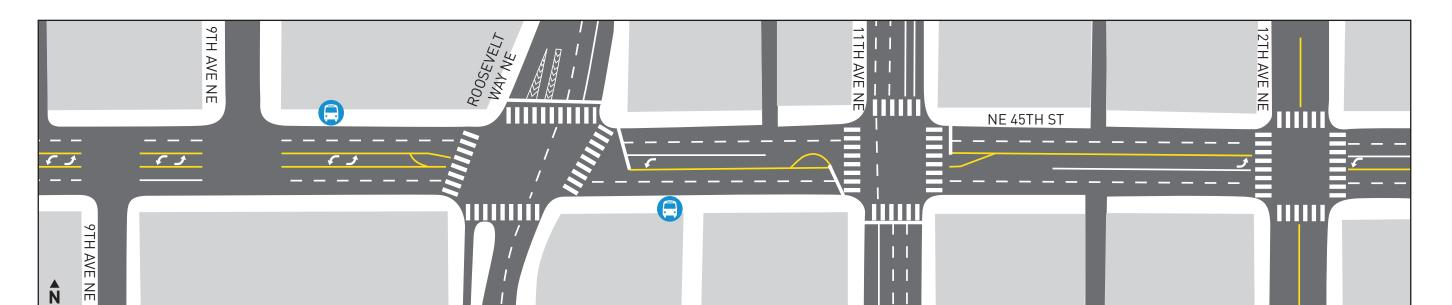




Route 44 U-District Segment, NE 45th St at Objective of the second sec

Concept benefits: Dedicated eastbound bus lane on NE 45th St will allow buses to move more efficiently through this congested area.

Before

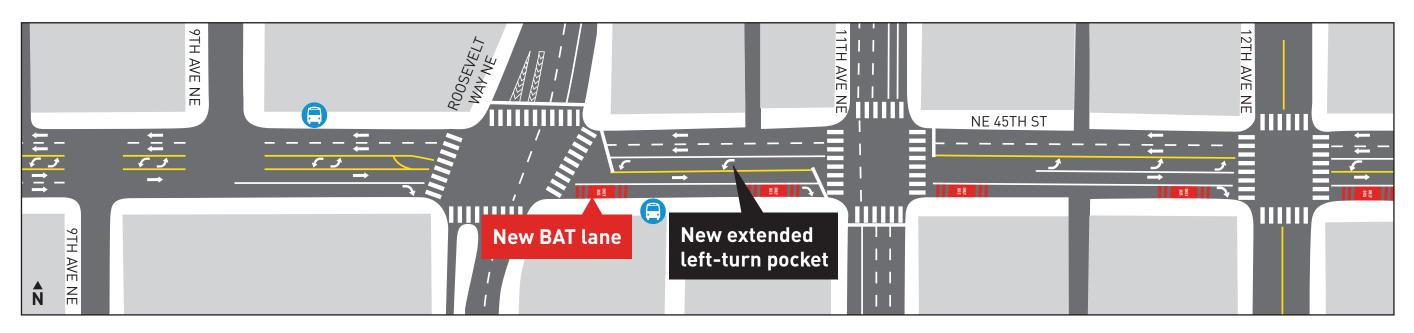


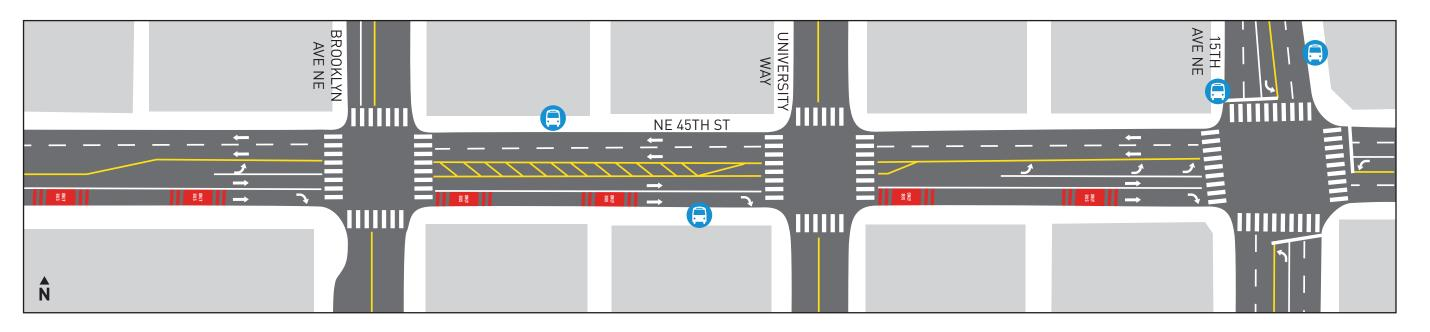
This concept will:

- Create an eastbound bus only lane installed between Roosevelt Way NE and 15th Ave NE
- Remove one eastbound general-purpose lane
- Extend westbound left turn pocket for **Roosevelt Way NE** farther east

0 NE 45TH ST N

After





Seattle Department of Transportation



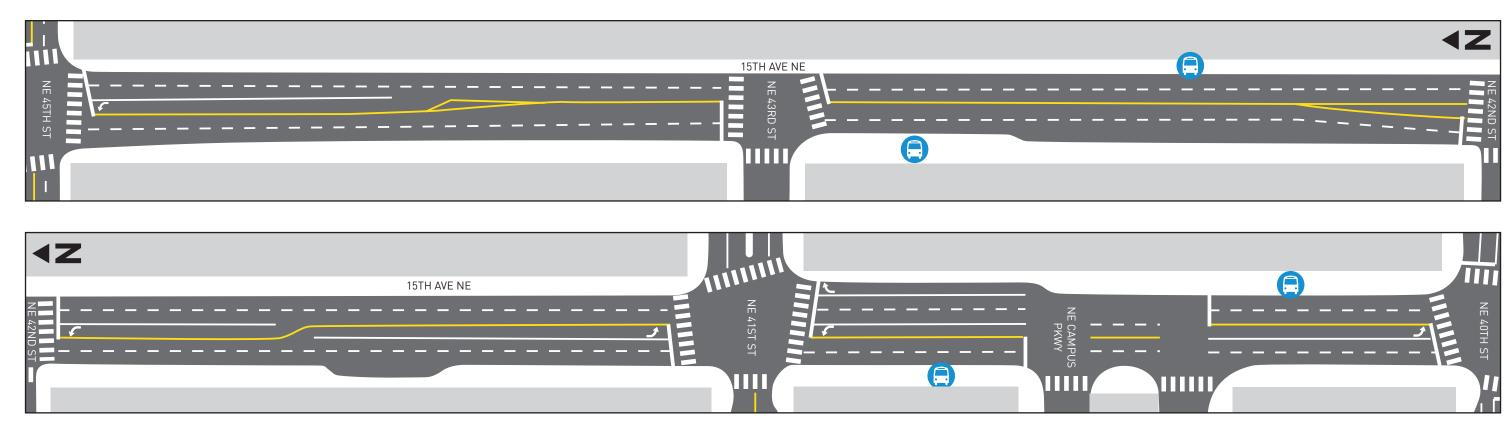




Route 44U-District Segment, 15th Ave NE atImage: State of the stat

Concept benefits: Dedicated bus lanes will be added in the northbound and southbound directions between NE 45th St and

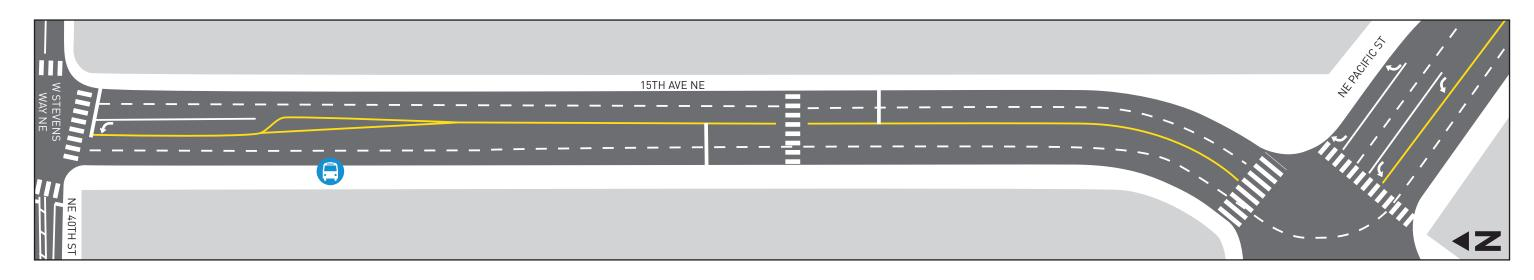
Before



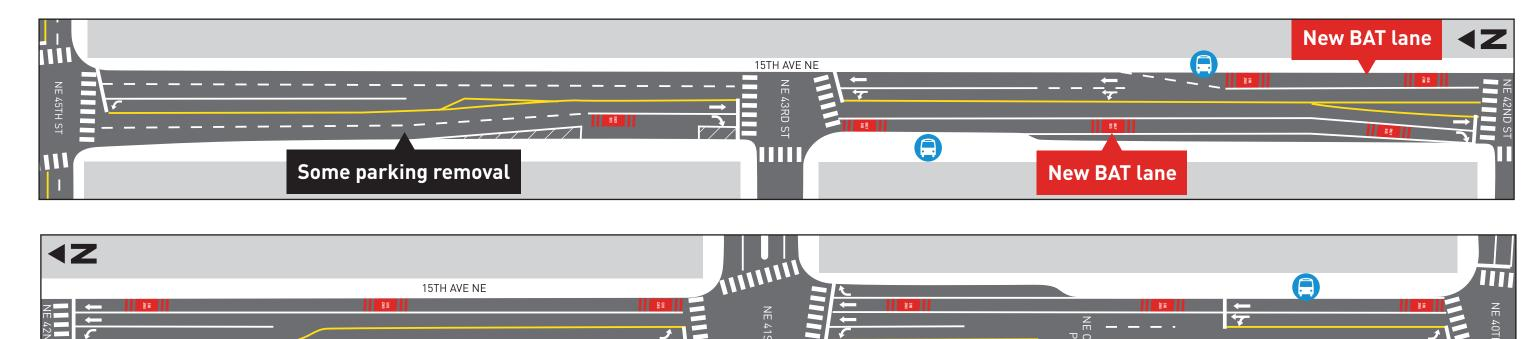
NE Pacific St.

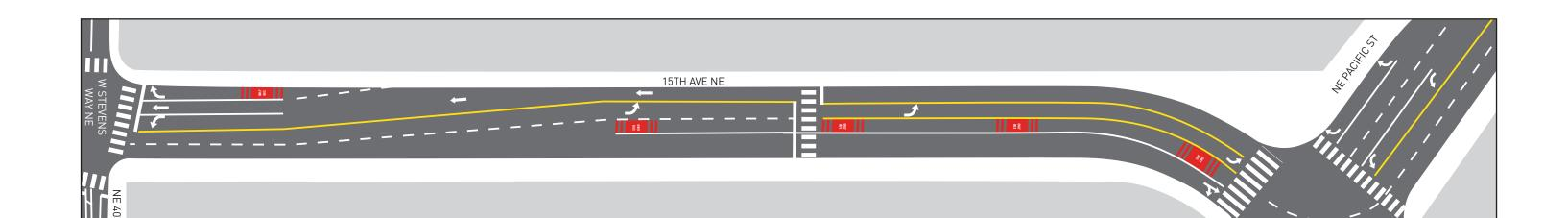
This concept will:

- Create a southbound bus only lane from NE 45th St to NE Pacific St
- Create a northbound bus only lane from NE Pacific St to just south of NE 43rd St
- Require trolley overhead wire modifications



After





Concept update: The BAT lane between NE 43rd St and NE 45th St will be peak hour only rather than 24/7 to maintain the load zone just south of NE 45th St. From outreach it was determined that the load zone was needed at its current location.







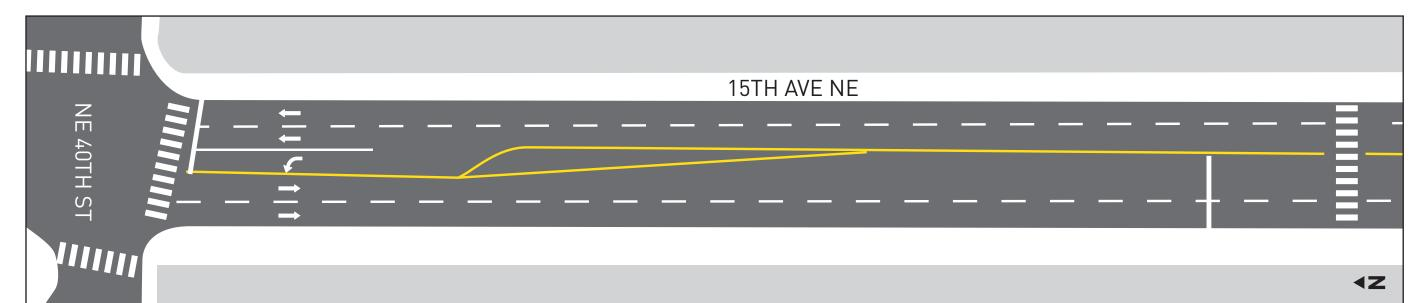


Route 44U-District Segment,Image: State of the state

Concept benefits:

This concept will provide a dedicated lane for southbound buses to turn left onto NE Pacific St, improving their efficiency traveling through the

Before

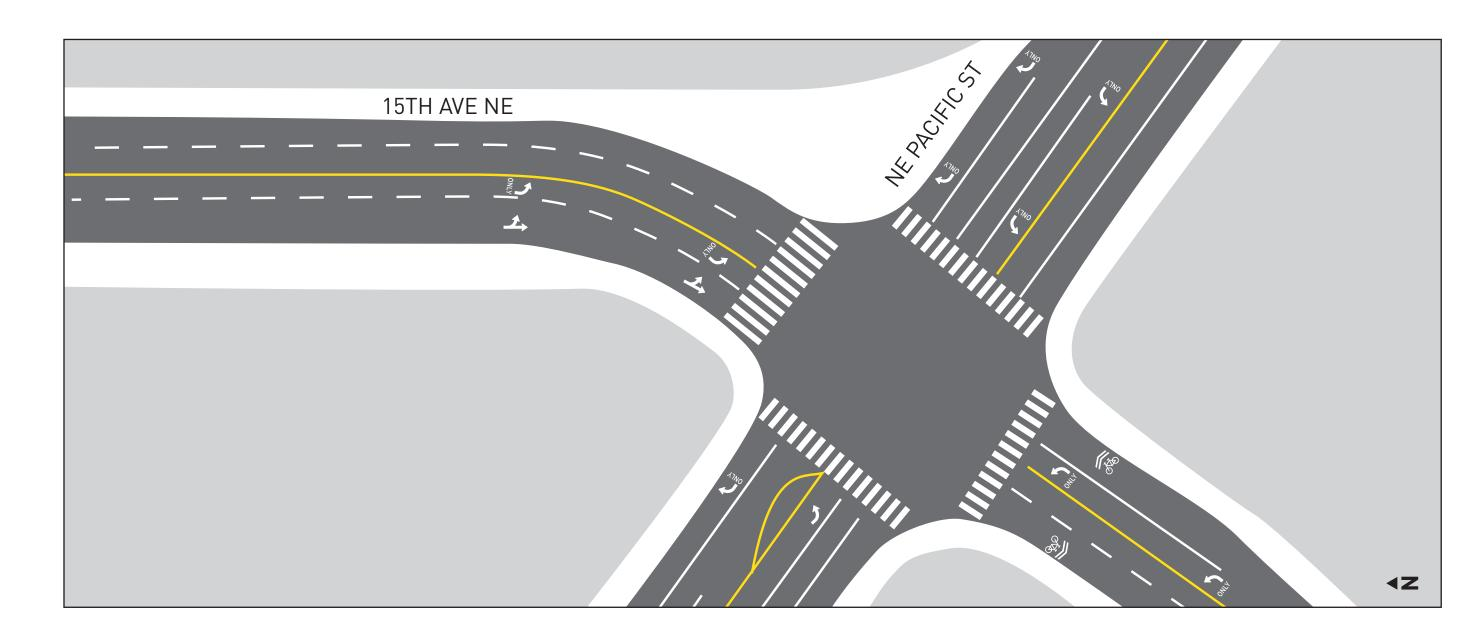


intersection.

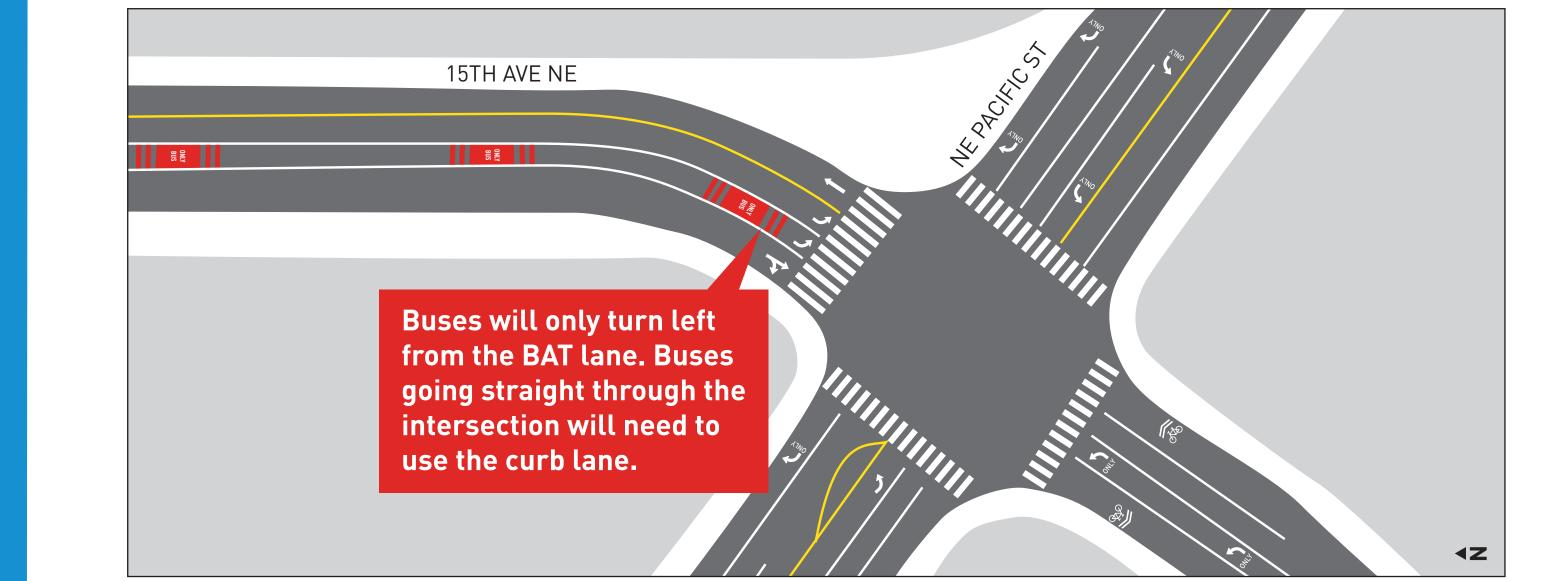
This concept will:

- Add a bus only lane southbound through intersection at NE Pacific St
- Reduce 15th Ave NE northbound from 2 lanes to 1 lane north of NE Pacific St
- Require trolley overhead wire modifications

Concept update: In September 2021, King County Metro will add a bus stop on 15th Ave NE just south of the NE Pacific St intersection. The bus lane will be used by buses turning left onto Pacific St. Buses traveling south on 15th Ave past Pacific St 15th will travel in the curb lane on 15th Ave as they approach Pacific St.



After









<Z