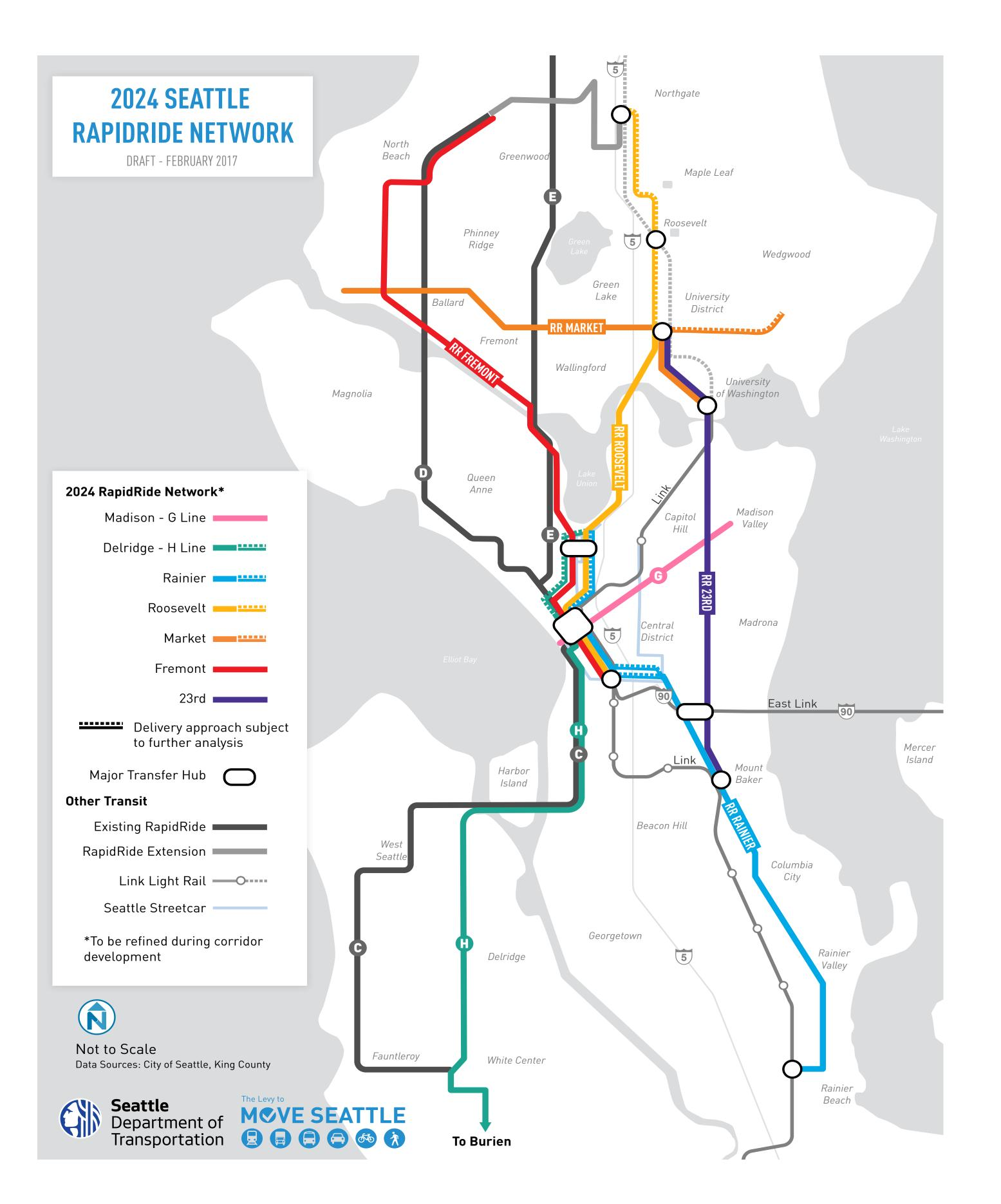
### SEATTLE RAPIDRIDE EXPANSION PROGRAM

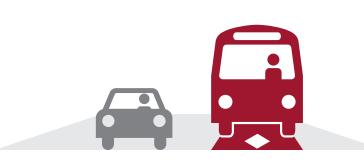
We're delivering 7 new RapidRide corridors by 2024 to advance the Levy to Move Seattle's promise of 72% of residents having 10-minute or better transit service within a 10-minute walk from their home.



#### RAPIDRIDE KEY FEATURES

#### **DEDICATED BUS LANES**

Bus-only lanes separate buses from traffic, increasing speed and reliability.



#### SPECIALIZED BUSES

RapidRide buses offer more capacity and lower floors for easier loading and unloading.



#### **ENHANCED BUS STOPS**

RapidRide stations include realtime arrival information, larger shelters, lighting, and other

#### OFF-BOARD FARE COLLECTION

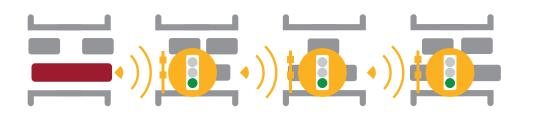
Off-board fare collection helps buses move faster as riders can pay fares without waiting in line.



#### **SMART SIGNALS**

amenities.

Transit signal priority extends or activates green lights to reduce waiting times for buses at signals.



#### **BIKE AND PEDESTRIAN CONNECTIONS TO TRANSIT**

Improvements to crossings, neighborhood greenways, and bike lanes will help people get to new RapidRide lines.

#### LINE OPENING PRELIMINARY TIMELINE

2019	2020	2021	2022	2023	2024
<b>G Line</b> Downtown Seattle to First Hill to Madison Valley	H Line Downtown Seattle to Delridge to Burien	Roosevelt Downtown Seattle to Eastlake to Roosevelt	Market Ballard to Wallingford to U-District	Fremont Downtown Seattle to Fremont/Ballard to Northgate	23rd Mt Baker to Central Area to U-District
		Rainier Downtown Seattle to Mt Baker to Rainier Beach			



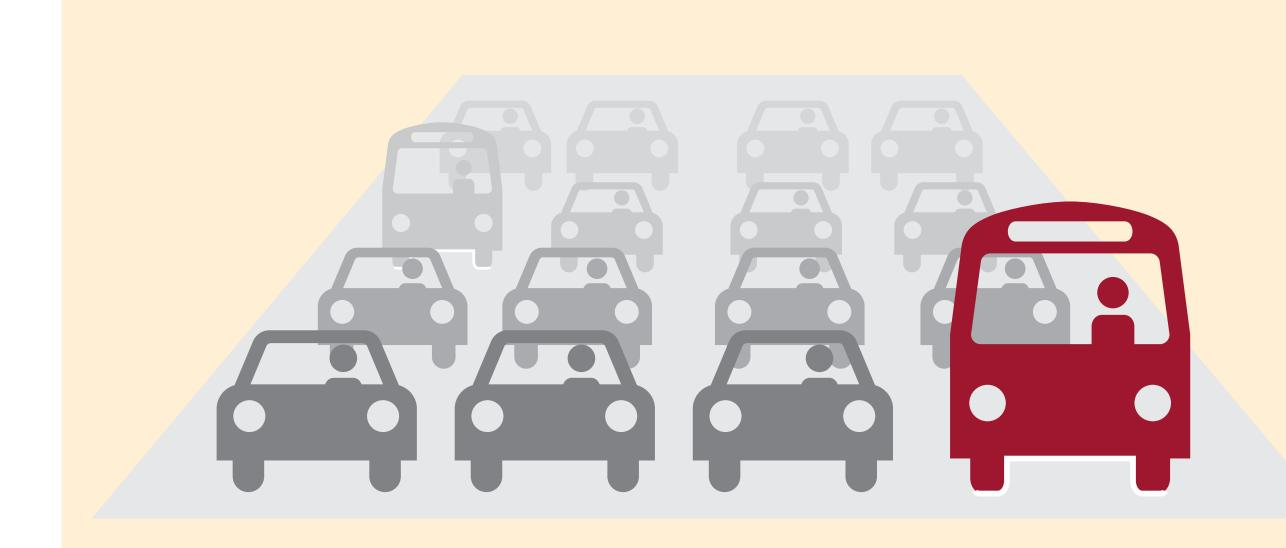




# WHAT WE CONSIDER WHEN DESIGNING OPTIONS

#### TRAFFIC FLOW IMPROVEMENTS

We'll take a close look at pinch points and bottle necks to help find solutions for better flowing traffic and transit mobility.



#### **BUS STOP SPACING**

Our goal is to improve access to transit and keep buses moving. We'll start by measuring the distance between stops and learning where riders are going to and coming from. We'll also talk to bus riders about ways to improve bus efficiency while keeping access to stops like they have today.





#### **SAFETY CONCERNS**

We'll review existing corridor conditions to find improved tools to promote pedestrian and bicycle safety.



# MAJOR DESTINATIONS Transit connects people to home, work, and other places. Working with the community, we'll determine the major destinations in the corridor and ensure there are reliable options to get there.

## RECOMMENDATIONS FROM KING COUNTY METRO AND CITY OF SEATTLE

We'll consider recommendations developed by Seattle and King County Metro to help balance the needs of people who walk, bike, ride transit, drive, and deliver merchandise.









### RAINIER AVE S TRAFFIC DATA

