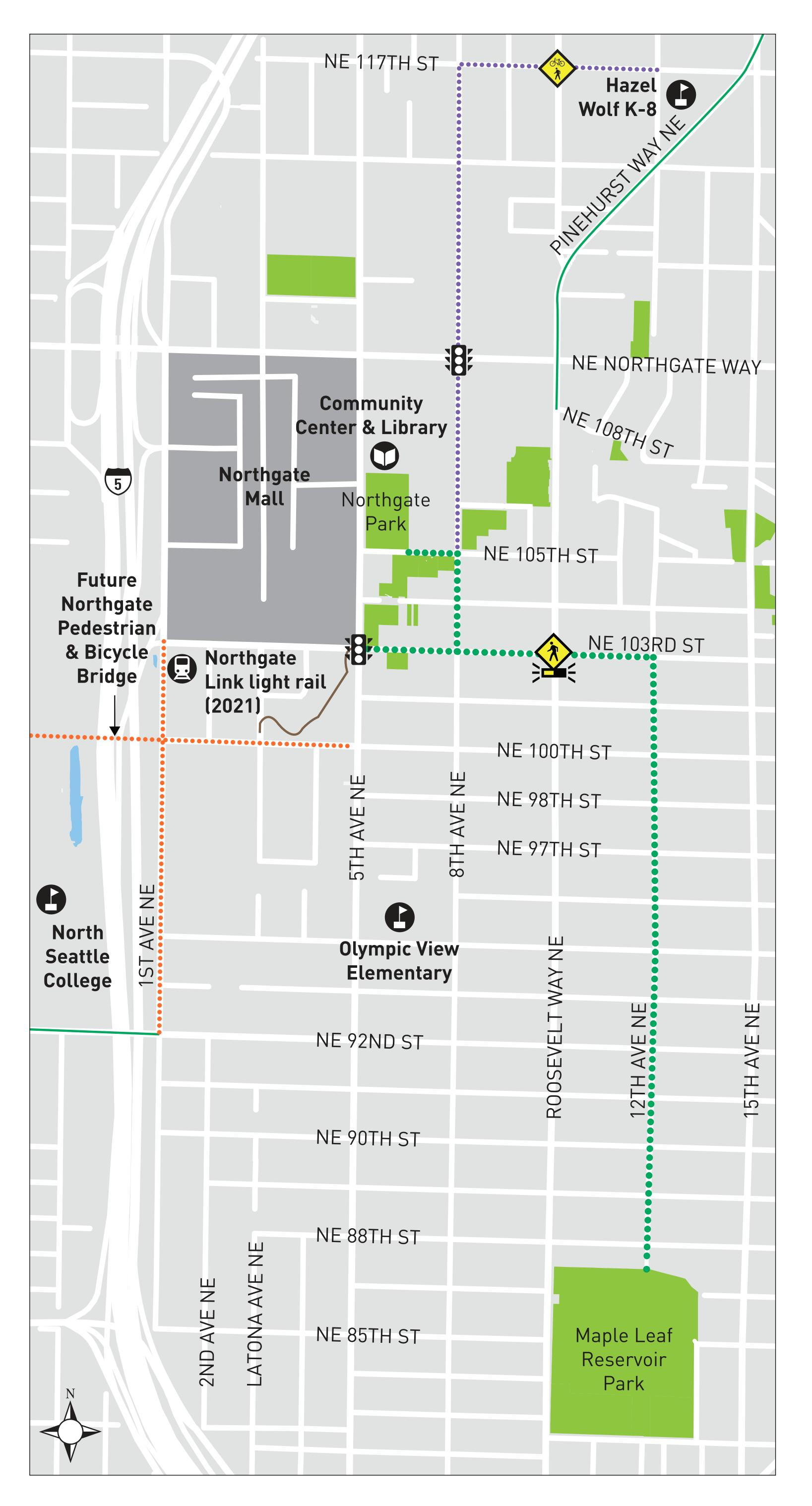
# NORTHGATE NEIGHBORHOOD GREENWAY MOST PROMISING ROUTE



#### **LEGEND**

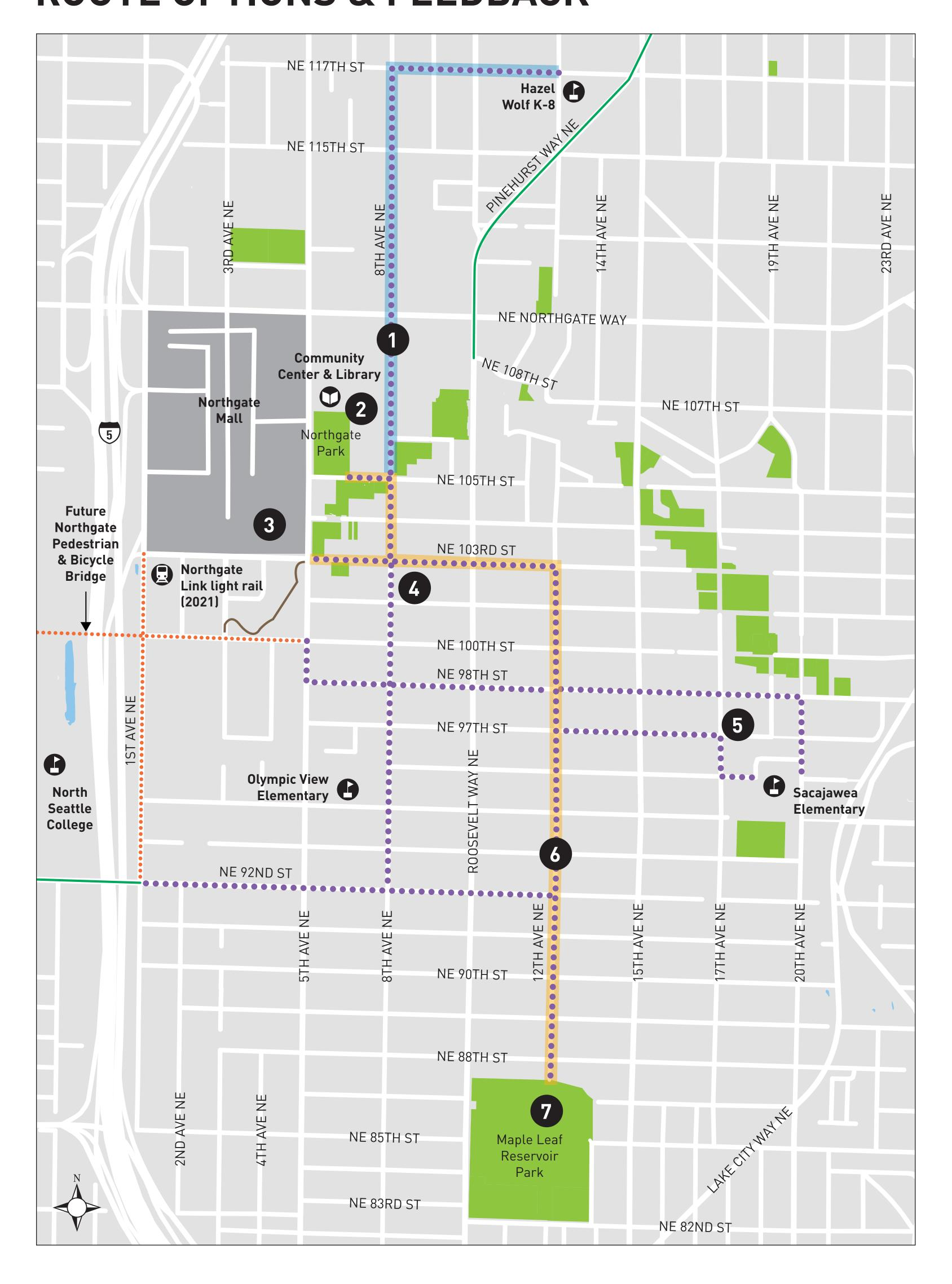
- ••••• Most promising route
- ••••• Most promising route Phase 2
- Existing family-friendly route\*
- \*\*\*\*\*\*\* Future family-friendly route\*
- —— Seattle Public Utilities open space
- Existing crossing signal to be improved
- Proposed crossing improvement
- Proposed flashing beacon

\*Family-friendly routes include off-street trails, protected bike lanes, and neighborhood greenways



### WHAT WE HEARD

#### **ROUTE OPTIONS & FEEDBACK**



#### **LEGEND**

- ••••• Presented Route Options
- —— Seattle Public Utilities Open Space
- Existing Family-Friendly Route
- ••••• Future Family-Friendly Route
- Most Promising Route
- Most Promising Route Phase 2

\*Family-friendly routes include off-street trails, protected bike lanes, and neighborhood greenways

- New link: Extend route into Pinehurst along 8th Ave NE
- Popular destination: Northgate Community Center & Library (64%, #3)
- Popular destination: Northgate Mall (76%, #1)
- Popular route: NE 103rd St (45%)
- Avoid hills: NE 97th St and NE 98th St are too steep for people walking and biking
- Popular route: Flatter grades make

  12th Ave NE a comfortable connector route
- Popular Destination: Maple Leaf Reservoir Park (68%, #2)

#### **Comment Summary:**

- Build more sidewalks and crosswalks to improve pedestrian safety, especially for students (38%)
- Install traffic calming improvements, including speed humps (17%)
- Build a greenway that connects to existing bike facilities (14%)

#### **Walk Route Priorities:**

- Highest-quality pedestrian facilities (#1)
- Safest crossings of busy streets (#2)
- Least amount of car and truck traffic (#3)

#### **Bike Route Priorities:**

- Least amount of car and truck traffic (#1)
- Highest-quality bike facilities (#2)
- Safest crossings of busy streets (#3)

WHAT'D WE MISS? LET US KNOW.



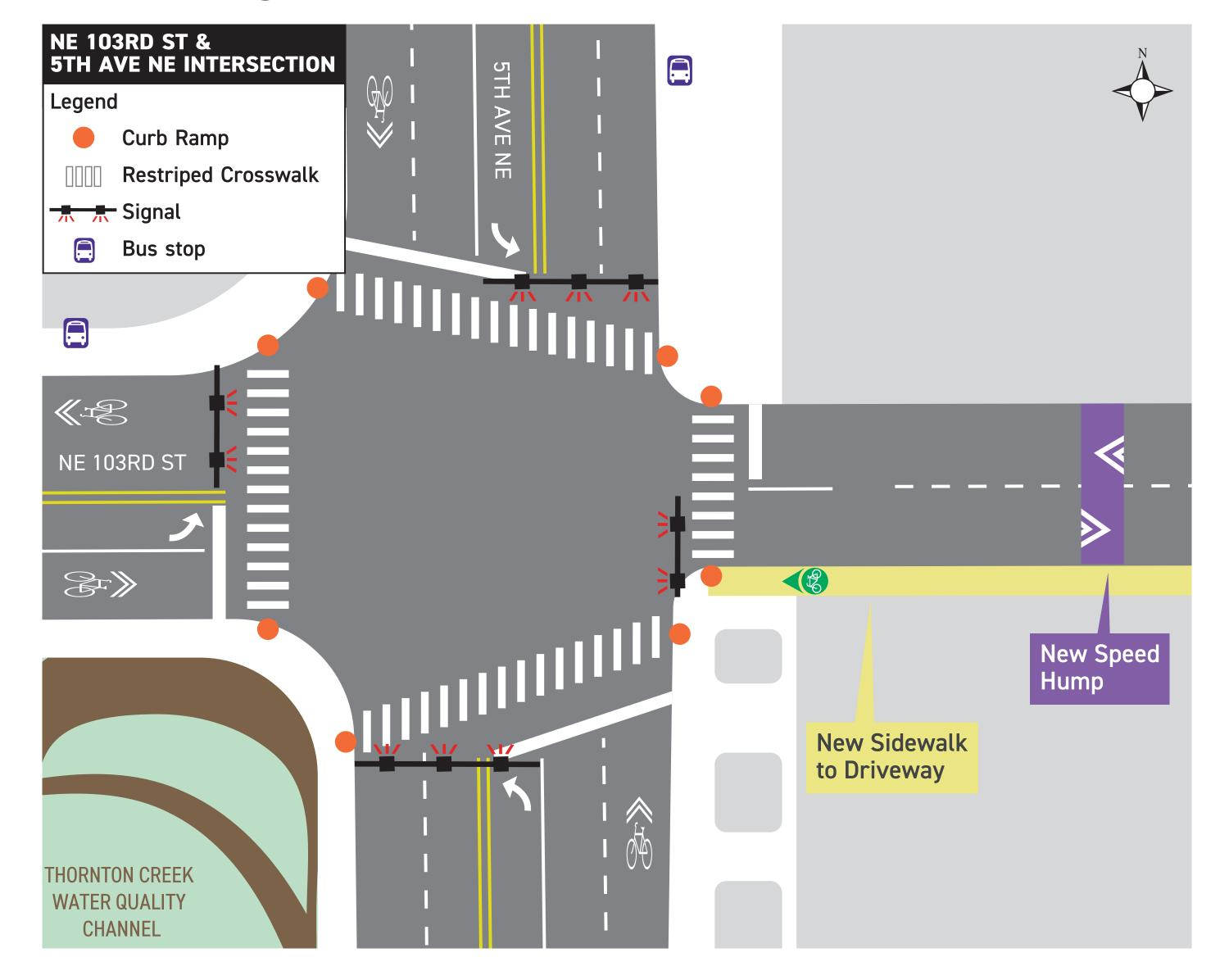


# MOST PROMISING ROUTE CROSSING TREATMENTS

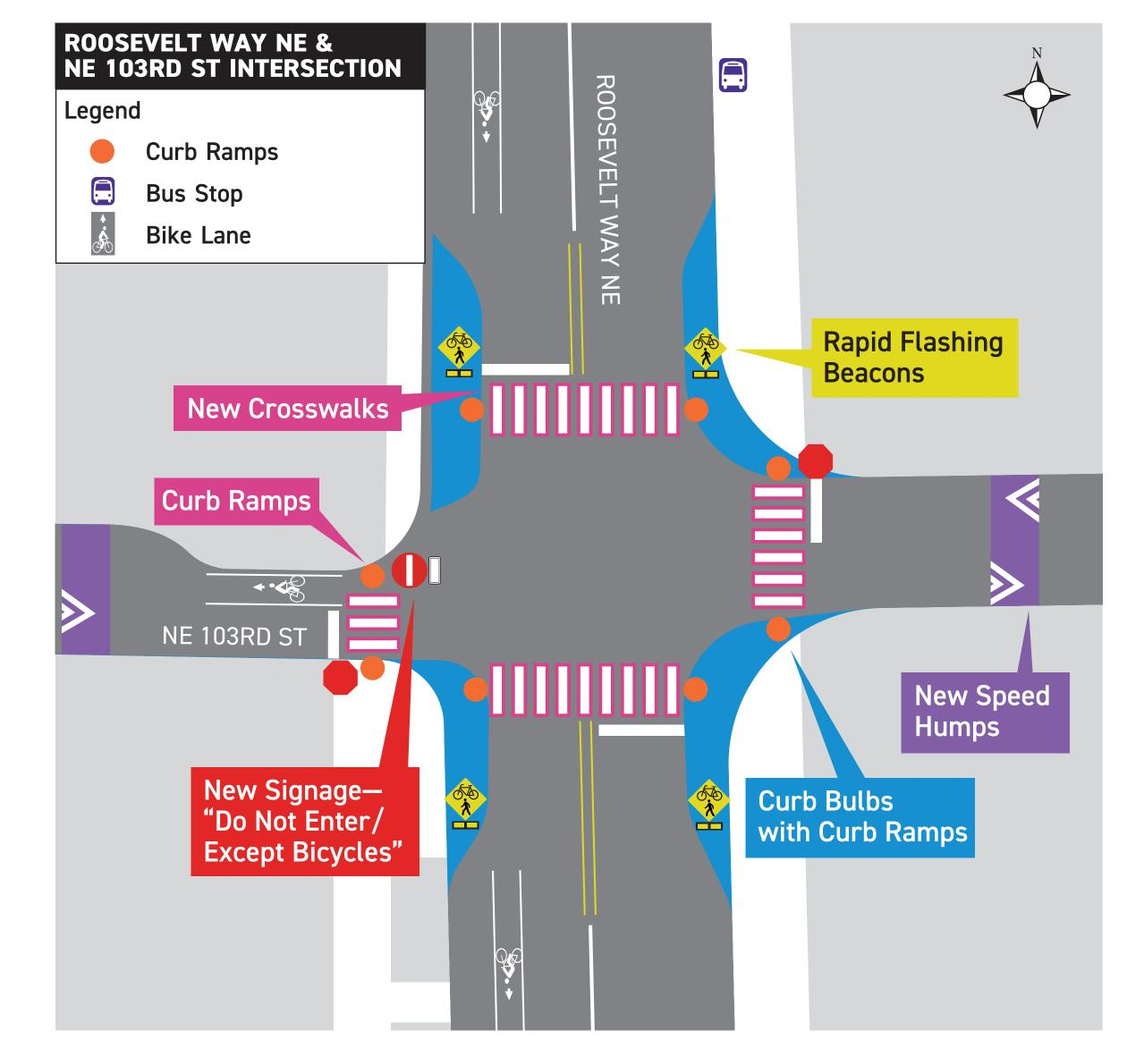
#### 5th Ave NE & NE 103rd St Crossing Treatment



#### 5th Ave NE & NE 103rd St Crossing Treatment



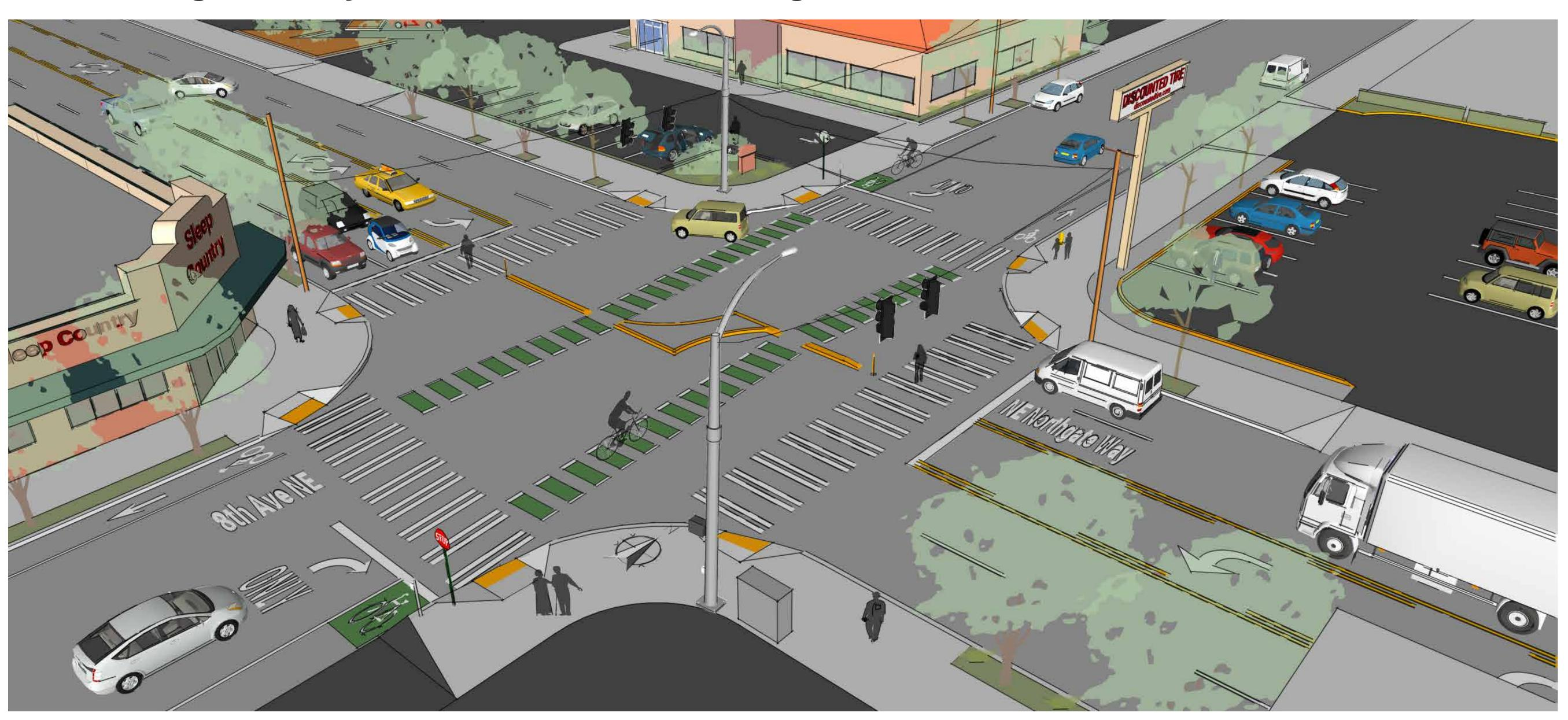
#### Roosevelt Way NE & NE 103rd St Crossing Treatment



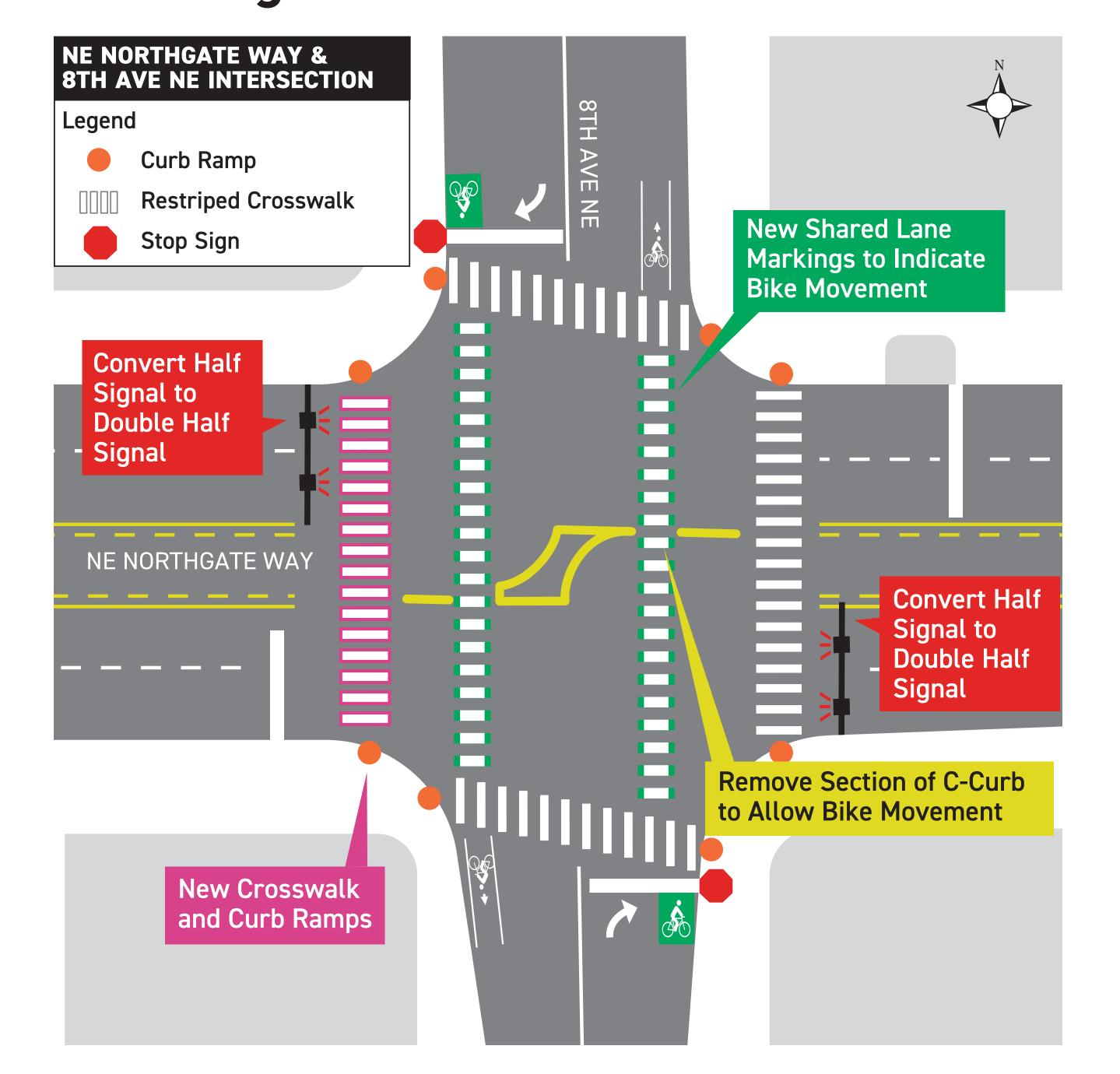


# MOST PROMISING ROUTE PHASE 2 CROSSING TREATMENTS

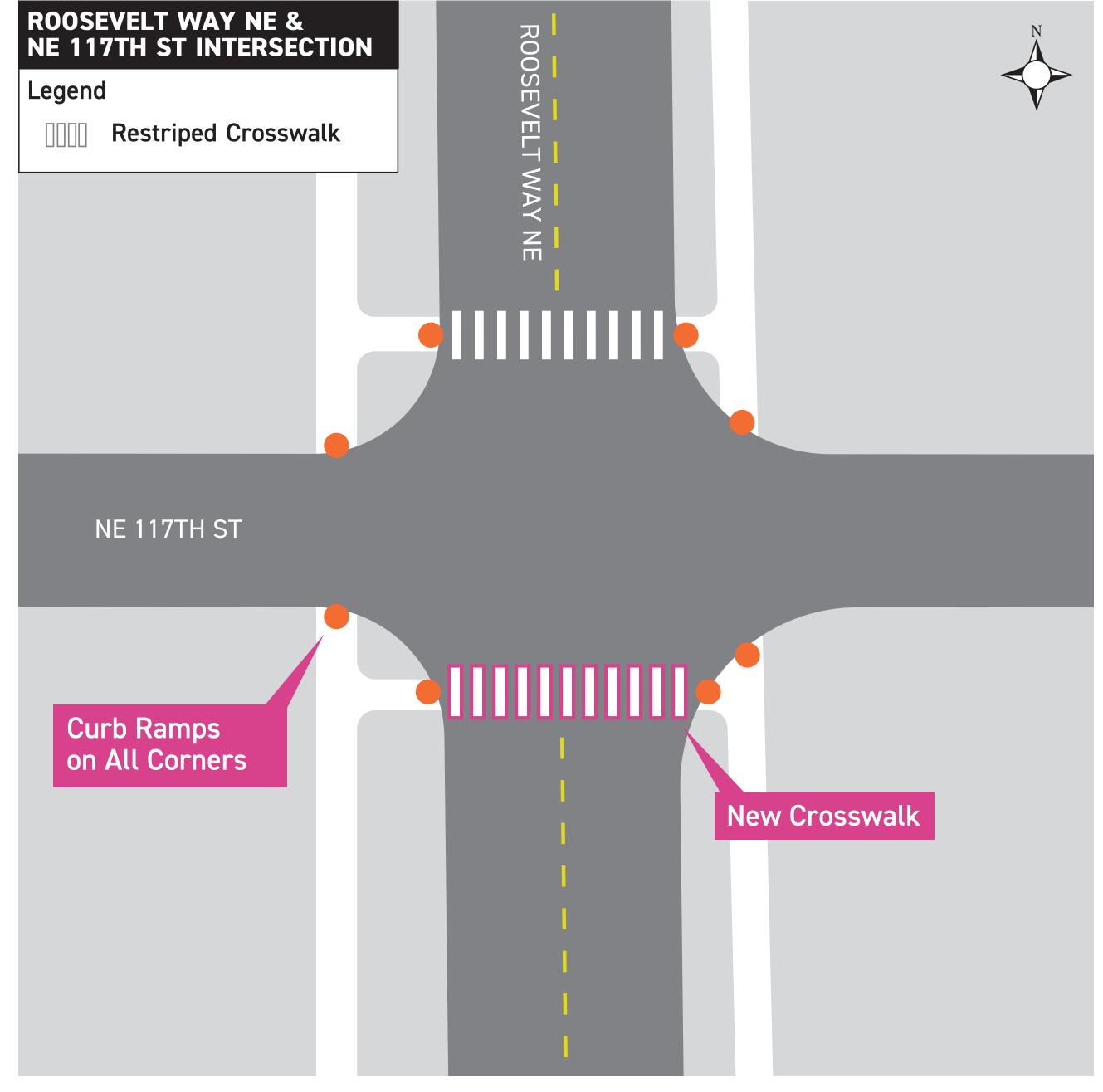
#### NE Northgate Way & 8th Ave NE Crossing Treatment



## NE Northgate Way & 8th Ave NE Crossing Treatment



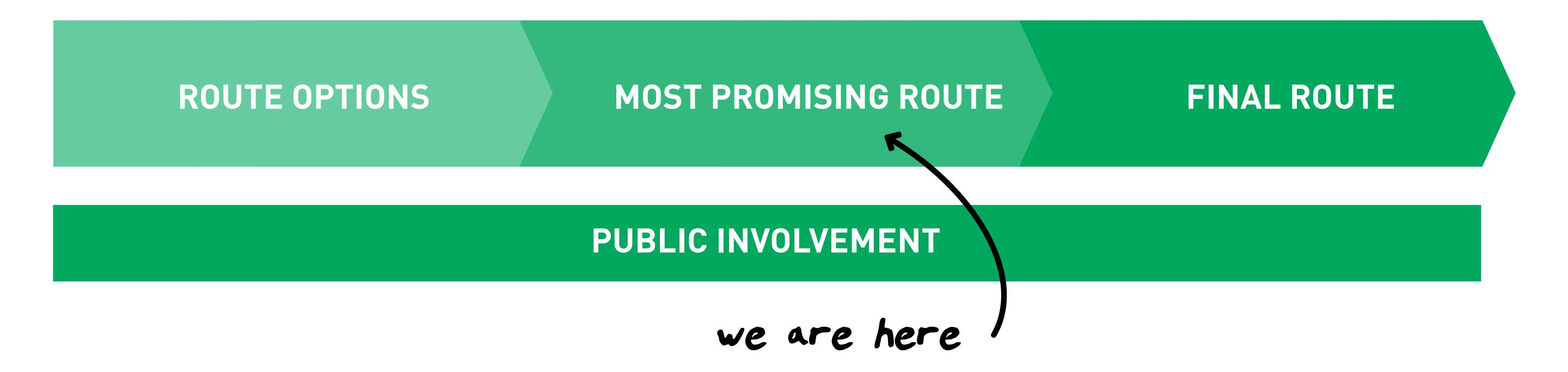
## Roosevelt Way NE & NE 117th St Crossing Treatment







### PLANNING PROCESS



### Selecting the most promising route:

	WEST OPTIONS			EAST OPTIONS		CONNECTOR OPTIONS	
	Option 1: NE 103rd St	Option 2: NE 98th St	Option 3: NE 92nd St	Option 1: NE 98th St	Option 2: NE 97th St	Option 1: 8th Ave NE	Option 2: 12th Ave NE
1. SAFETY							
Vehicle volume and type							
Traffic speed							
Collision history							
Arterial crossings							
2. ROUTE CONDITIONS							
Steepness of hills							
Directness and continuity							
Condition of street, drainage, and sidewalk							
3. COMMUNITY							
Public support							
Access to schools and transit							
Neighborhood destinations							
SUMMARY							
= 10 points	5	3	4	5	4	6	
▲ = 5 points	5	4	5	3	5	3	
= 0 points	0	3	1	2	1	1	
TOTAL POINTS	75	53	66	67	66	76	(8



