
S Lander St Bridge Project




Open House #2 Jessica Murphy, Project Manager September 22, 2016



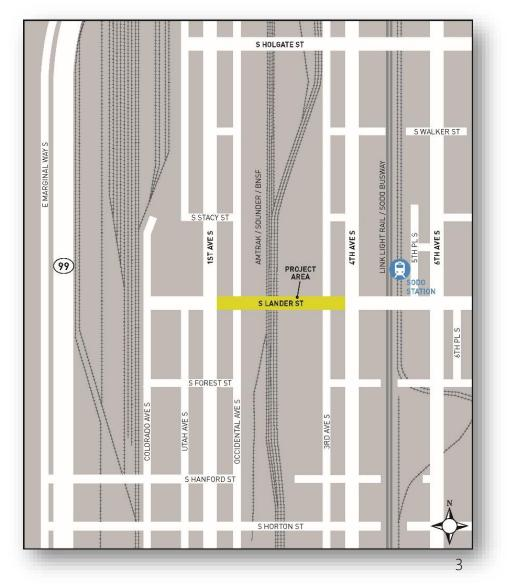
Presentation overview

- Background
- Timeline
- Funding
- What's new!
- Next steps

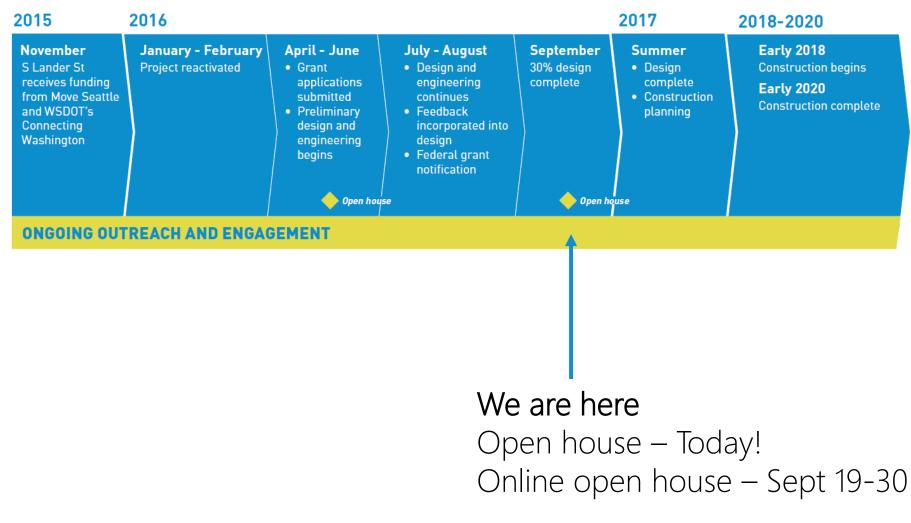


Background

- New bridge over the railroad tracks on S Lander St between 1st Ave S and 4th Ave S
- Project benefits:
 - Relieve traffic
 - Improve safety
 - Increase freight mobility
- High priority project for city, region, and state



Timeline

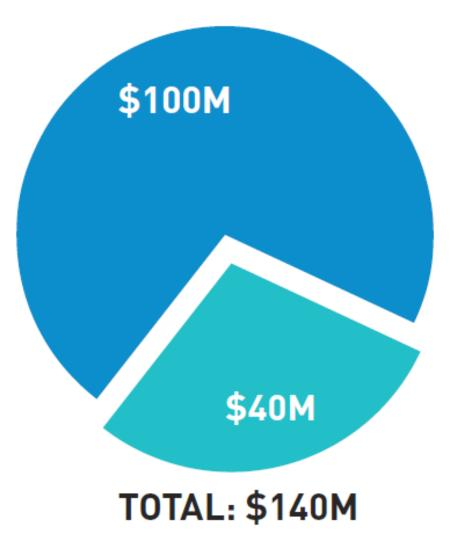


Funding

\$100M Secured funding

- \$45M: Federal FASTLANE Grant
- \$20M: Levy to Move Seattle
- \$10M: Puget Sound Regional Council
- \$8M: Freight Mobility Strategic Investment Board
- \$7M: WSDOT Connecting Washington
- \$5M: BNSF BNSF is committing at least 5% (approximately \$5 million) pursuant to 23 CRF 666.210
- \$5M: Port of Seattle

\$40M Unsecured funding

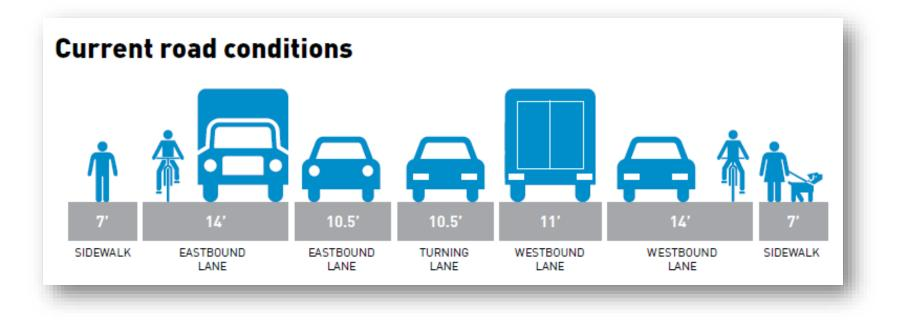


What's new in design

- Feedback from Open House #1
- Feedback from property owners and local stakeholders
- Traffic analysis (August 2016)
- Cost

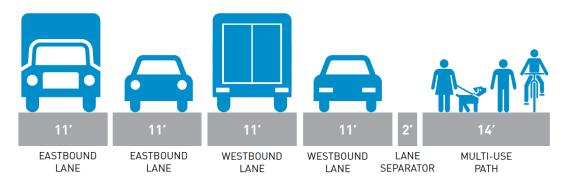


Current roadway

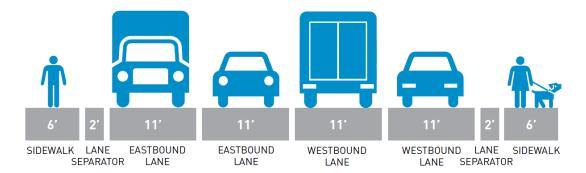


Bridge cross-sections Preliminary options presented

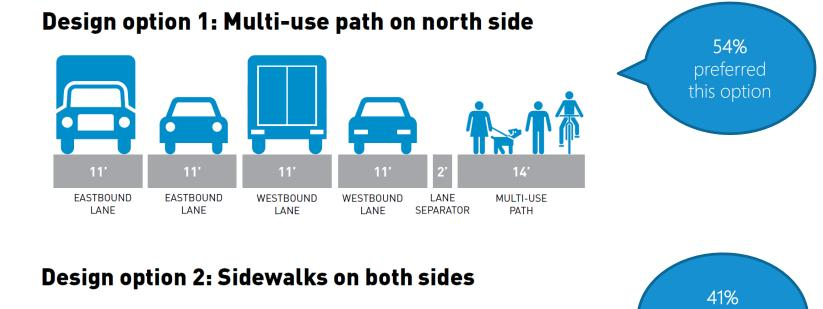
Design option 1: Multi-use path on north side

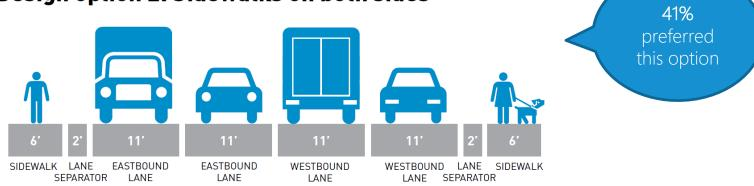


Design option 2: Sidewalks on both sides



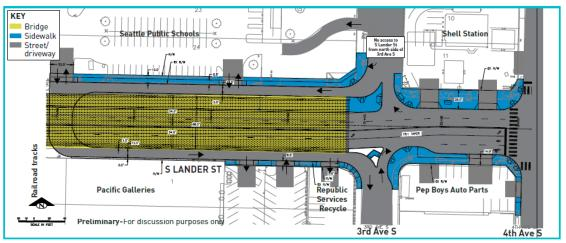
Bridge cross-sections What we heard



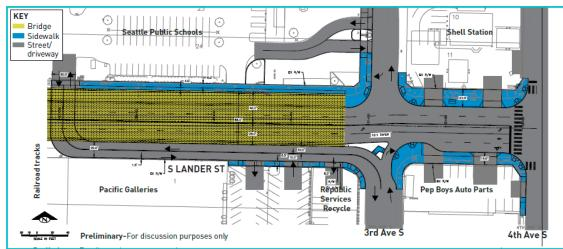


Roadway design – EAST of tracks Preliminary options presented

Option 1

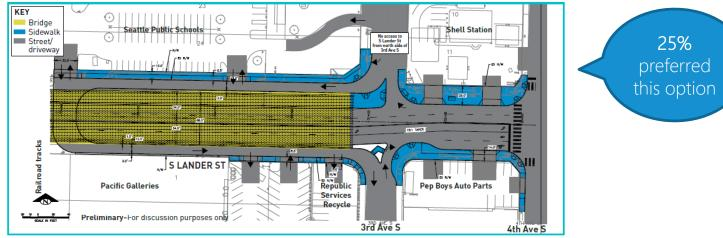


Option 2

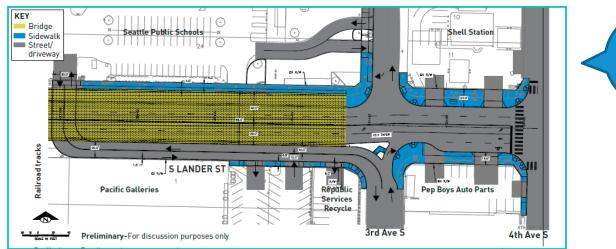


Roadway design – EAST of tracks What we heard

Option 1



Option 2



57% preferred this option

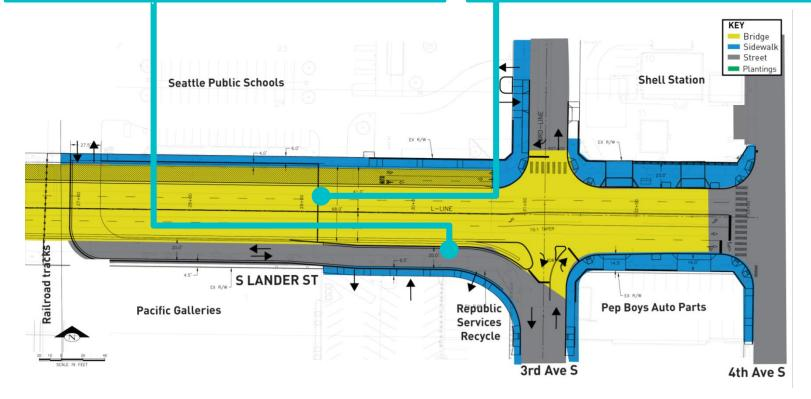
Proposed design – EAST of tracks

3rd Ave S:

- Two-way access drive on south side of bridge
- Based on feedback from nearby properties and stakeholders

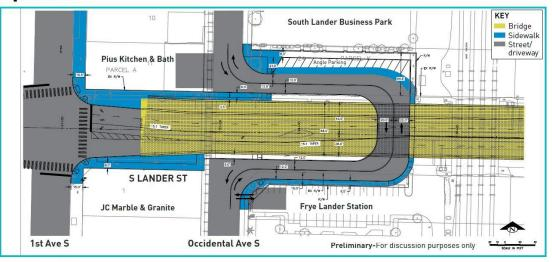
Parking:

- New parking spaces under the bridge
- Concerns remain about utilization and management

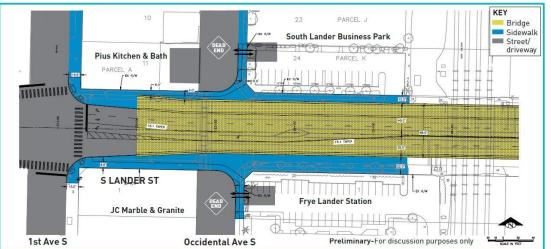


Roadway design – WEST of tracks Preliminary options presented

Option 1

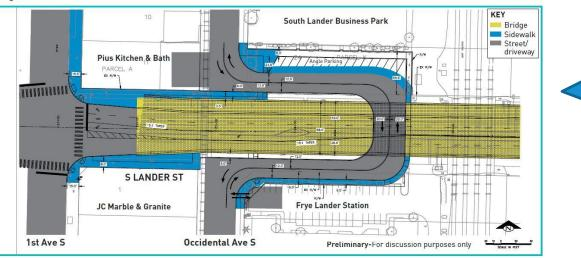


Option 2

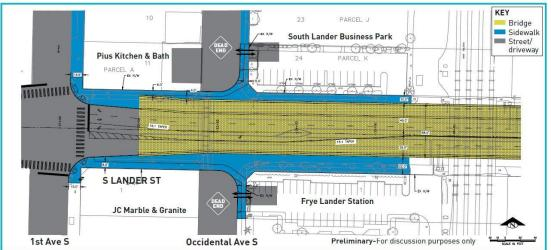


Roadway design – WEST of tracks What we heard

Option 1



Option 2



41% preferred this option

53%

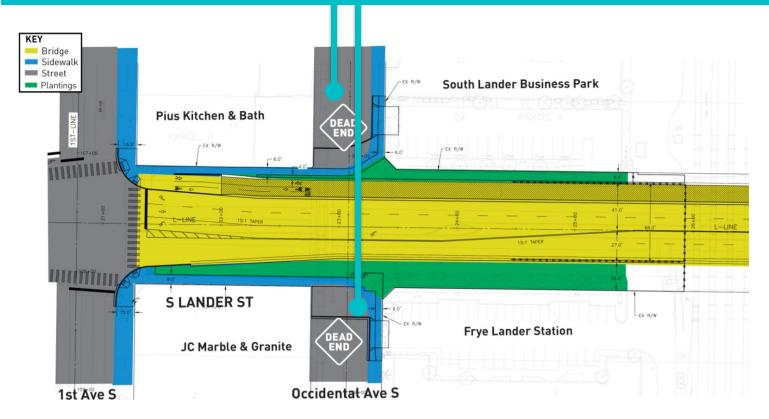
preferred

this option

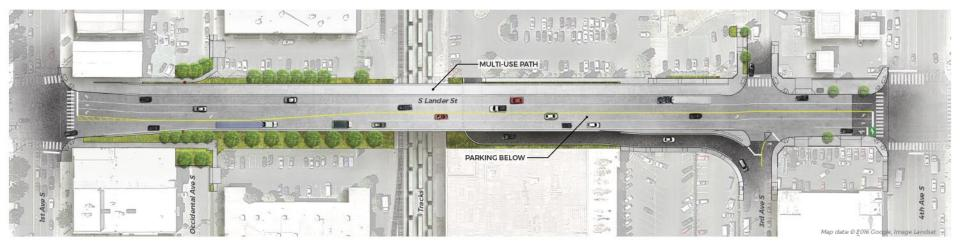
Proposed design – WEST of tracks

Occidental Ave S:

- Proposed dead-ends
- Based on community feedback, stakeholder input, and recent traffic analysis (limited use of north/south through traffic)




Proposed corridor rendering



Urban design What we heard

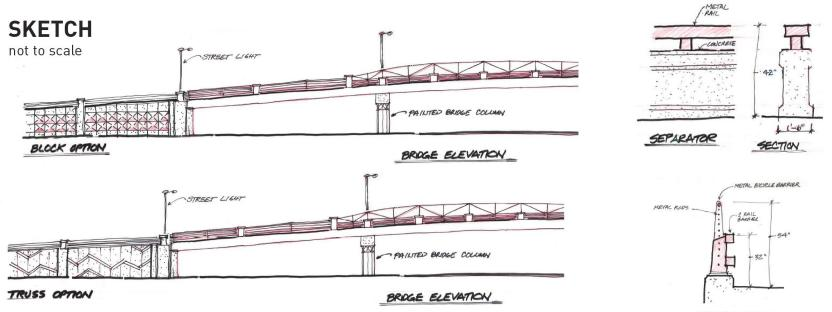
Feedback from the June open house indicated preferences for:

- Architectural elements reflecting neighborhood's character
- Artistic features
- Wall details with texture and patterns
- Landscaping and plantings



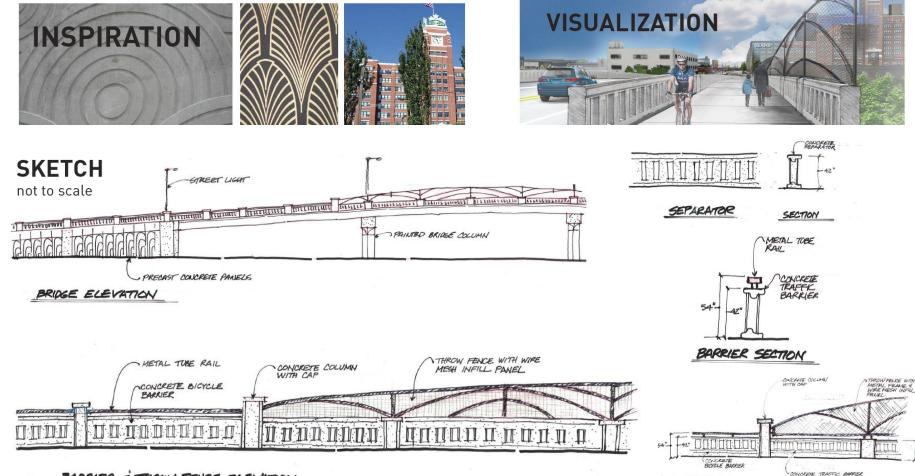
Urban design options Industry theme





BARRIER SECTION

Urban design options Deco theme




BARRIER ELEVATION

BARRIER : THROW FENCE ELEVATION

Share your feedback!

 Comment today or via the online open house through September 30



Ongoing design



Proposed visualization: Bird's-eye view Looking northwest Several design features still under development:

- Green space, landscaping and urban design opportunities
- Parking
- Driveways
- Vehicle turnaround areas

Next steps

Through 2016

- Review feedback and continue to incorporate, especially urban design
- Provide periodic updates as design progresses
- Begin the environmental permitting process

Spring 2017

• Begin construction planning

Summer 2017

- Complete final design
- Solicit for construction



Stay connected

- Visit: www.seattle.gov/lander_bridge.htm
- Call Jessica Murphy: 206-684-0178
- Email: lander_bridge@seattle.gov
 - Watch for emails from us!
- Online open house through September 30: landerbridge.participate.online

www.seattle.gov/transportation

