









#### who do you remember?







Sullian S Sullian S

Aerial of the site showing County Line, Bridge, and historic brick road, 2002







C> County Line (fomerly Burdic Feed Store), 2008





history

what stories should the plaza tell?

Seattle Parks & Recreation

SOUTH PARK PLAZA Community Engagement Boards Prep Parks ProView November 5, 2019

# river walk







N) Existing South Park Bridge walk, east of plaza site

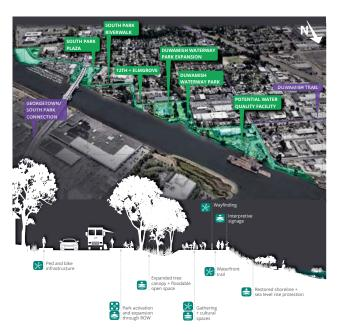


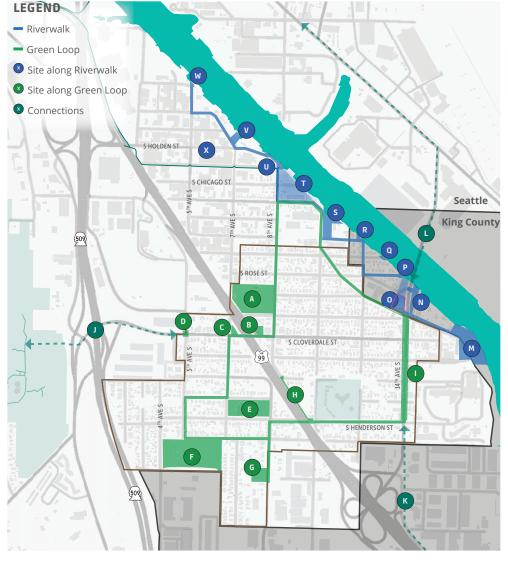
M) Trail at T-117



Art by Kristin Tollefson, T-117, South Park

- A) South Park Community Center
- B) River City Skate Park
- C) Cesar Chavez Park
- D) 5th & Cloverdale street improvements
- E) Concord Elementary
- F) Marra-Desimone Park
- G) South Park Meadow
- H) 8th Avenue TrailI) 14th Avenue South Business
- District J) Connnection to West Seattle (needed)
- K) Green River Trail Connection
- L) South Park Georgetown Trail (planning)
- M) T-117
- N) South Park Bridge Trail
- O) South Park Plaza
- P) Rose Street End
- Q) Southern Avenue South Street End
- R) 12th and Elmgrove Open Space
- S) Duwamish Waterway Park
- U) 8th & Riverside Parks
- V) 7th Avenue Pump Station
- Ŵ) 5th Avenue Street End
- X) Future Street and drainage improvements





SOUTH PARK PLAZA Community Engagement Boards Prep Parks ProView November 5, 2019 context

# what do we need to know about the site?



| | | ^ 0' 50' 100' N blank wall & bridge noise



> Looking East along Dallas

Riverfront habitat connection

Existing bridge walk connection potential & historic materials establishes a design language around bridge

#### how did you get here?



3> Looking west on Orr Street underneath bridge





Looking north along western edge of bridge, with lights





Wall and fence creates separation at main corner drainage issues present

4> cooking south norm on street enhance to plaza site

Blank facade is potential backdrop but also doesn't activate space




Wall and fence create separation at main corner

7> View looking west from bridge path to plaza site - September 2019 Lucha Libre event

6> View looking south from bridge to plaza site

Seattle Parks & Recreation SOUTH PARK PLAZA Community Engagement Boards Prep Parks ProView November 5, 2019

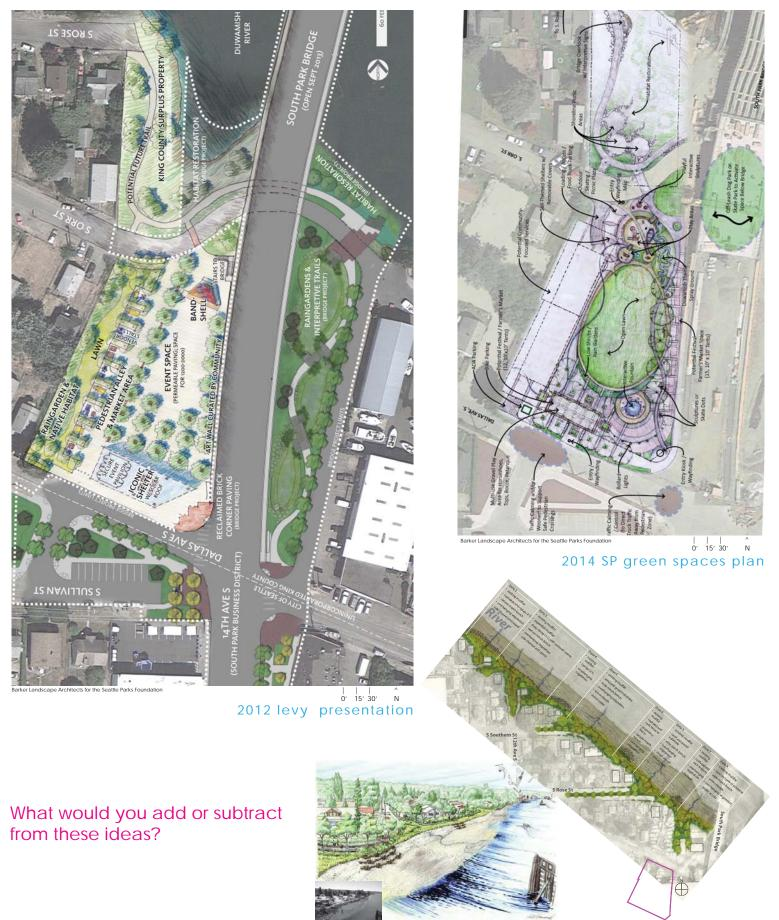
site



Seattle Parks & Recreation

Karen Kiest | Landscape Architects

SOUTH PARK PLAZA Community Engagement Boards Prep Parks ProView November 5, 2019



2001 Duwamish Riverfront Revival

SOUTH PARK PLAZA Community Engagement Boards Prep Parks ProView November 5, 2019

### earlier ideas

where are the great parks and plazas you've been?





what can we learn from them?





lazuela 27 Septiembre, LosMochis, Mexico



Burien Town Squa



Miller Plaza, Chattanooga, Tennessee



El Centro de la Raza, Beacon Hill





Hat & Boots Park, Georgetown

Junction Park, West Seattle

Karen Kiest | Landscape Architects



Angra de Heroismo, Azo

SOUTH PARK PLAZA Community Engagement Boards Prep Parks ProView November 5, 2019

## great places

Seattle Parks & Recreation

#### what should be in the plaza?

seating

#### art



Aural painting on former South Park Bridge - South Park Arts has supported many murals in the neighborhood



South Park Vortex at Marra Farm

### focal point



Plazuela 27 Septiembre, LosMochis, Mexico

### shelter



play







wember 2018 Dia de los Muertos at the Plaza



event space

Lucha Libre event, South Park

### vending





Space for Taco Trucks & other mobile food



open green

Spokane Riverfro











SOUTH PARK PLAZA Community Engagement Boards Prep Parks ProView November 5, 2019





### elements