



CASCADE DESIGN COLLABORATIVE

Ballard Playground -Athletic Field Improvements

Project Description:

- Installing two baseball synthetic turf infields
- Replacing Field lighting
- Improving access to meet Americans with Disabilities Act (ADA)
- Improve Field drainage and irrigation
- ▶ Other Field enhancements as budget allows

Project Budget: \$1.6 (plus additional funds for drainage/irrigation)

Schedule: Design through Summer 2019; Construction through late Fall 2019



Ballard Playground -Athletic Field Improvements

Project Team:

Project Planner: Libby Hudson

Project Manager: Katie Bang

Project Designers:

► Cascade Design Collaborative: Lisa Corry and Renee Finney

► Civil Engineer (Sitewise Design): Steve Hatzenbeler

► Lighting Engineer

(DMD & Associates): Don McLean and Dan Wong



Site Inventory

Natural Features

- Spatial frame of trees includes two healthy 80" heritage trees and smaller trees of varying health.
- Grass outfield was top-dressed and reseeded in 2017.

Circulation

- Two adjacent streets are designated Urban Village Neighborhood Access.
- NW 60th St is a one-way westbound divided boulevard, and 26th Ave NW is a two-way street.
- Parking is on street; accessible parking is west of community center. The fire/service lane is on school property on a vacated ROW.
- There are no internal paths to Field 1.
- Field 1 is elevated from the street about 6 feet and accessed by stairs and an informal social path on grass.

Park Features

- Retaining walls on south and east sides.
- Plaza provides access to exterior restrooms and Field 2 bleachers and dugouts, contains the drinking fountain and bike rack.
- Dirt infields and natural grass outfields.
- Chain link shell backstops and field fencing.


Utilities

- Underdrainage for field is circa 1970's and drains to NW 60th ST to the sanitary sewer.
- Field lighting is Metal Hallide type.






Site Inventory : Photos
















Site Inventory: Existing Field Lighting Effect on Neighboring Residences













Typical Light Levels:

Parking Lot Lighting Street Lighting

2 fc 1 fc **Pathway Lighting** 0.5 fc **Moonlight Falling on a Surface**

0.1 fc

Site Analysis

Trees

- 1 Heritage Trees, exceptional trees per City of Seattle Urban Forestry, have strict protection measures.
- (2) Maples on south perimeter are unhealthy due to buried roots. Park arborist advised replacement of two if budget allows.
- (3) Catalpa north of Field 2 is healthy.
- (4) Hornbeams west of outfield are healthy.

Accessibility

- (5) Portions of the fire/service lane are not universally accessible due to cross slope.
- 6 The plaza east of Community Center is not accessible due to cross slopes.

Park Features

- 7 The structural integrity of the retaining walls must be maintaned during installation of new lights.
- 8 Backstops and dugouts are in decent condition and will remain.
- Bleachers and warmup areas are in poor condition.
- 10 Fence along south edge is in poor condition.

Utilities

- Field lighting is outdated and new location must consider tree protection zone and wall integrity.
- Project is in a separated storm/sanitary sewer basin. Stormwater currently drains to a sewer line on NW 60th St.





Program and Schematic Design

Field Upgrades

- Synthetic turf on two softball infields including inlaid lines and bases.
- Upgrading field drainage and irrigation.

Lighting Upgrades

- System replacement with energy efficient LED field lighting, including replacement of poles, brackets, and luminaires.
- Meet desired illumination levels and minimize glare and off-site spill lighting.
- New field lighting control system to meet Park's Energy Management Control System.

Accessibility Upgrades

- Retrofitting accessible routes of travel from the restrooms to the dugouts to meet ADA requirements.
- Re-grading and resurfacing travel pathways to meet surface and slope standards.
- ADA compliant furniture and equipment as appropriate and as budget allows.
- Relocate drinking fountain for ADA compliance.

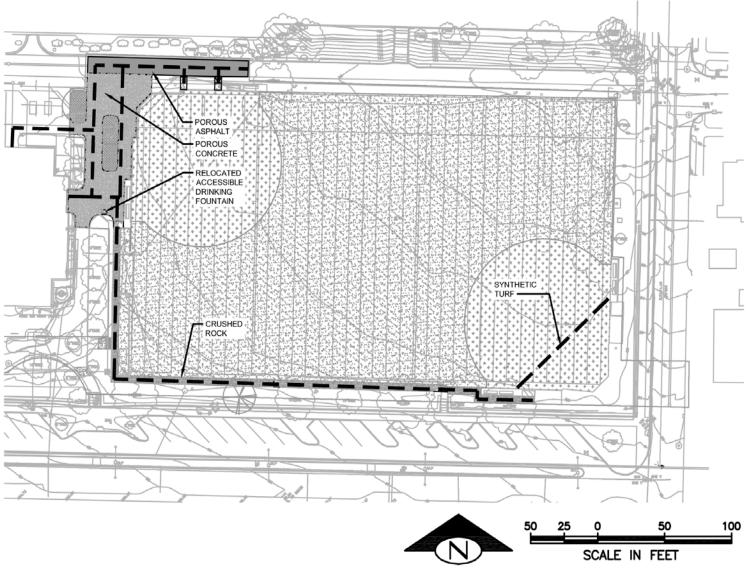
Ballfield Amenities

- Protect existing backstops, dugouts, and wing fences. Upgrades dependent on project budget.
- New furnishings may include picnic table, bleachers, goals and signage, dependent on project budget.





Accessibility Compliance Plan



ACCESSIBILITY NOTES

- ALL WORK SHALL CONFORM TO 2010 ADA STANDARDS FOR ACCESSIBLE DESIGN; 2012 INTERNATIONAL BUILDING CODE W/ WA STATE AMENDMENTS; ICC/ANSI A117.1-2009; 2012 SEATTLE BUILDING CODE; WASHINGTON ADMINISTRATIVE CODE 51-50;
- PROJECT SCOPE INCLUDES RETROFITTING THE ACCESSIBLE ROUTE OF TRAVEL FROM THE COMMUNITY CENTER'S EXTERIOR RESTROOMS TO THE DUGOUTS OF EACH FIELD.
- SLOPES OF WALKWAYS AND ACCESSIBLE ROUTES TO HAVE A MAXIMUM CROSS SLOPE 2% AND A MAXIMUM RUNNING SLOPE OF 5%.
- 4. ACCESSIBLE ROUTES TO BE OF VARYING MATERIALS WITH FLUSH

- FINISH GRADES: 4" MINUS CRUSHED ROCK WITH METAL EDGING, CONCRETE, POROUS CONCRETE AND POROUS ASPHALT, AND SYNTHETIC TURF INFIELD. SEE SITE PLANS FOR LOCATIONS.
- CONCRETE LANDING BETWEEN CRUSHED ROCK PATH AND POROUS CONCRETE IS PROVIDED AS A SEPARATION OF MATERIALS FOR MAINTENANCE PURPOSES.
- DRINKING FOUNTAIN TO BE RELOCATED TO PROVIDE A MINIMUM 30" X 48" LEVEL PAD CENTERED ON DRINKING FOUNTAIN.
- ADDITIONAL ACCESSIBLE SITE ELEMENTS SUCH AS PICNIC TABLES ARE TO BE PROVIDED ONLY IF BUDGET ALLOWS.







CASCADE DESIGN COLLABORATIVE