4801 24TH AVE NE

PUBLIC BENEFITS REVIEW

SiteWorkshop

WEBER THOMPSON

SEATTLE DESIGN COMMISSION | SDCI#3027312 | 01 MARCH 2018







PHOENIX PROPERTY COMPANY

Pioneering neighborhoods for over 20 years.

CONTENTS

SDC COMMENTS PROJECT UPDATES PUBLIC BENEFIT PROPOSAL

JANUARY 18, 2018 ACTION ITEMS:

- 1. Consider using elements such as bollards and paving materials to reduce potential conflicts between cyclists and vehicles near the intersection of NE 47th St and 24 Ave NE.
- 2. Consider including placemaking opportunities when designing the mixed-use pathway, specifically in areas near the Burke-Gilman Trail
- 3. Consider eliminating the fence and gate from the perimeter of the open space.
- 4. Retain as much natural environment as possible along the edge of the Burke-Gilman Trail.

SDC COMMENTS

PROJECT UPDATES



SCHEDULE:

EDG approval	Aug 7, 2017
MUP submittal on	Sep 26, 2017
SDC Urban Design Merit #1	Nov 16, 2017
SDC Urban Design Merit #2	Jan 18, 2018
SDC Public Benefit Review	March 1, 2018
DRB Design Review	Q2 2018
MUP Approval	Q3 2018
Contract Rezone (Hearing Exam)	Q3 2018
Council Vacation Review	Q3 2018
Construction	Q3 2018 - Q3 2020

PROJECT STATUS

Community Organizations:

- Ravenna Bryant Community Association
- Ravenna Springs neighborhood group
- Cascade Bicycle Club
- Feet First
- Green Seattle Partnership / Forterra

City Departments:

- Seattle Parks & Recreation
- Seattle Public Utilties
- Seattle Department of Transportation

Others:

- University of Washington
- Greystar (adjacent development)
- University Village

OUTREACH



4 U Z Ir A

Zoning Overlays Ravenna Urban Center Village

PROJECT LOCATION

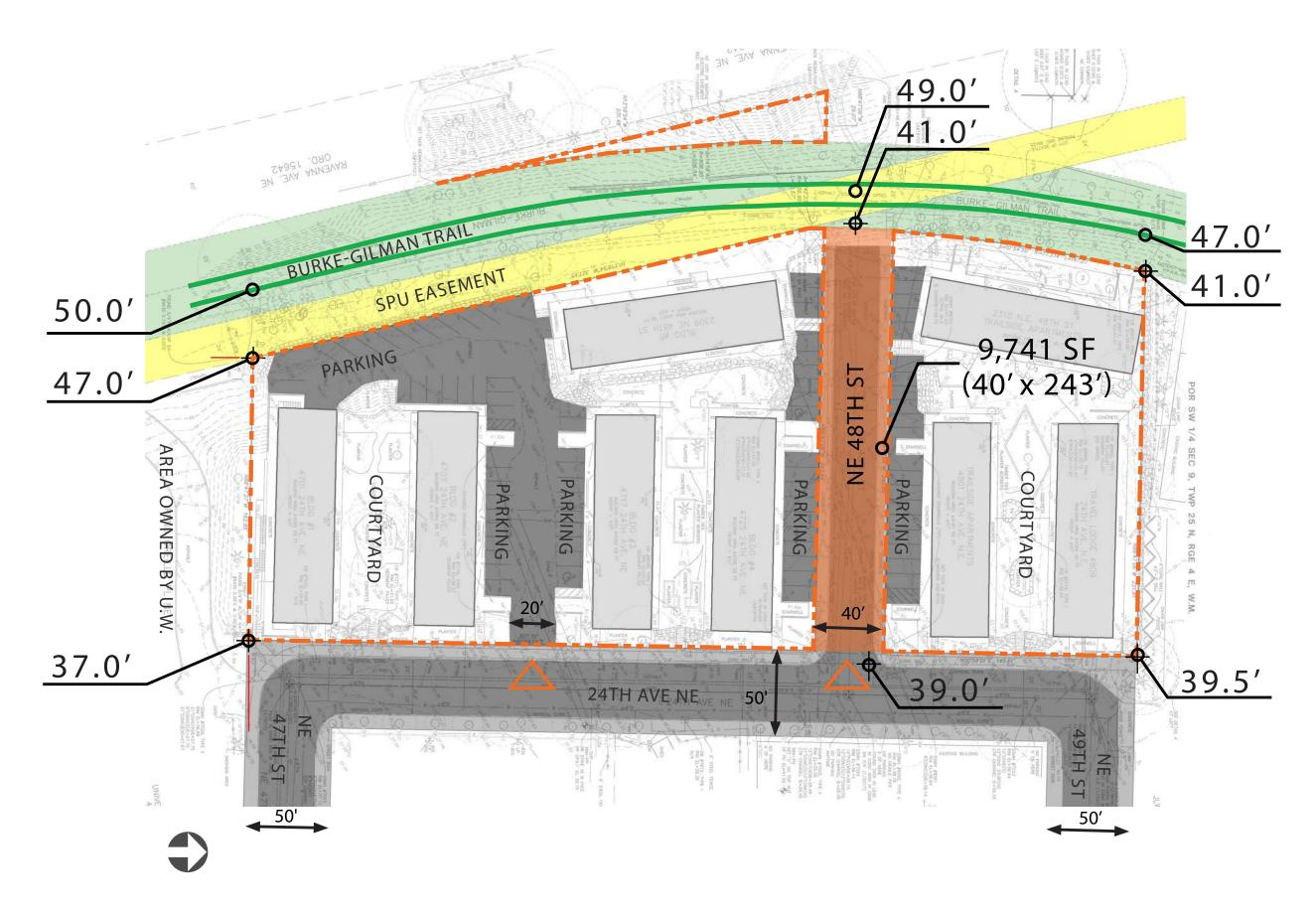
Project Adress: 4801 24th Avenue NE

Neighborhood Planning Area University Community Urban Center

Zoning Current = LR3 Interim Rezone = NC2-85(M1) Anticipated HALA Zoning = NC2-75(M1)




PROJECT SITE & VACATION REQUEST





NEIGHBORHOOD CONTEXT

SITE AERIAL - LOOKING WEST



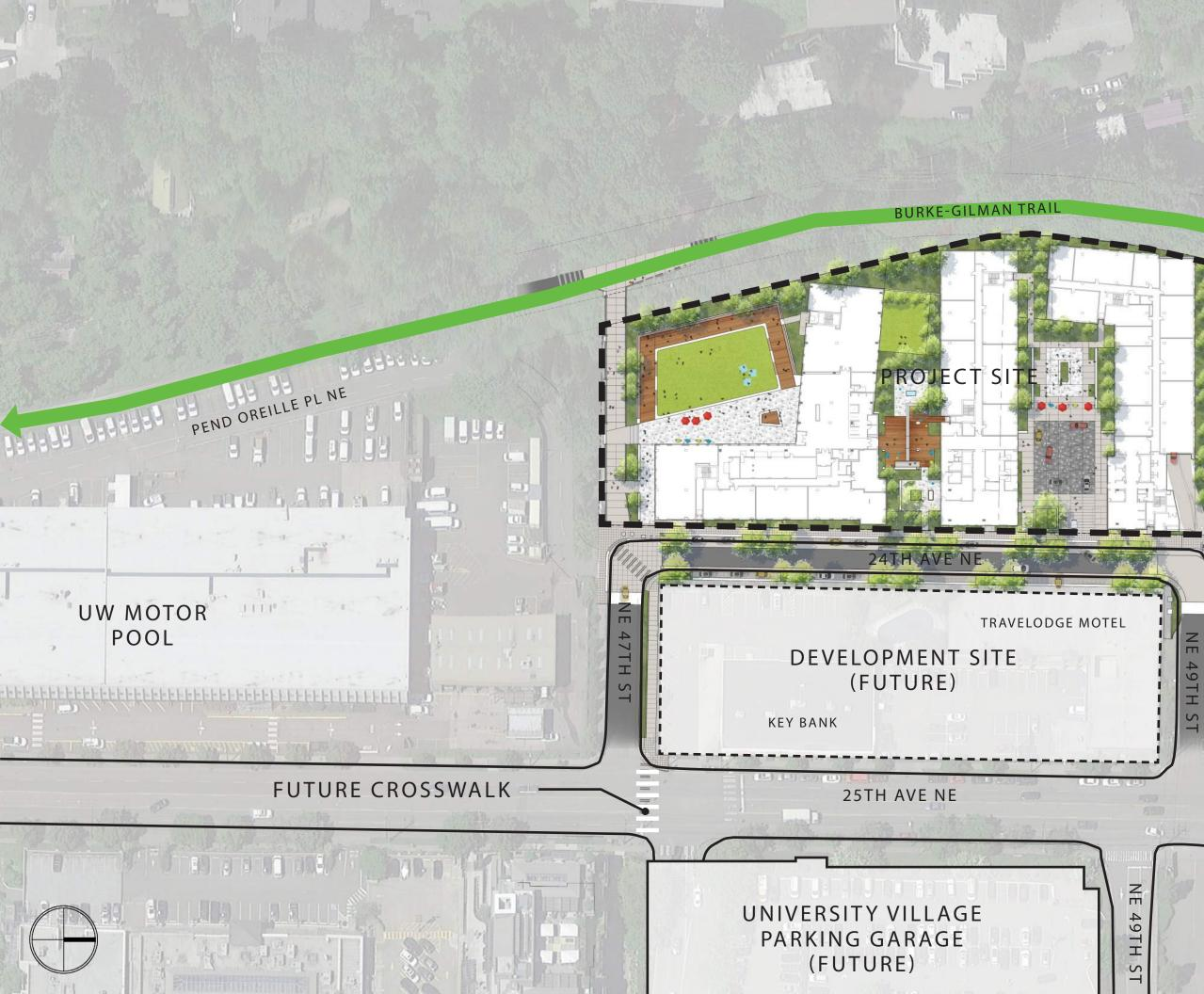








SITE PHOTOS - BURKE GILMAN TRAIL







CHASE BANK

Z

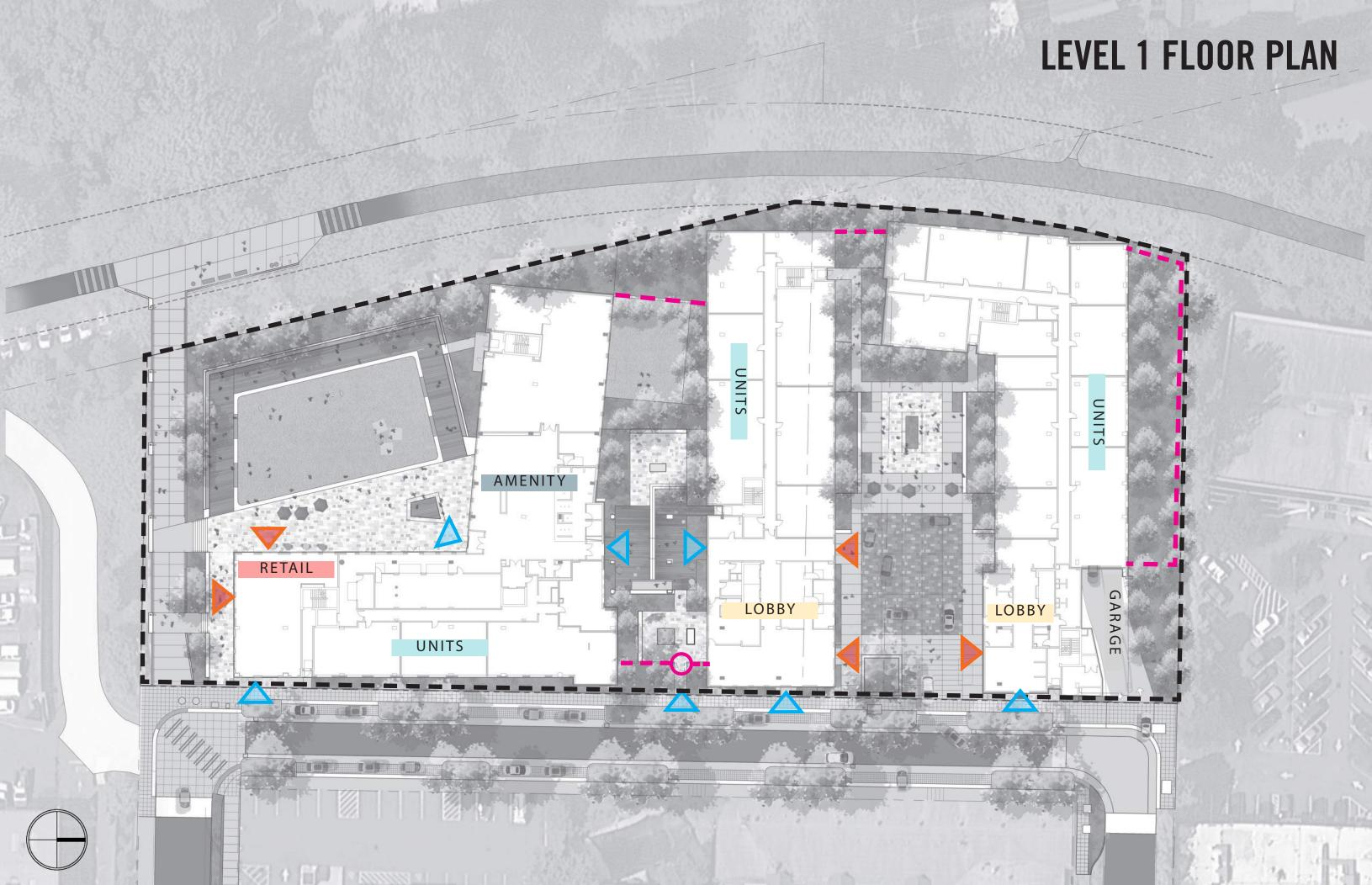
NORDHEIM COURT



AERIAL VIEW





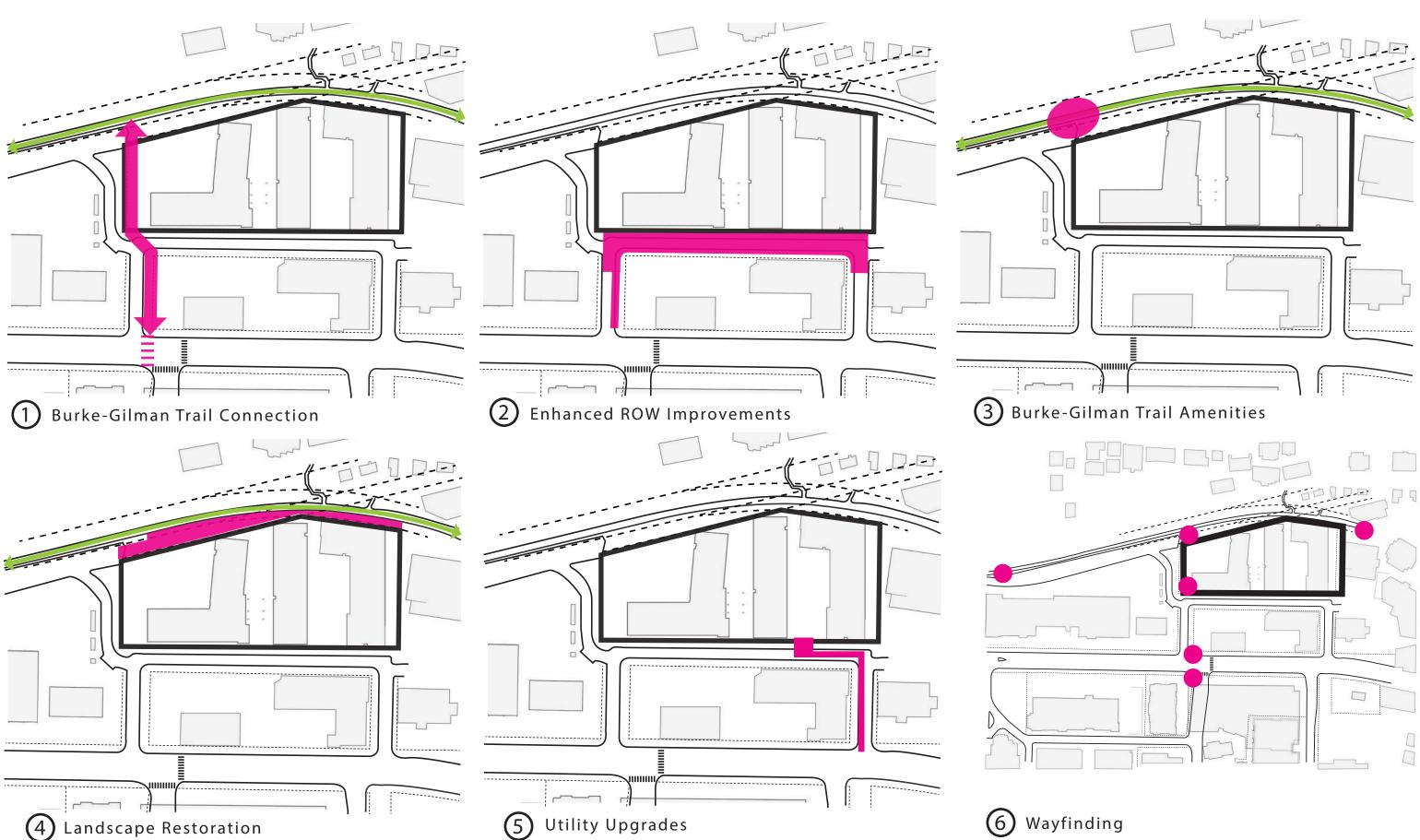




BGT CONNECTION

PUBLIC BENEFIT REVIEW

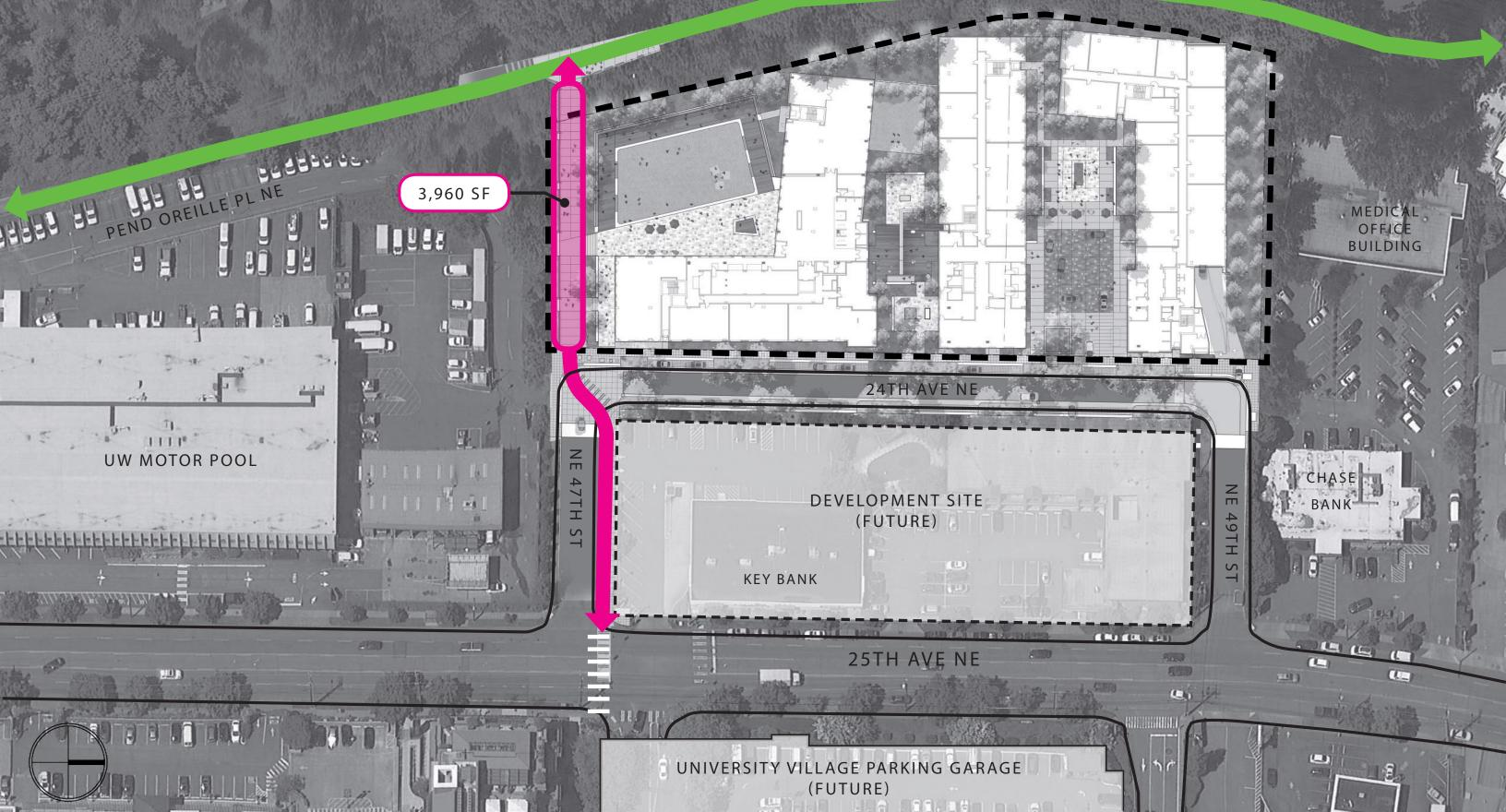




PUBLIC BENEFIT REVIEW

1115

BURKE-GILMAN TRAIL



Description:

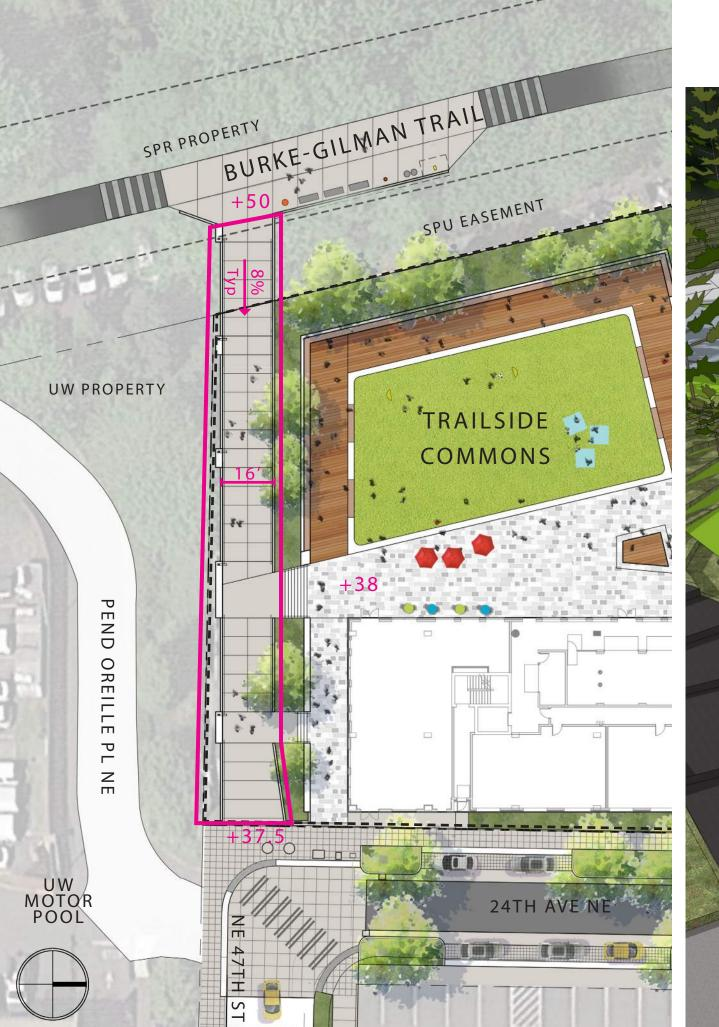
Direct pedestrian/bicycle connection from Burke-Gilman Trail to 25th Avenue NE Right-of-Way

Who we are working with + Approvals:

- SPR & SPU for permits and approvals
- Community groups to guide and advocate for access location, design and amenities

Metrics:

- 3,960 sf of area dedicated to access from BGT to 24th Ave NE
- 5 pedestrian scale light fixtures
- Seating walls at landings for rest
- Bollards and stop signs



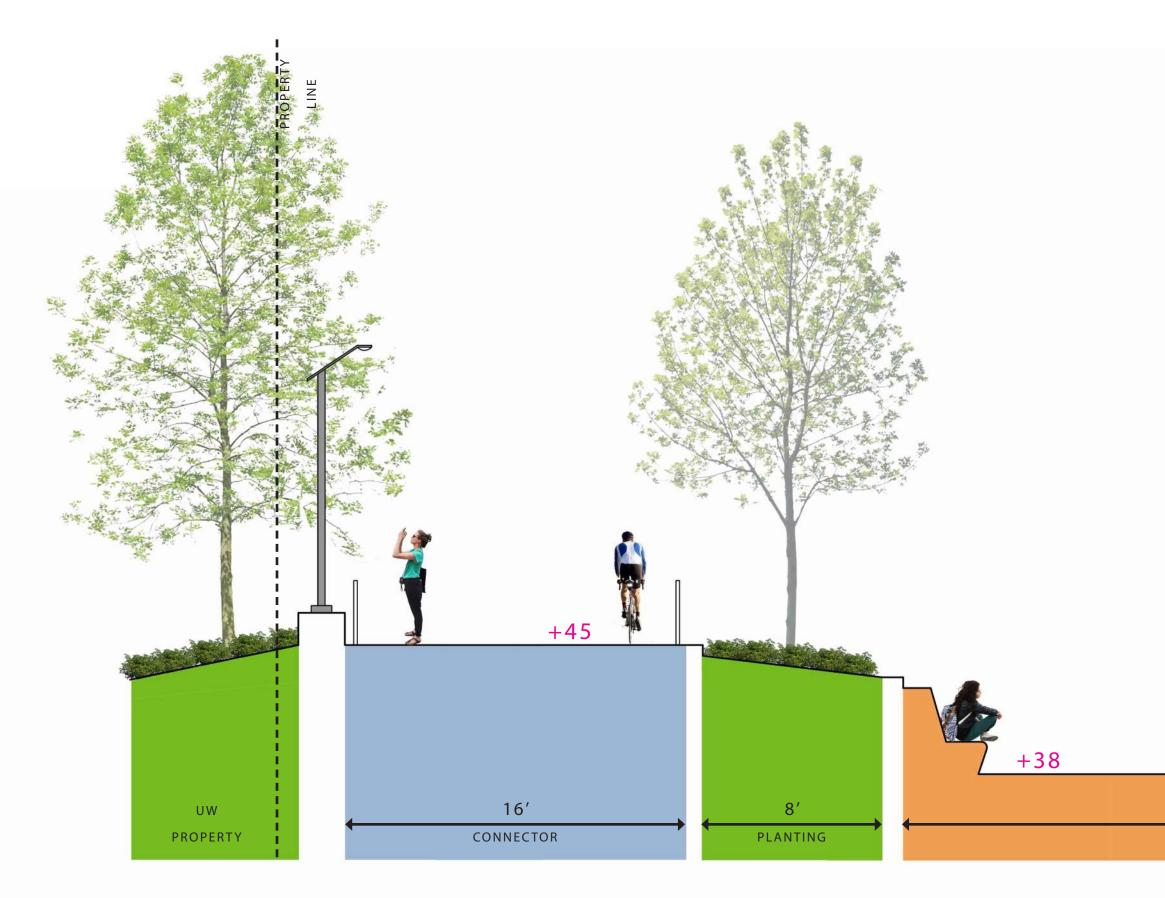


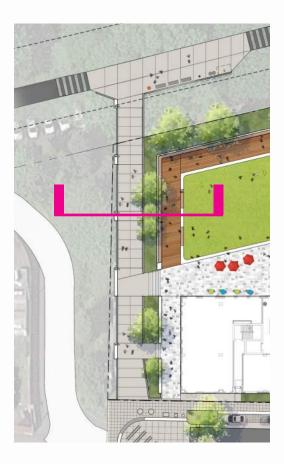







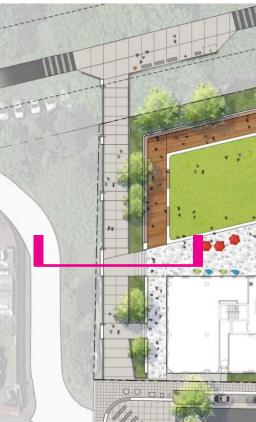














Burke Gilman Connector at Children's Hospital

UW Burke Gilman/Rainier Vista Connection

Bicycle Ramp at ST Station/Montlake Triangle







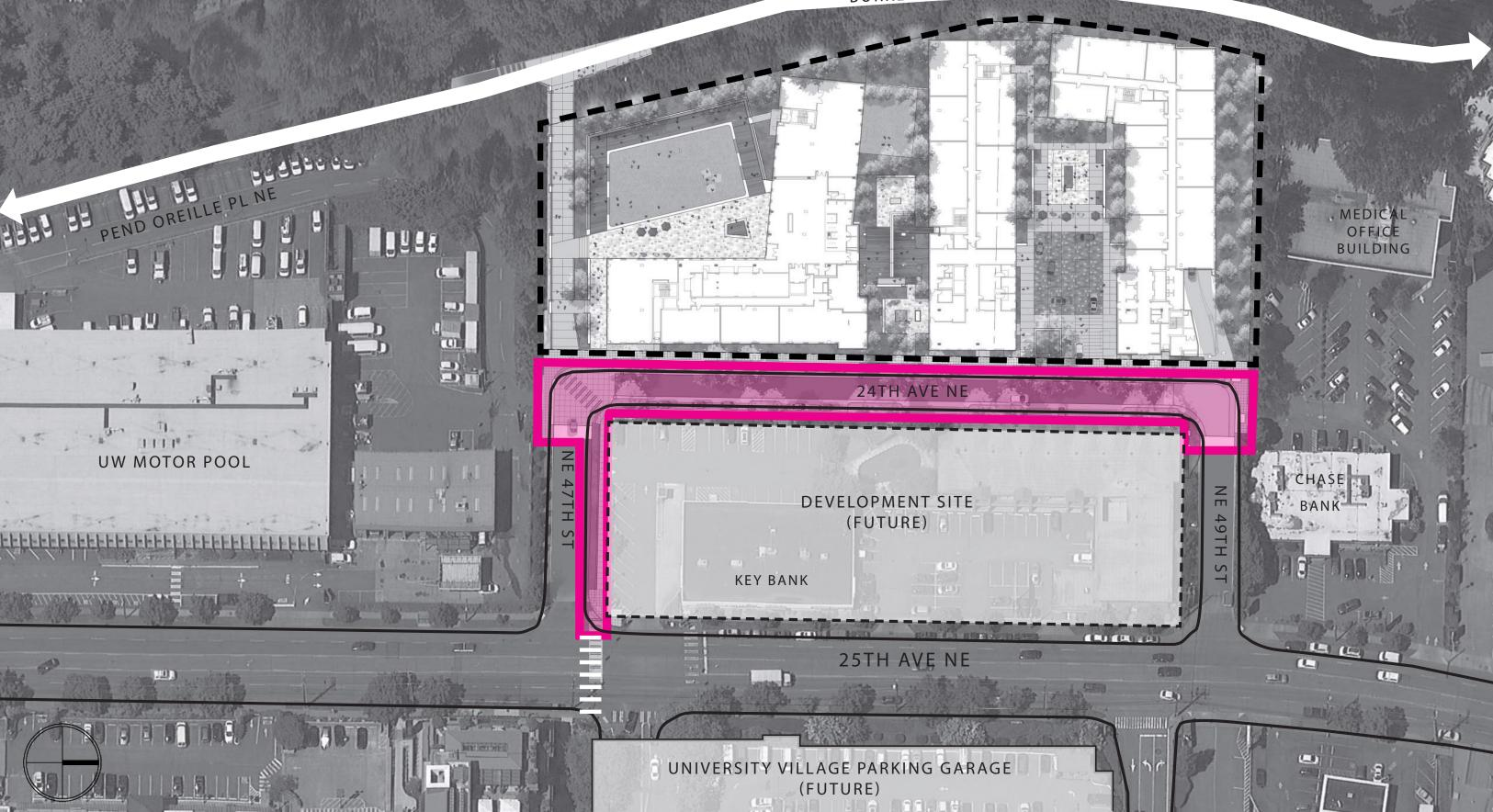


tas tal 2 - ENHANCED ROW IMPROVEMENTS

11- 7

BURKE-GILMAN TRAIL

10-10-1



2 - ENHANCED ROW IMPROVEMENTS

Description:

- 24th Avenue NE Curbless Street
- NE 47th Street Pedestrian/Bicycle Connection

Who we are working with + Approvals:

- SDOT, adjacent property owners, Greystar
- Approvals with SDOT, 60% SIP, Emily Ehlers & Matt Tablano / SDOT

Metrics:

- 24th Ave NE improvements: raised curbless street the entire length of 24th wrapping around corners (not required), improvements to east half of the street to face of sidewalk (remainder by Greystar)
- NE 47 St improvements: 8' wide pedestrian/bicycle trail, planting strip, back of curb only

2 - ENHANCED ROW IMPROVEMENTS



24th Avenue NE

Existing Conditions:

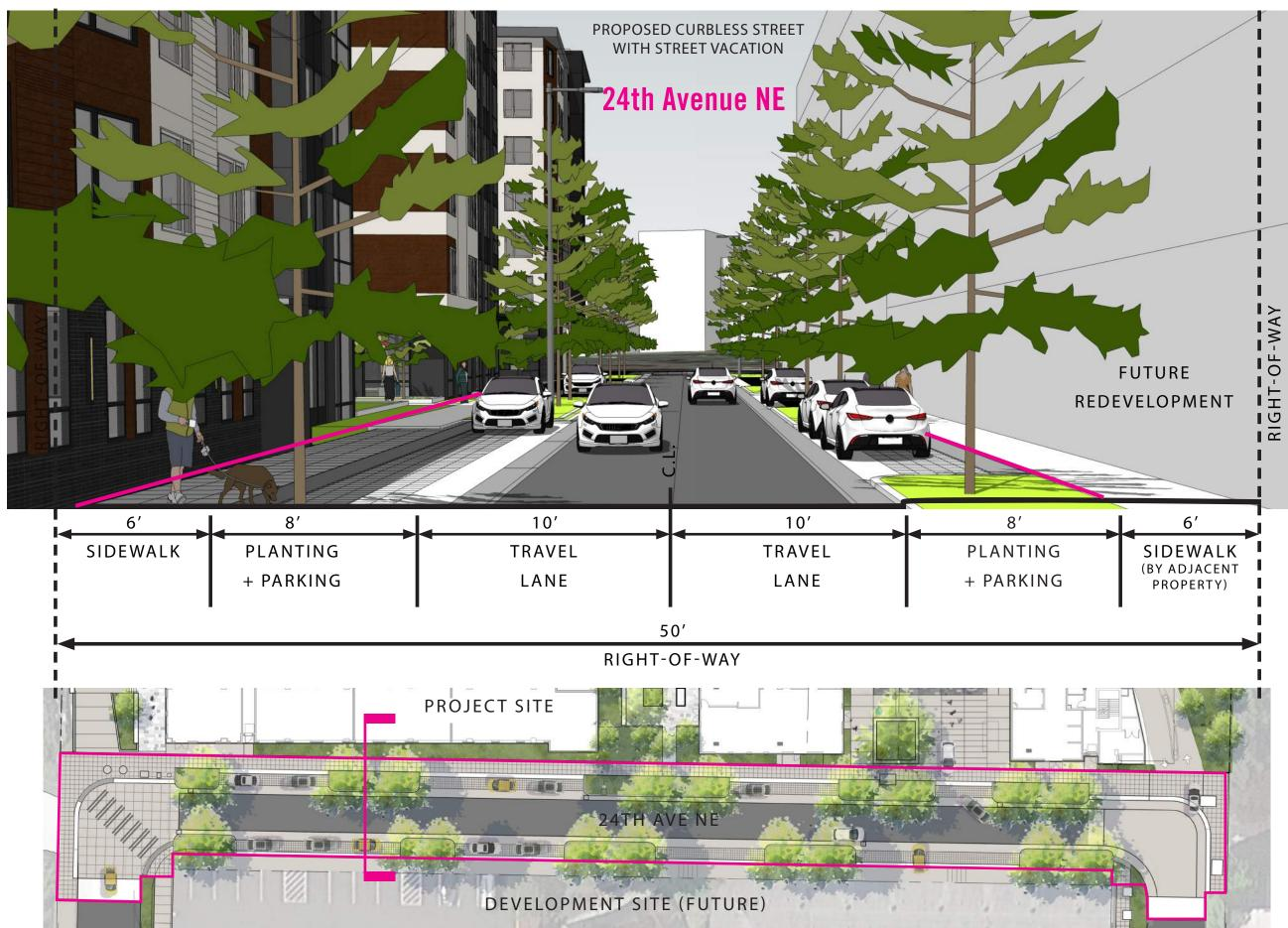
- 50' Right-of-Way
- Sidewalk on West only
- OH Power on West

Baseline SIP Requirements:

- Existing Sidewalk to remain
- Street Trees between sidewalk/P.L.

- Improvements along West only
- 4' Setback at Property Line

2 - ENHANCED ROW IMPROVEMENTS





NE 47th Street

Existing Conditions:

Baseline SIP Requirements:

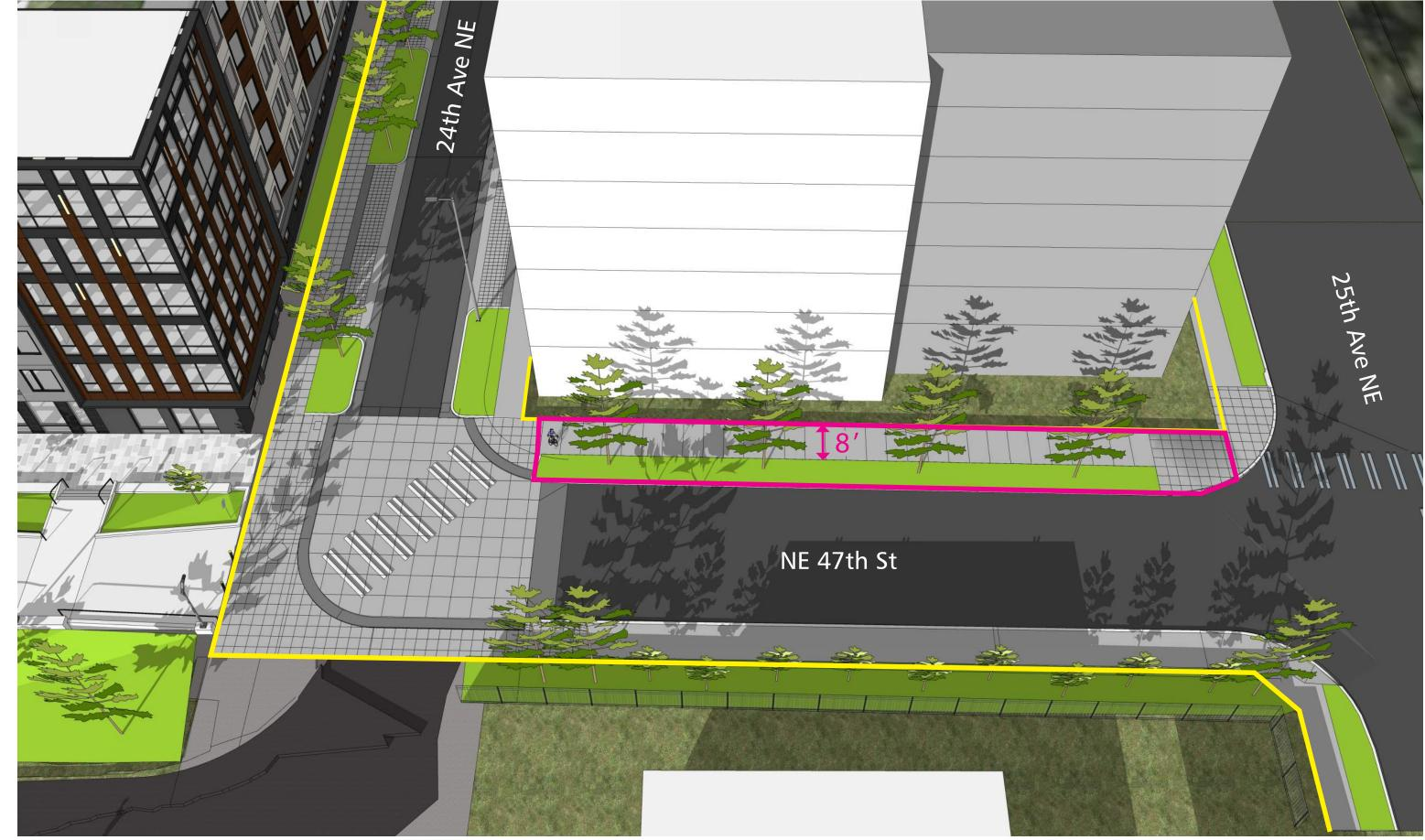
• None

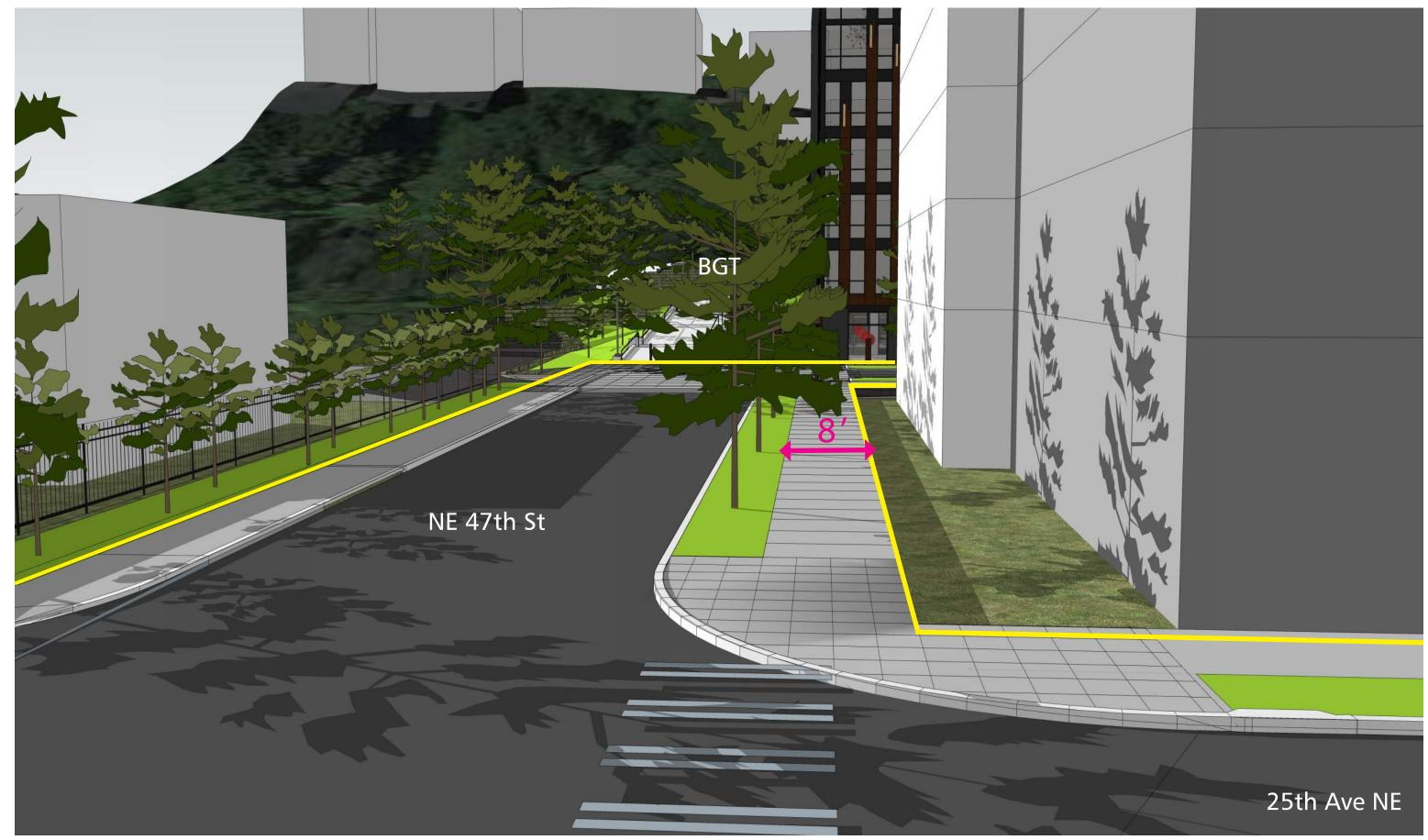
• 50' Right-of-Way

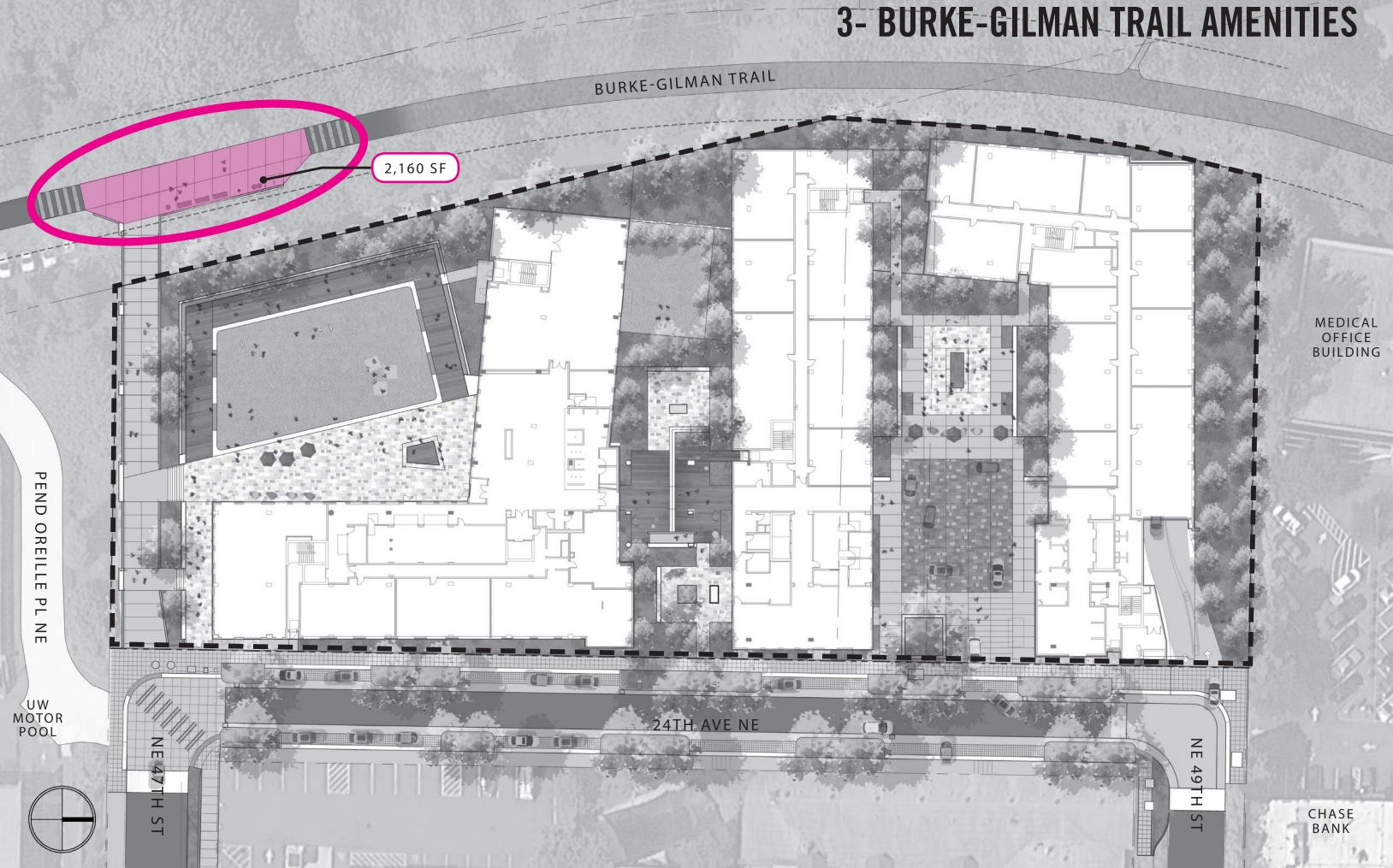
• Sidewalk on South only

BGT CONNECTOR PROJECT SITE 00 24TH AVE NE UW PLANT NE 47TH SERVICES DEVELOPMENT SITE (FUTURE) ST 63 2163.8337. (1) (1) (1) (1) 25TH AVE NE _









Description:


Rest stop with pedestrian/bicycle amenities along Burke-Gilman Trail

Who we are working with + Approvals:

- SPR for permits and approvals
- Community groups to guide and advocate for access location, design and amenities

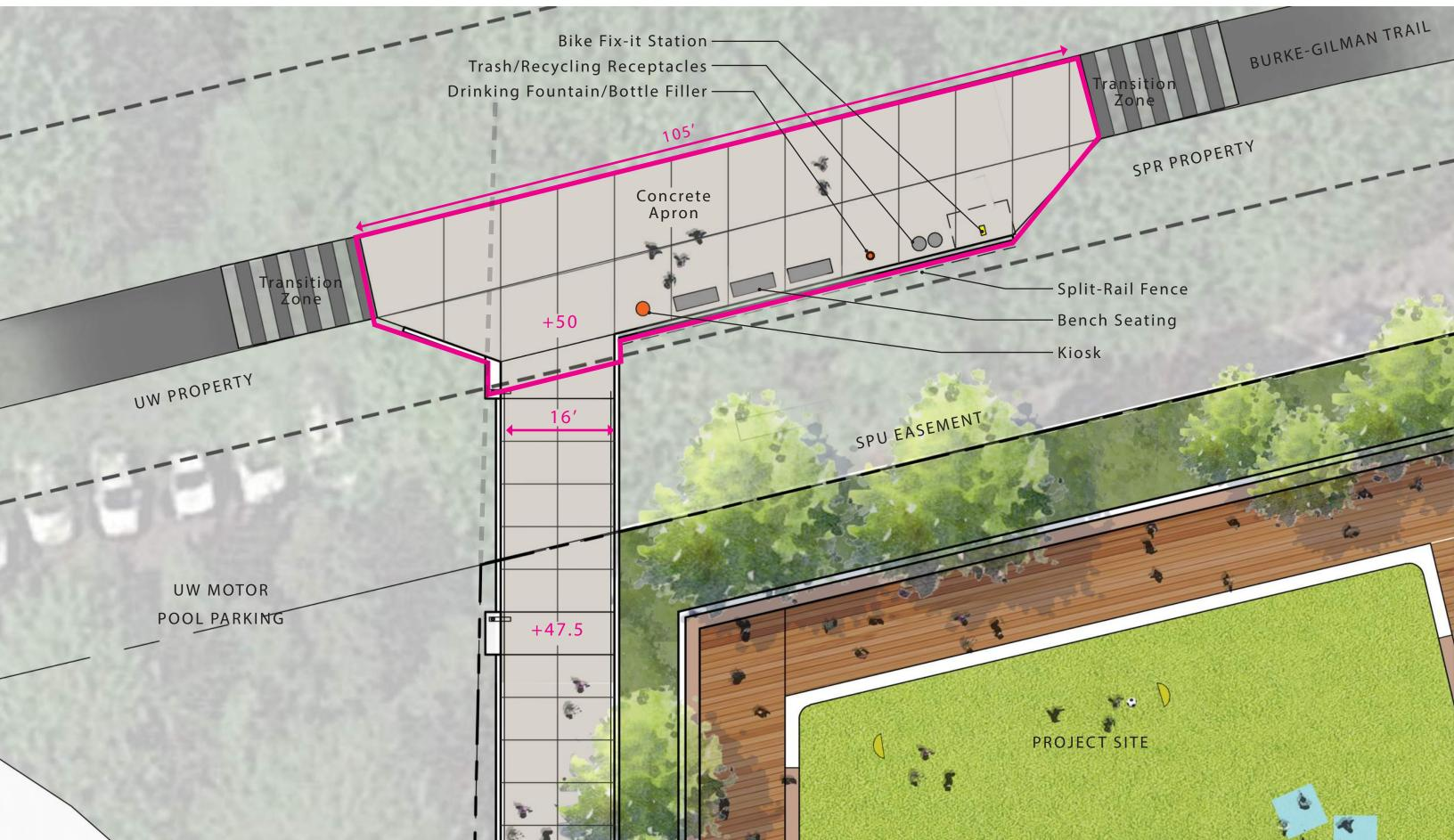
Metrics:

- 2,160 sf of improved area
- Amenities: pedestrian lighting, drinking fountain/bottle filler, seating, bike fixit station, wayfinding sign, information kiosk, surfacing, split-rail fence
- Amenities maintained by property owner



Bottle Filler / Drinking Fountain







Transition Zone Paving Detail

Burke Gilman Mixing Zone at Mercer Court (University of Washington)

3.3 NODES

Proposed nodes are divided into three categories: major mixing zone, minor mixing zone, and overlook. Each type of node has unique characteristics specific to its place in the node hierarchy, but all share common features that serve to define and distinguish them from the trail proper.

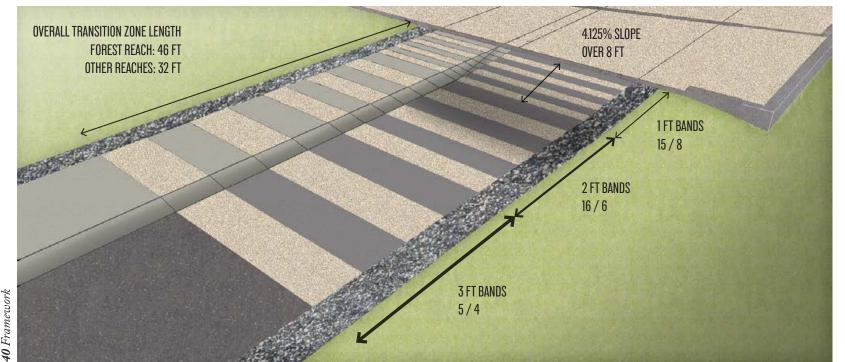
The nodes are wider than the trail itself, creating places of refuge for connecting trail users and carving out niches for seating, bicycle parking, and wayfinding devices. The paved surface of each mixing zone and overlook is defined by a fine exposed aggregate concrete surface crisscrossed by both wide bands of coarser exposed aggregate concrete and sawcut score joints. These bands and joints are pulled through the nodes as extensions of connecting pathways, the resulting weave of lines emphasizing the various vectors crossing and connecting to the BGT.

The edges of each node dissolve into the trail by way of transition zones. These transitions zones are comprised of repeated bands of mixing zone or overlook pavement, alternated with bands of trail pavements, whose width and spacing varies with their distance from the edge of the node edge. These barred transition zones serve to alert trail users - and in particular, cyclists - to mixing zone cross traffic and connecting traffic. They also allow for the gradeseparated trail section to ramp up to the tabled mixing zones.

The transition zones are consistent from reach to reach, excepting the Forest Reach. Here, due to the long, straight runs of trail and the likelihood that cyclists will be traveling at higher speeds, the transition zones are longer than elsewhere. Forest Reach transition zones are 46 feet long and composed of 15 one foot bands, 16 two foot bands, and 5 three foot bands; the remaining transition zones are 32 feet long and composed of 8 one foot bands, 6 two foot bands, and 4 three foot bands. In both instances, the bicycle trail ramps up to the mixing zone over the length of the 8 one foot bands closest to the mixing zone, negotiating the 4 inch curb height at a 4.125% slope. This ramping condition effectively tables the mixing zone relative to the bicycle path, alerting and slowing cyclists.



minor mixing zone



Ē *\$*0

overlook



Source: Burke Gilman Trail Design Concept Study, University of Washington, November 2012



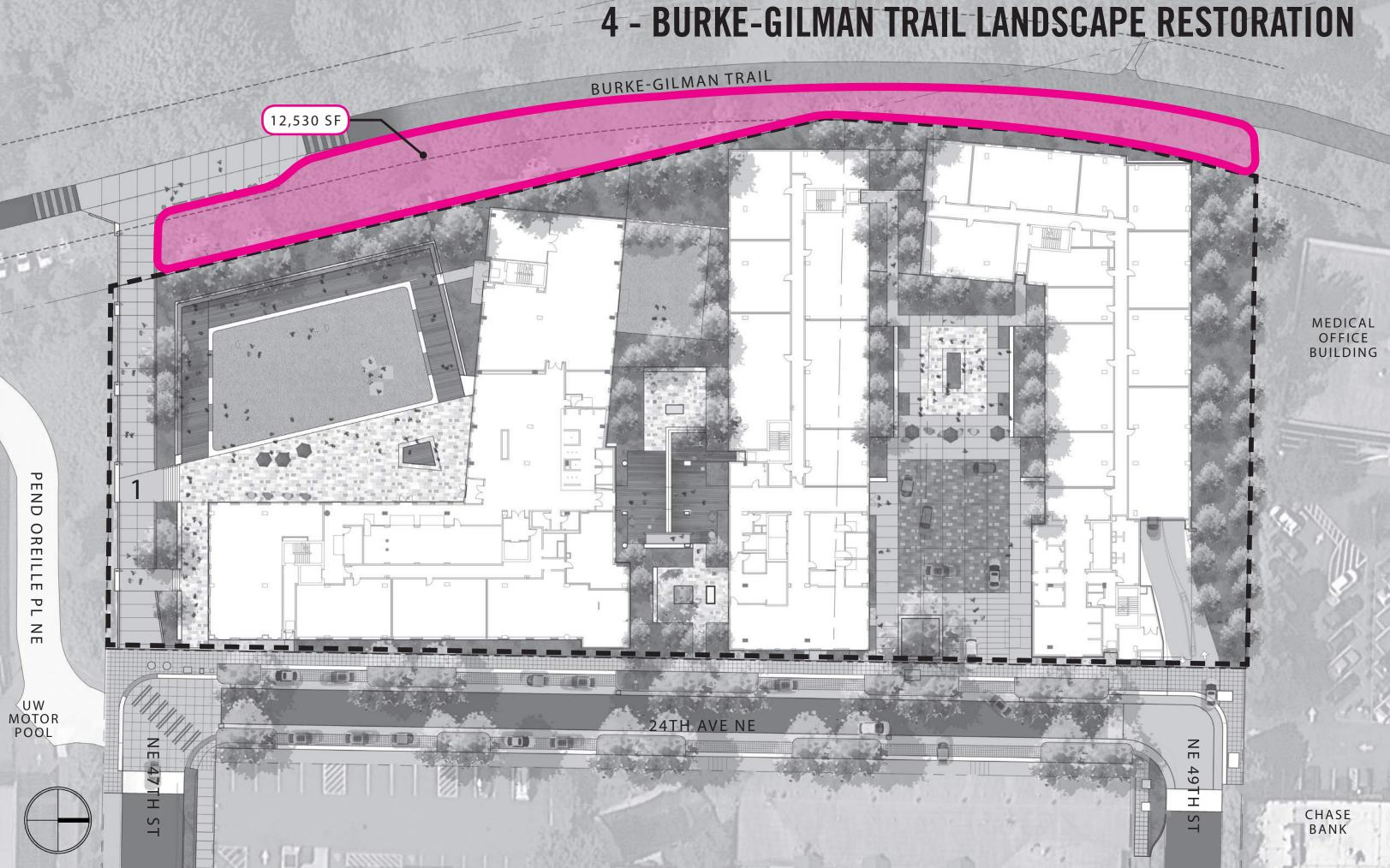
Burke Gilman Trail Amenity/Connector at Children's Hospital

Burke Gilman Trail Amenity/Connector at Children's Hospital



BURKE-GILMAN TRAIL





4 - BURKE-GILMAN TRAIL LANDSCAPE RESTORATION

Description:

Removal of invasive plants and native plant restoration along Burke-Gilman Trail

Who we are working with + Approvals:

- SPR & SPU for permits and approvals
- Green Seattle Partnership & Forterra (Joanna Nelson) for partnership / funding amount

Metrics:

- 12,530 sf of area restored landscape
- Self-performed or \$15,000 contribution to Green Seattle Partnership
- Includes funds for maintenance

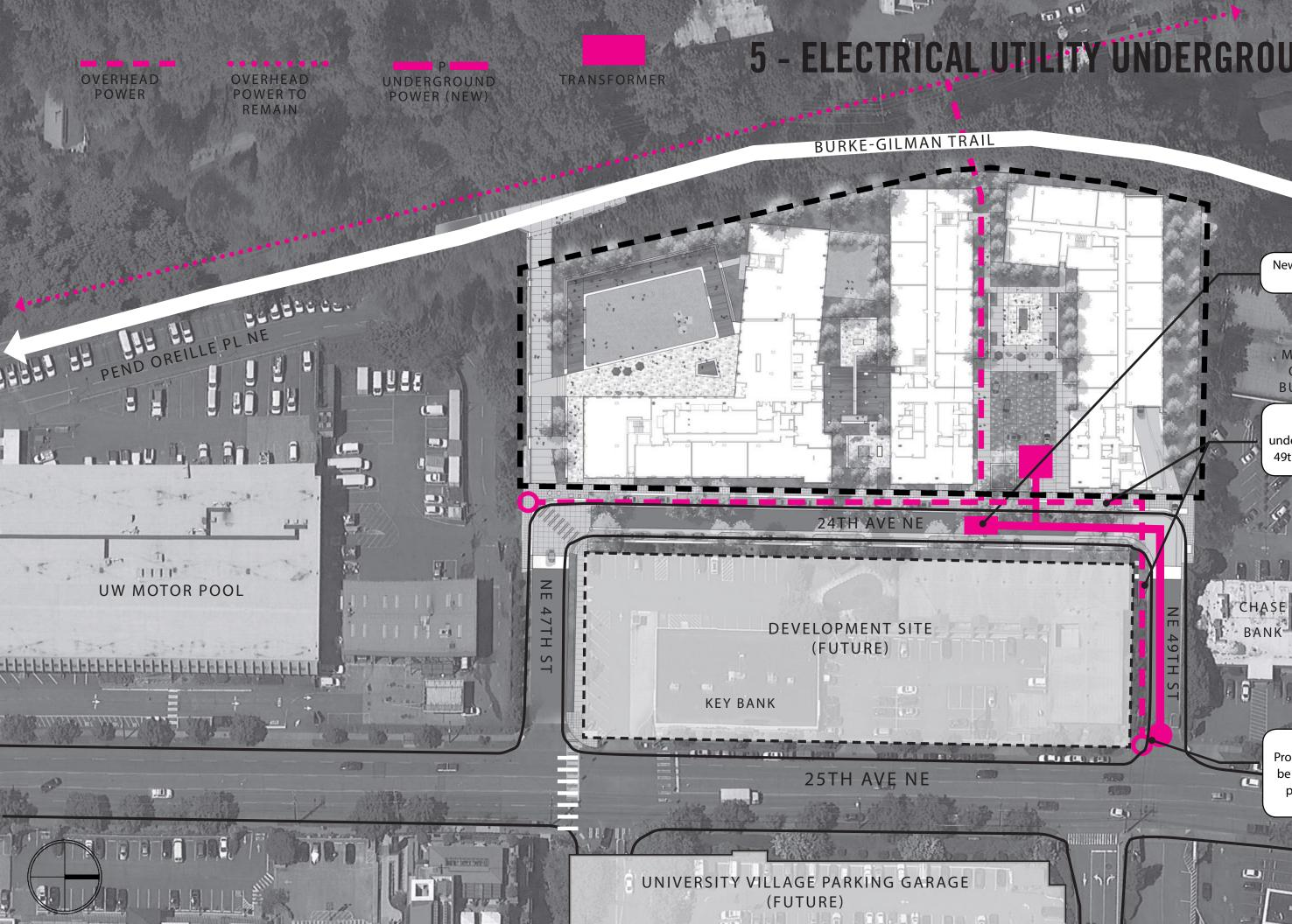
4 - BURKE-GILMAN TRAIL LANDSCAPE RESTORATION











New transformer on 24th ave.

11- 71

MEDICAL OFFICE BUILDING

CHASE

BAN

111)

0

49TH S

(and

2.0

4

Lines will be undergrounded along 49th st and 24th ave

Proposed project will be fed from existing pole on 25th ave

Kh

Description:

Existing overhead power across Burke-Gilman Trail will be re-routed from East and underground to enhance system reliability

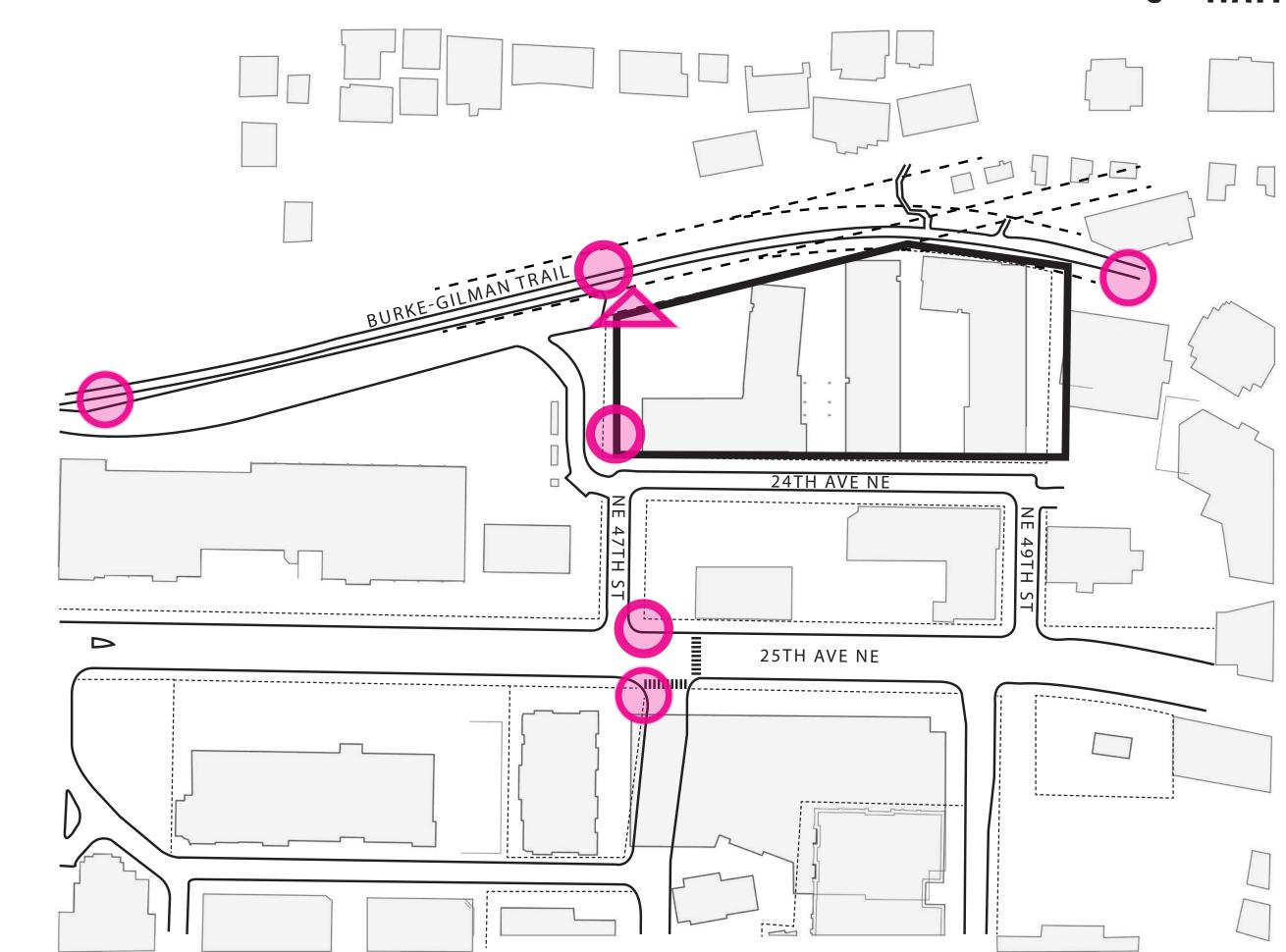
Who we are working with + Approvals:

• SCL & SPU, adjacent property owners, Greystar

Metrics:

• 960 LF of Powerline undergrounding

5 - UTILITIES



6 - WAYFINDING

Description:

Pedestrian/bicycle wayfinding signs in project vicinity and information kiosk at Burke-Gilman Trail Connector

Who we are working with + Approvals:

- SDOT to confirm city wide wayfinding program updates
- Community groups to location of signs and info kiosks

Metrics:

- 6 wayfinding signs
- 1 information kiosk

6 - WAYFINDING



6 - WAYFINDING



DRAFT PUBLIC BENEFIT MATRIX

PUBLIC BENEFIT	DESCRIPTION	PROPOS
1 Burke-Gilman Trail Connection (including 47th Ave ROW Enhancements)	Connection for bikes and pedestrian from BGT to NE 47th St to 25th Ave NE	3,960 SF
	Burke-Gilman Trail connection within property	3,960 SF
	Bollards	2
	Pedestrian scale lighting	5 Fixtures
	Plantings and trees	500 SF, 4 Trees
2 Enhanced ROW Improvements (24th Ave NE and NE 47th St)	24th Ave NE Curbless street per SDOT's street typology	26,700 SF
	Surfacing to SDOT standards	16,716 SF
	Planting area	1,700 SF additional
	Street trees	6 additional trees
	Street Lighting	1 additional light
	47th Ave NE ROW enhancements (north side) for bikes/peds between NE 24th St & NE 25th St	2,380 SF
	Sidewalk	960 SF
	Planting area	660 SF
	Street Trees	4
3 Burke Gilman Trail Amenities	Trailside amenities located near the south connection to the BGT	2,160 SF
	Concrete surfacing at amenity and trail	2,160 SF
	Benches	3
	Water fountain / water bottle fill station	1
	Bike fix-it station	1
	Split-rail Fencing	60 LF
	Trash/Recycling Receptacles	1 ea.
4 Landscape Restoration	Landscape restoration adjacent to the Burke Gilman Trail	12,530 SF
	New native landscape plantings in SPR property	4,930 SF (Approx)
	New native landscape plantings in SPU property	7,600 SF (Approx)
	Maintenance agreement	1
5 Utility Undergrounding	Powerline Undergrounding	960 LF
6 Wayfinding	Wayfinding signs	6
	Information Kiosk	1

DSED BENEFIT	CODE REQUIRED
	Not required
al planting	Minimal 24th Ave NE Frontage Improvements
	Not required
)	Not required
	Not required
	Not required