

## Comprehensive Plan Update



## What is the Comprehensive Plan?

20-year vision

Guides growth & service provision

Helps protect regional resources





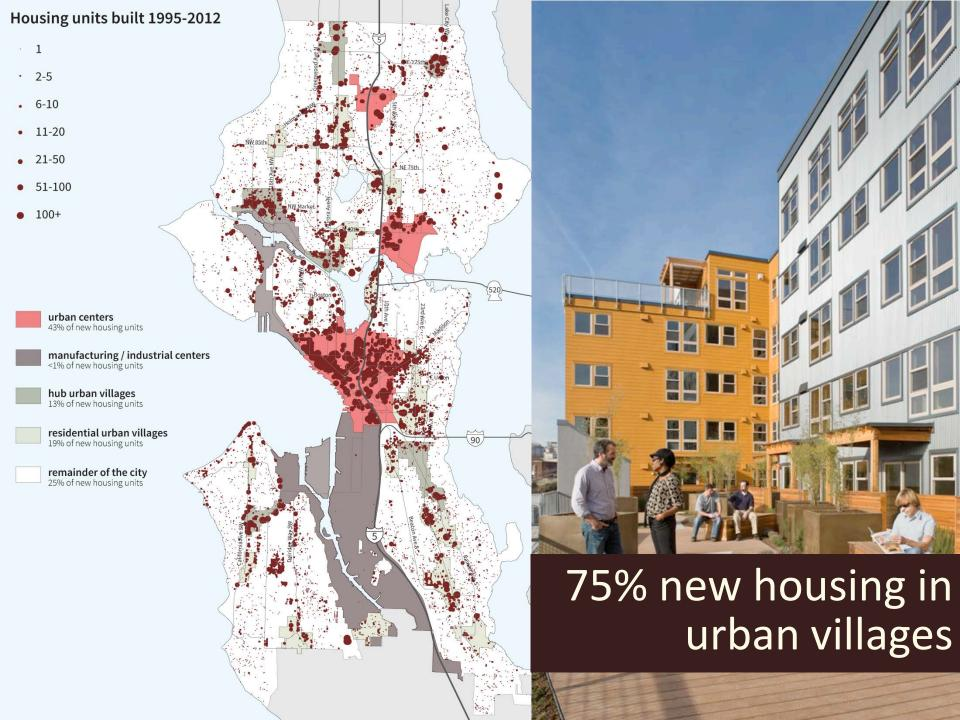
## What is the Urban Village Strategy?

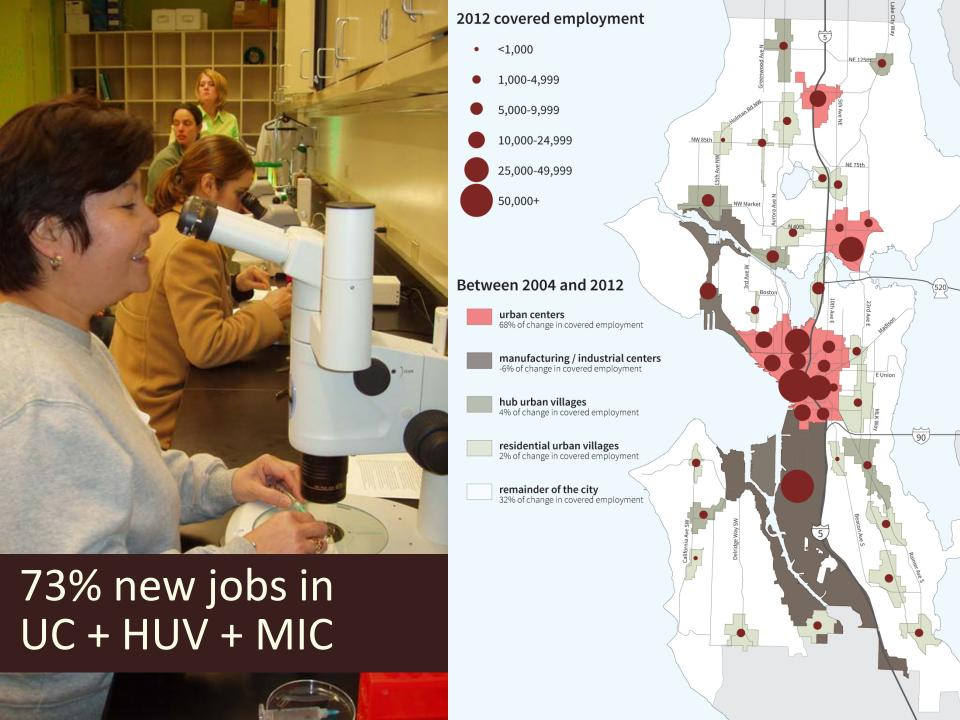
# Grow in designated places:

- 6 urban centers
- 6 hub urban villages
- 18 residential urban villages
- 2 manufacturing and industrial centers









## Investing in the Plan

### **Affordable Housing**

\$145 million for 2,000 units

### Libraries

\$291 million for 4 new and 22 renovated libraries

### **Community Centers**

9 new and 5 renovated centers

#### **Parks**

\$346 million in two levies (Pro Parks, Parks and Greenspace)

## Neighborhood Business Districts

\$3.8 million for 19 districts

#### Infrastructure

\$300 million *Bridging the Gap* levy funds for development and repair of transportation infrastructure such as sidewalks, stairways, bridges, and street trees





## Seattle 2035

An Update to Seattle's Comprehensive Plan

### What is Seattle 2035?

- A citywide conversation about how Seattle may grow
- Major review of existing plan
- Coordination and collaboration with City departments and Seattle Planning Commission







## Seattle 2035 Schedule





## Public Engagement Phases

#### **Attract Attention 4Q 2013**

• Lectures, panels, partner events

#### Get Engagement 1Q-2Q 2014

- Partner Events + Open House (Jan 30, Feb 20)
- Citywide Community Workshop Guiding Principles (March 3)
- Citywide Community Meeting Planning Alternatives (March 24)
- Online Engagement re: Alternatives (March)
- Citywide Community Workshop Key Directions (June)
- POEL trainings

#### Maintain Interest 2Q-3Q 2014

- Lectures, panels, presentations, partner events
- More Stakeholder Outreach
- POEL community meetings

#### **Review and Comment 4Q 2015**

- Public Hearing DEIS (November)
- Citywide Community Meeting Draft Plan (December)

#### Adopt and Celebrate 1Q-2Q 2015

- Public Hearing Draft Plan (April)
- Community Celebration Plan Adoption (June)



## Planning Alternatives

For Discussion and Study in the EIS

## Planning Alternatives

### By 2035...

- 120,000 more people
- 70,000 more households
- 115,000 more jobs

### Three alternatives proposed for study

- Urban Center Focus
- **Urban Village Focus**
- Transit Focus

Seattle's urban centers, urban villages, and light rail routes Elliott Bay manufacturing / industrial centers urban centers existing light rail outside centers & hub urban >>> planned light rail villages villages potential new urban existing & planned village locations light rail stations urban villages

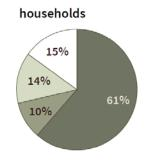
alternative 3

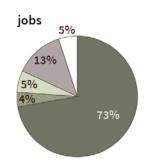
#### Draft Alternatives for Study in the Environmental Impact Statement

#### Alternative 1: Urban Center Focus

Most growth would be encouraged in our urban centers: Northgate, University District, Downtown, Uptown, South Lake Union, and Capitol/First Hill.

- More households and jobs would go in these locations than over the past 20 years.
- Most new households and jobs would be located in buildings 6 or more stories tall.
- · Would help advance the regional growth strategy.

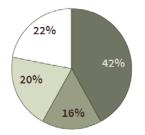


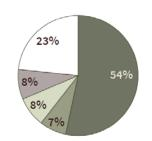


#### Alternative 2: Urban Village Focus

More growth would be encouraged in urban villages, such as Columbia City, Lake City, Crown Hill, Morgan Junction, Fremont, and Eastlake.

- Closest to how household growth has been over past 20 years, but more jobs would go to villages.
- Many new households and jobs would be in mixed-use buildings and apartments about 4-6 stories tall.
- · Would help strengthen neighborhood business districts.

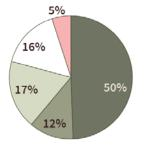


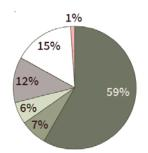


#### **Alternative 3: Transit Focus**

Growth would be encouraged around our existing and planned light rail stations in the Rainier Valley, Capitol Hill, the University District, Roosevelt, and Northgate.

- New urban villages would be located around the I-90 and NE 130th Street stations.
- · Some village boundaries around light rail stations would expand.
- Taller buildings would accommodate households and jobs in urban centers while smaller buildings would be in other locations.
- · Would take advantage of regional transit investments.







## Policy Review

## Plan Style & Format

- More accessible and usable for public and policy makers-
- Relationship to other regional, county and City plans
- Increase clarity, reduce redundancy, and ensure relevance
- Electronic document and format Council Resolution 31370, May 2012
- Lighter fewer policies, more succinct policies
- Understandable reduce jargon, use plain talk
- User-friendly easy to navigate, eliminate duplication, consider using crosswalk charts
- Lively more photos and graphics



### Plan Structure

- I INTRODUCTION
- II ELEMENTS
- **III NEIGHBORHOOD PLANS**
- IV APPENDICES
- **V** FUTURE LAND USE MAP

#### INTRODUCTION

- Purpose
- Background & Trends (including more regional context, and key changes anticipated)
- Relationship to other plans
- Vision (including core values)
- Metrics (8-10 key measures)
- Summary of Implementing Plans

#### II ELEMENTS

- Urban Village Strategy
- Economy
- Environment
- Society (Human Development and Cultural Resources)
- Land Use
- Transportation
- Housing
- Capital Facilities
- Utilities
- Container Port





### **Element Structure**

#### Introduction

### Section/Topic 1

- Discussion (optional)
  - ➢ Goal
    - Policy
    - Policy

- Fewest number of topics.
- Succinct titles.
- Must include both goals and policies.
- Avoid overarching goals & policies that apply to more than one topic.
- Keep topic discussion very brief.



## **Existing Goals & Policies**

### See Handout



## Initial Thoughts on Update

- Keep broad urban forestry goals in Environment and specific goals in other elements
- Canopy cover goal not reflective of public process and inconsistent with UFSP
- Updated UFSP vision could be better reflected
- Canopy cover assessment policy may be too specific
- Interrelated nature of trees, vegetation, soils, low impact development strategies could be better articulated
- Industrial landscaping standards need to be considered
- Tree policy approach focused on individual large trees



## Stay Involved

Visit us at http://2035.seattle.gov
Like us on Facebook www.facebook.com/SEA2035
Follow us on Twitter @Seattle2035
Join our listserv

Let's talk on 2035.seattle.gov

March: Guiding Principles

April: **Growth Alternatives** 



