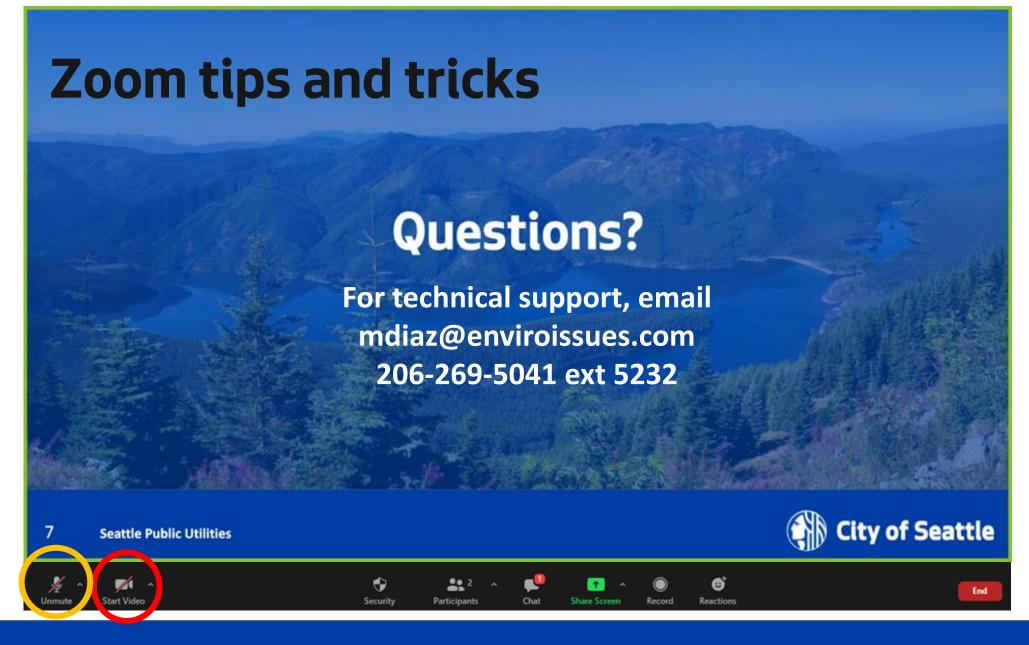
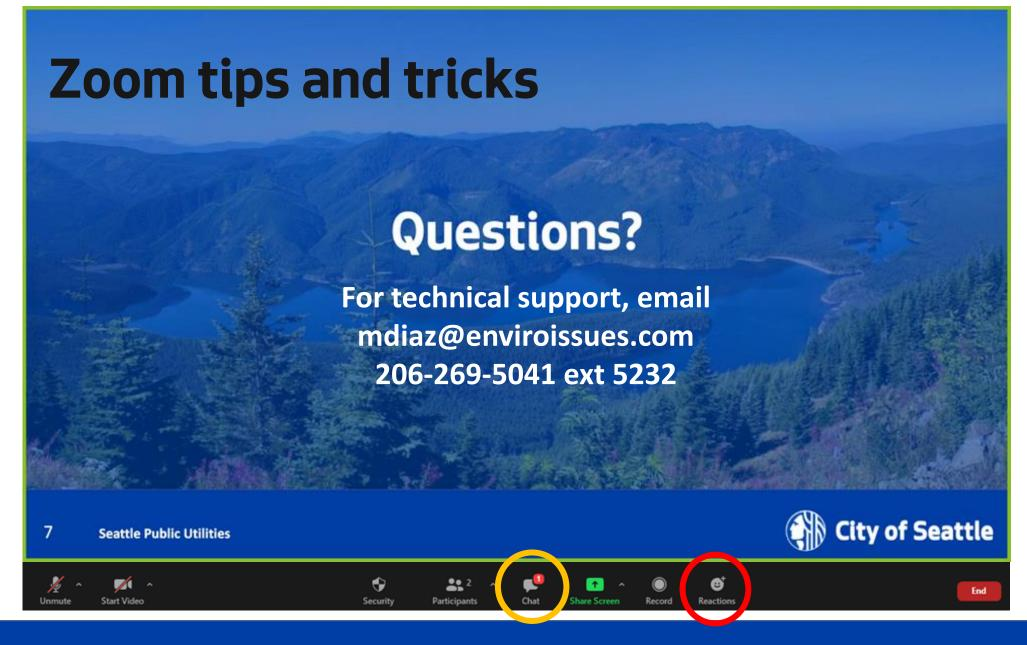


May 11, 2022











#### Welcome





#### **South Fork Tolt Dam**

- Earth fill dam, provides 1/3 of region's water
- Seattle City Light hydroelectric facility
- ~11 river miles to nearest homes
- ~14 river miles to Carnation
- 24/7 monitoring, daily inspections/readings
- Safety and security, emergency action plans



#### **Meeting Agenda**

- Welcome (Alex Chen, Seattle Public Utilities)
- Project Overview (Josh Campbell, Seattle Public Utilities)
- Community Emergency Preparedness (Lisa Sargent, King County Emergency Management)
- Siren System, Signage, Other Project components (Joe Blaschka, ADCOMM)
- Upcoming Project Activities (Josh Campbell, Seattle Public Utilities)
- **Next Steps** (Josh Campbell, Seattle Public Utilities)
- Questions and Comments



#### Update since Dec 15 community meeting

- Obtained all licenses for siren replacement
- Completed final purchasing with siren system vendor
- Incorporated final design into construction schedule
- Started construction for the new siren system
- Seeking jurisdiction approval for static signage design and locations
- Monitoring siren system during weekly tests
- Collaborating with Carnation officials and King County Emergency Management

#### Community Feedback & Key Insights

- 1. Additional signage to support evacuation
- 2. Warning system accessibility and reliability
- Flexible siren tone and verbal message
- 4. System improvements as quickly as possible
- 5. Emergency preparedness









### King County Emergency Management

#### **Jared Schneider**

Emergency Management
Program Manager — Hazard
Mitigation
jaschneider@kingcounty.gov
206-205-4027

**Lisa Sargent** *AmeriCorps Fellow* 



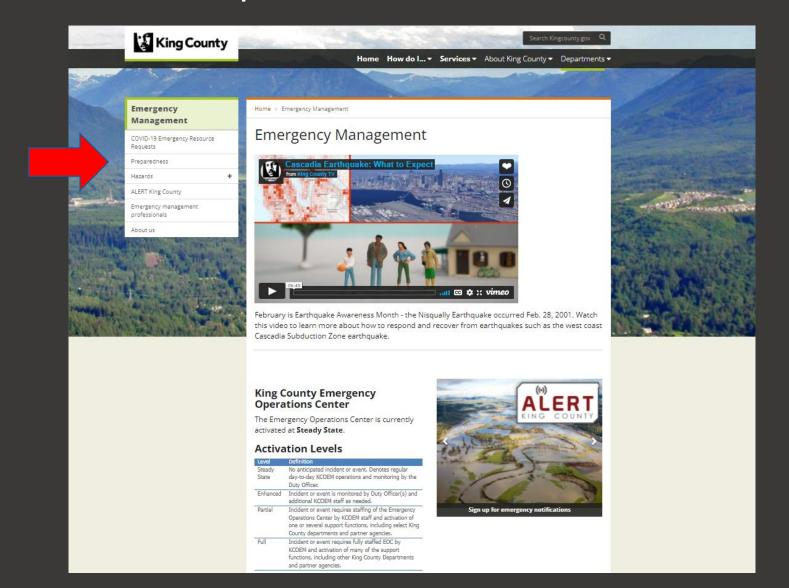
• **GET A KIT**. Gather extra supplies for your home, office, vehicle, school, etc. and prepare.

 MAKE A PLAN. Know what to do/where to go if you get an alert or hear the sirens.

• BE INFORMED. Sign up for ALERT King County.

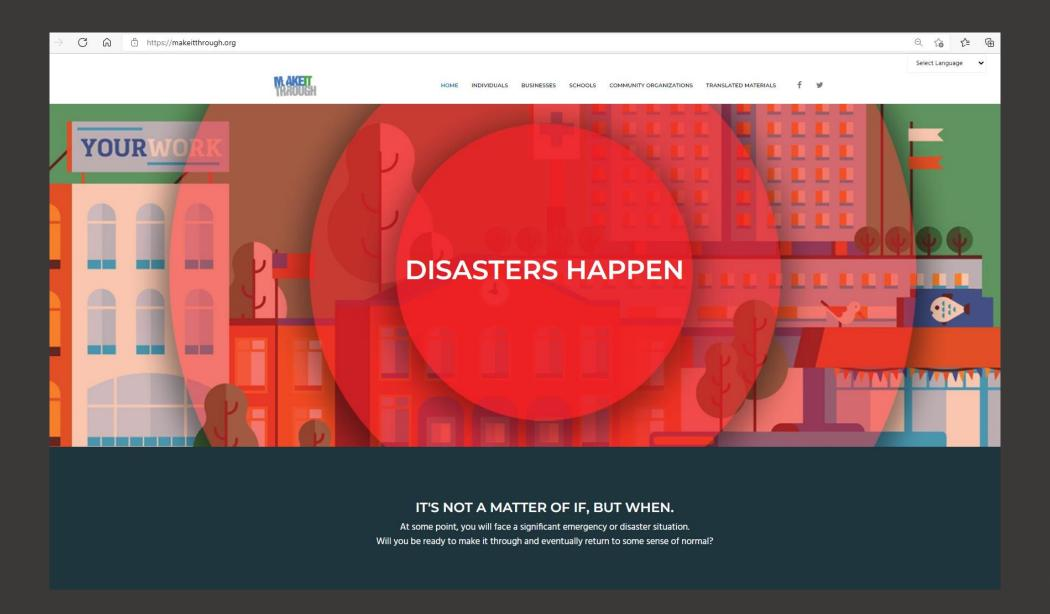


## WWW.KINGCOUNTY.GOV/PREPARE Click on "Preparedness" on the left-hand side



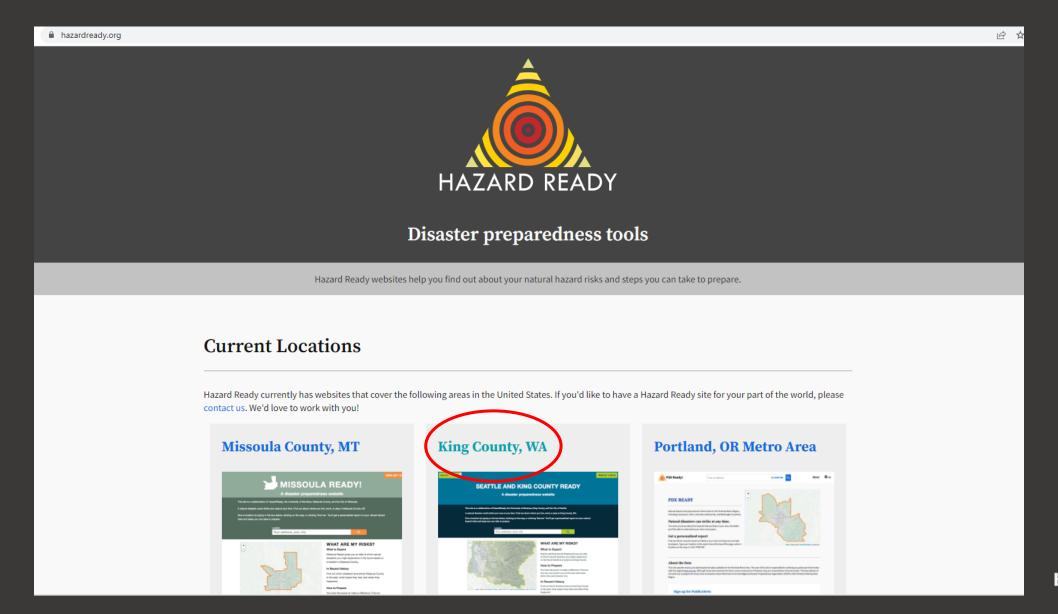


#### WWW.MAKEITTHROUGH.ORG





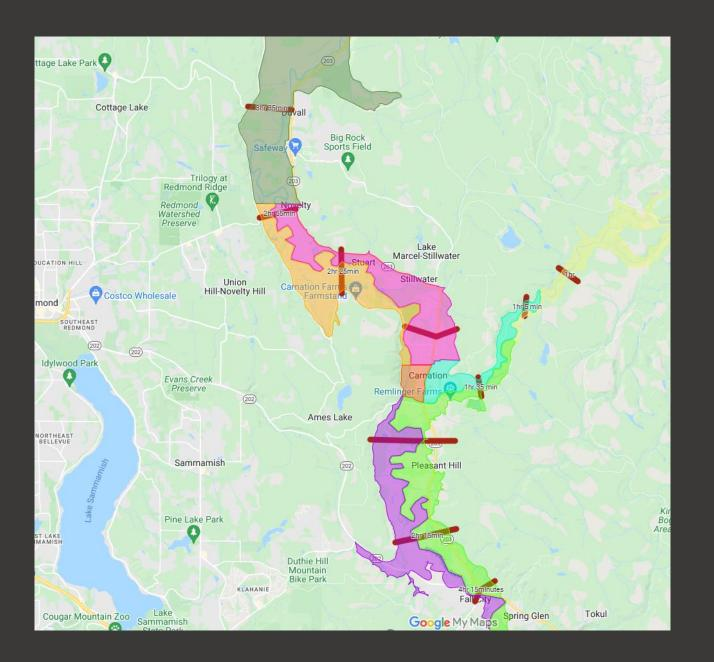
#### WWW.HAZARDREADY.ORG





# South Fork Tolt Dam – Inundation Map

- kingcounty.gov/dams
- Click on Dam
   Inundation Areas
- Click on the small square in the grey header to enlarge the inundation map
- Zoom in







#### Get notified by:

- Text
- Call
- Email

Sign up at:

www.kingcounty.gov/alert

or

Text "ALERTKC" to 99441

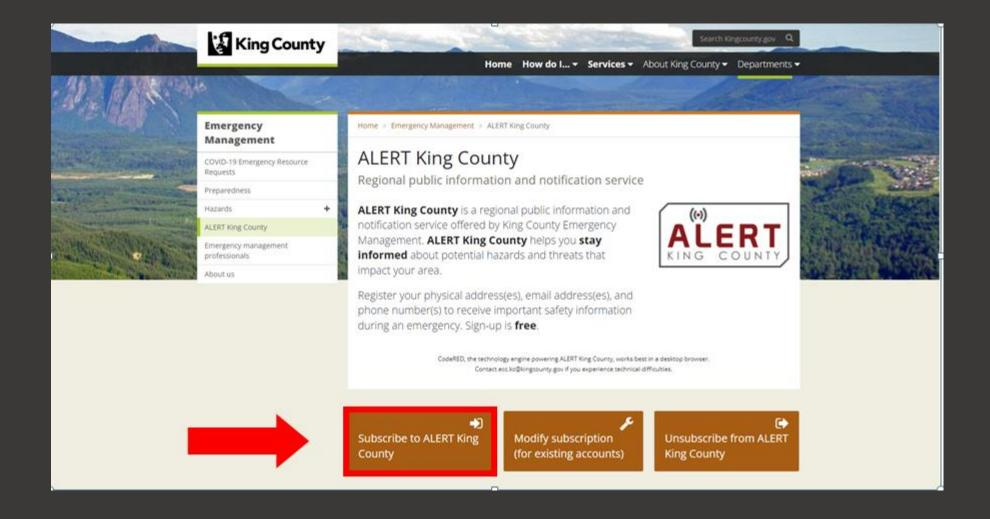
or

Follow the QR code





#### To sign up for alerts: WWW.KINGCOUNTY.GOV/ALERT





- **GET A KIT**. Gather extra supplies for your home (or anywhere else you spend time) and prepare. www.kingcounty.gov/prepare www.makeitthrough.org www.hazardready.org
- MAKE A PLAN. Know what to do/where to go if you get an alert or hear the sirens. See websites above and www.kingcounty.gov/dams
- **BE INFORMED**. Sign up for ALERT King County. www.kingcounty.gov/alert or text "ALERTKC" to 99441






#### **Project Goals**

- Replace and improve outdated siren and system components
- Add redundancy, resiliency, and reliability
- Add digital highway message signs and static evacuation route signs
- Listen and respond to community needs and suggestions





1Q21

2Q21

3Q21

4Q21

1Q22

2Q22

3Q22

4Q22

**Engagement and collaboration** 

Quarterly community meetings & City Council updates

Design review meetings with Carnation

Siren replacement project

Design

Permits & Incorporate Final Design

Construction

Other project components\*

Design

**Permits** 

Construction



<sup>\*</sup>Digital highway message and static evacuation signs, additional sirens, microwave link and data network improvements



#### Siren and Signage improvements

- Replacing 4 outdoor sirens and 4 indoor
- Moving one outdoor siren
- Adding one siren in east Carnation
- End of 2022
  - 2 outdoor sirens, 8 digital message signs
  - Static evacuation route signs along evacuation routes
- Adding 2 language alert voice messages and tones





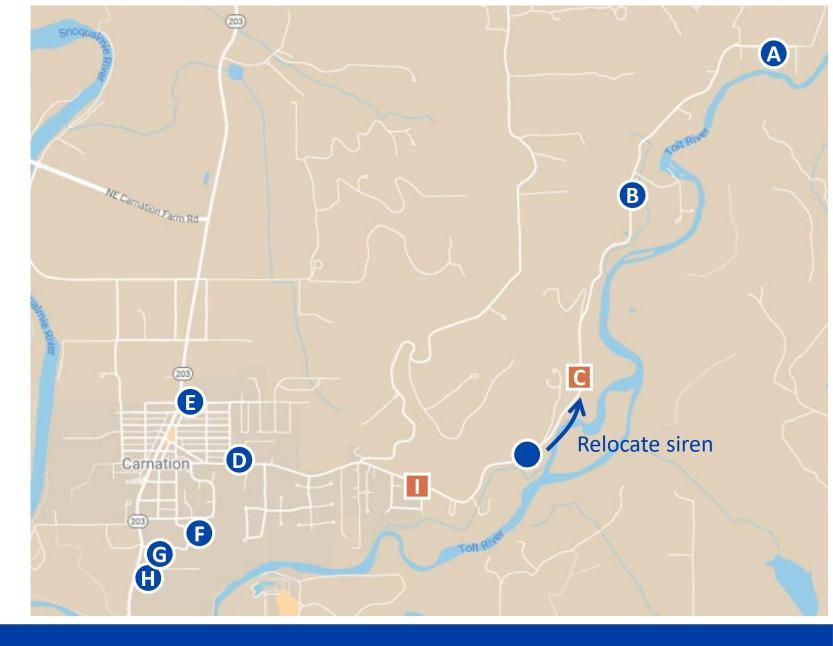
#### **Strobe Lights**

- Non-blinding light
- Indicate the siren is activated

#### Recap

#### **Siren Locations**

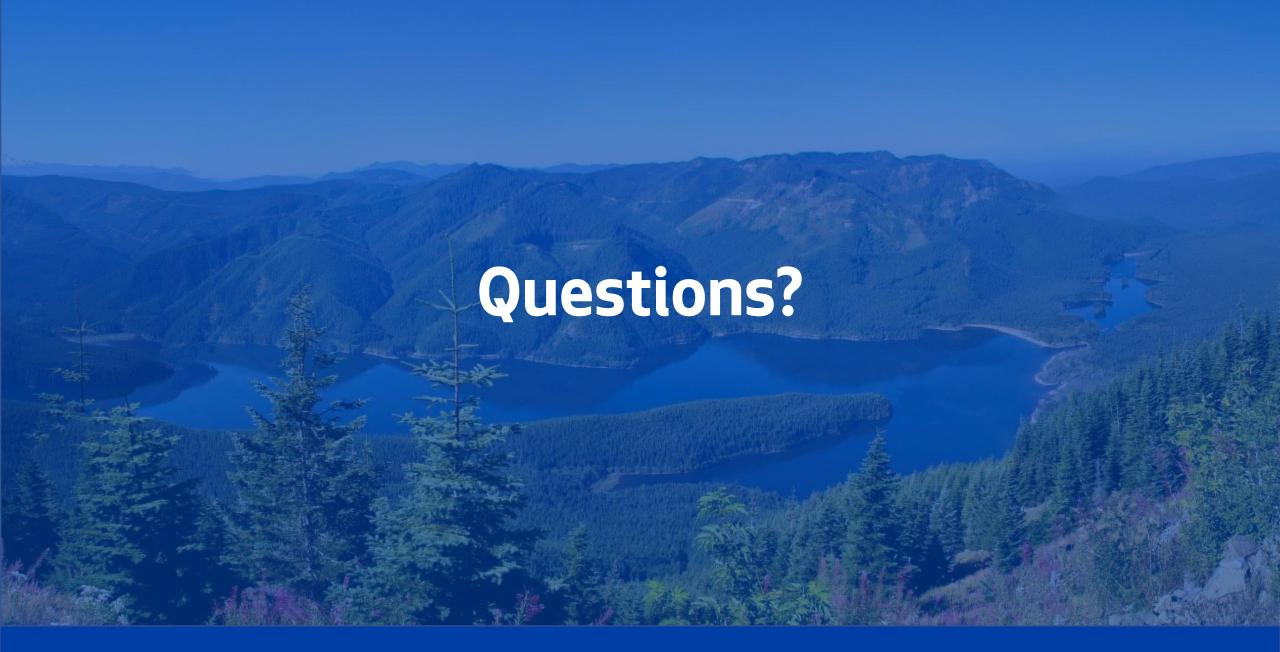
- Existing Sirens
- New Siren
  - NE Tolt River Road and 334<sup>th</sup> Ave NE
- C Siren "C" will move northeast along the Tolt River Road.



#### **Alert Tones and Languages**

- Voice with tone
  - English
  - Spanish (U.S. Census >10% of population)
- Tone alerts
  - Test tone
  - Evacuate tone







#### Sign Examples

#### Digital highway message sign example

- Tells people to evacuate in a dam break
- Brief, large text for drivers
- Pre-programmable



#### **Static evacuation sign example**

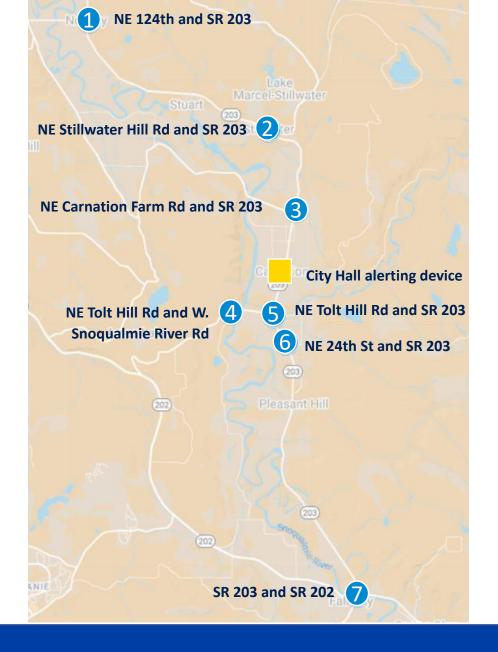
- Marks evacuation route
- Not digital or programmable





# Digital Message Sign Locations

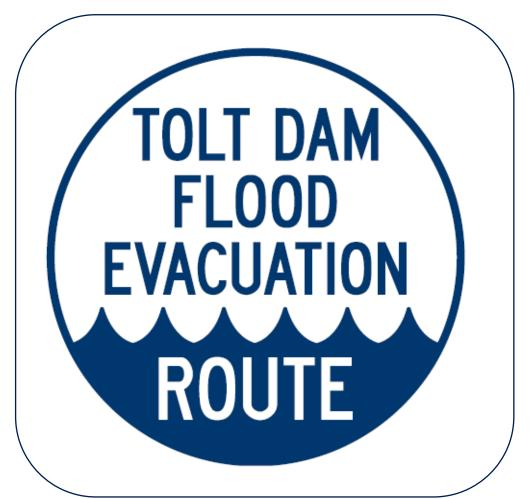
- New Digital Sign
  - 1. NE 124<sup>th</sup> and SR 203
  - 2. NE Stillwater Hill Rd and SR 203
  - 3. NE Carnation Farm Rd and SR203
  - 4. NE Tolt Hill Road and W. Snoqualmie River Rd
  - 5. NE Tolt Hill Road and SR203
  - 6. NE 24th St and SR 203
  - 7. SR 202 and SR 203
- New City Hall Alerting Device






#### **Static Message Signs**

- Adding 70 signs
- Locations set in coordination with WSDOT, Cities of Carnation and Duvall, King County Roads
- Signs are part of King County Evacuation Plan and along designated evacuation routes







#### What to Expect: Construction in May

- Similar to other utility pole work
- Possibly some evening and weekend work
- Existing siren systems will still work during construction
- Old system removed after new system installed and operating
- 5 outdoor and 4 indoor siren sites

#### What to Expect: Testing the New Sirens

- Planning testing and commissioning
- Following construction, alert testing will occur in June
- Testing will be between 8am and 5pm
- Audio preview



#### **How You Will Be Notified**

- Ways that we'll keep you informed
  - SPU Project Website
  - City of Carnation website
  - City of Carnation's Social Media
  - Mailer
  - Email
- Sign up for project updates:
  - seattle.gov/utilities/toltsirenproject
- We want to hear from you!

#### **Next Steps**

- Advance design for the second phase, other project components
- Procure static evacuation signs
- Continue updating community

#### **Stay Connected**

- Project website: <a href="mailto:seattle.gov/utilities/toltsirenproject">seattle.gov/utilities/toltsirenproject</a>
- ALERT King County: kingcounty.gov/alert
- Tolt inundation area map: kingcounty.gov/dams
- Josh Campbell, SPU Project Manager

```
Josh.Campbell@seattle.gov (206) 684-5257
```

