ST3 WSBLE City Planning Work Group

Seattle Planning Commission November 18, 2021




Agenda

- Project overview
- What guides our work
- City WSBLE structure
- Planning Work Group
 - Station Context Planning
 - Station Area Planning & Equitable Transit Oriented Development
- FTA TOD Grant work program

Vera Giampietro, OPCD

WSBLE Planning Work Group Lead for the City of Seattle







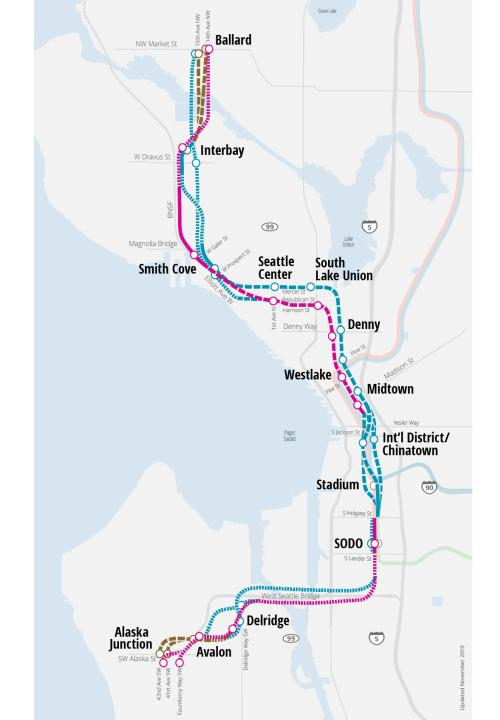




DEIS Alternatives

- Preferred Alternative
- Preferred Alternative with Third Party
 Funding
- —— Other Alternative

- — Tunnel
- ····· Elevated
- At-grade



- Vision of a thriving, equitable city connected by a world class transportation system.
- Guiding Principles and RET Outcomes, developed in partnership with community and Sound Transit

Seattle's Guiding Principles

Dependable Transit

Support efficient and reliable light rail service to your neighborhood that gets you where you need to go.

Vibrant Communities

Create opportunities for affordable housing and businesses located near stations that support your diverse community with more places for you to live, work, and shop.

Climate Action

Reduce our dependence on cars and give communities real, clean energy alternatives for transportation that reduces our impact on the changing climate.

Equity

Race and social justice is the foundation for City decision-making on light rail expansion.

Joint RET Outcomes

Advance environmental and economic justice to improve economic and health outcomes for communities of color.

Enhance mobility and access for communities of color and low-income populations.

Create opportunities for equitable development that include expanding housing and community assets for communities of color.

Avoid disproportionate impacts on communities of color and low-income populations.

Create a sense of belonging for communities of color at all stations, making spaces where everyone sees themselves as belonging, feeling safe, and welcome.

Meaningfully involve communities of color and low-income populations in the project.

Joint Community RET Outcomes

CID Outcomes

- Limit harmful impacts
- Maximize connections for all users
- Develop and implement 100year vision for the station

Delridge Outcomes

- Connect communities to the south through transit integration at the station
- Promote equitable transitoriented development that serves the community

Roles



- Evaluate potential alignment and station locations.
- Conduct planning, environmental review, and design of the light rail system.
- Build and operate new light rail system.

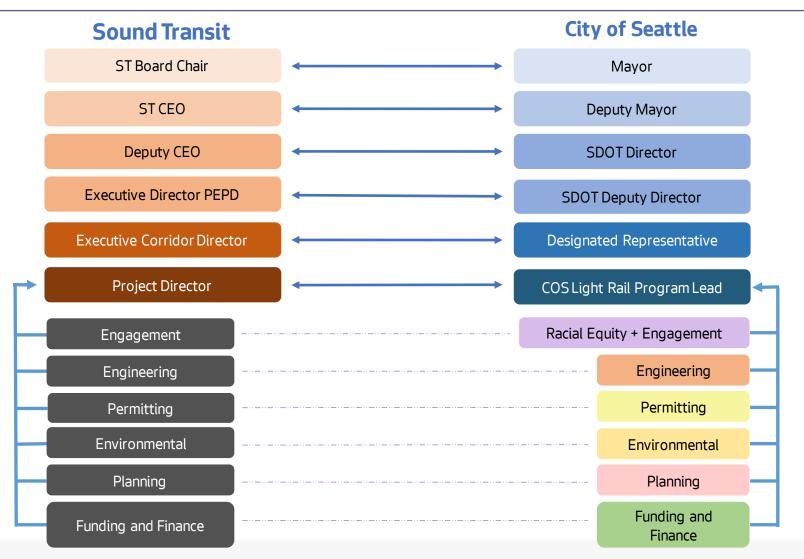
Center racial equity for better outcomes

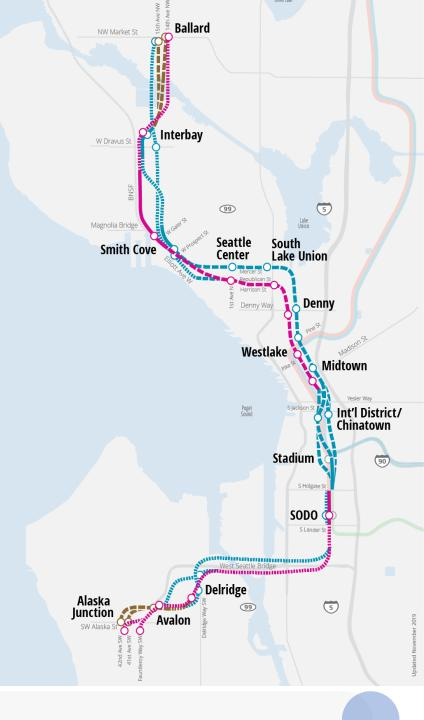
Co-planning stations with communities



- Mayor Jenny Durkan & Councilmember Debora Juarez sit on the Sound Transit Board that will make final decisions.
- Plan for housing, economic development, and open spaces to support thriving neighborhoods around new stations.
- Review project for design quality and City policy compliance
- Issue permits to Sound Transit to build stations and track
- Serve as a cooperating agency under NEPA, assisting with environmental review

Project Organization





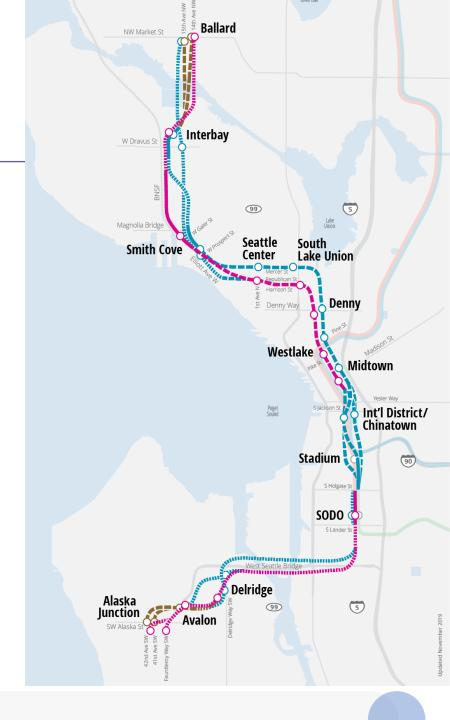
City Planning Work Group

Interdepartmental Work Group

- Led by OPCD
- Supported by SDOT, DON, OH, SDCI, Parks, utilities, Fire, and others

Core Functions

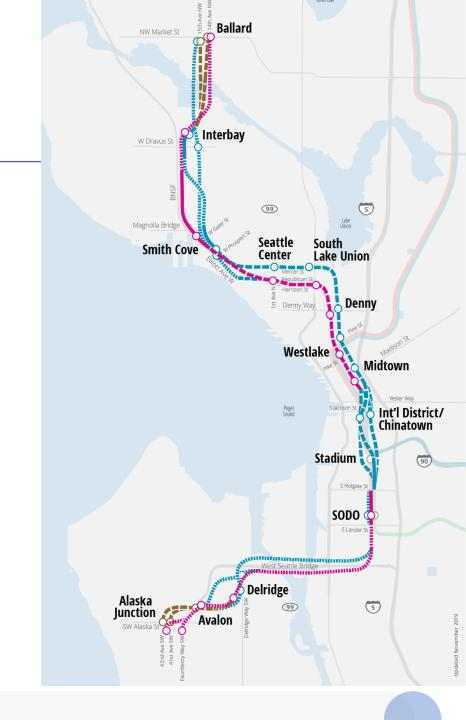
- Station Context Planning
 - Designing the station and its immediate context
 - Co-Planning & Station Context Framework
 - Developing regulatory tools and the project review process
 - Design Guidelines
- Station Area Planning
 - FTA Grant
 - Equitable Transit Oriented Development (ETOD)
 - Land Use & Zoning
 - Open space, public realm, and ROW planning and design



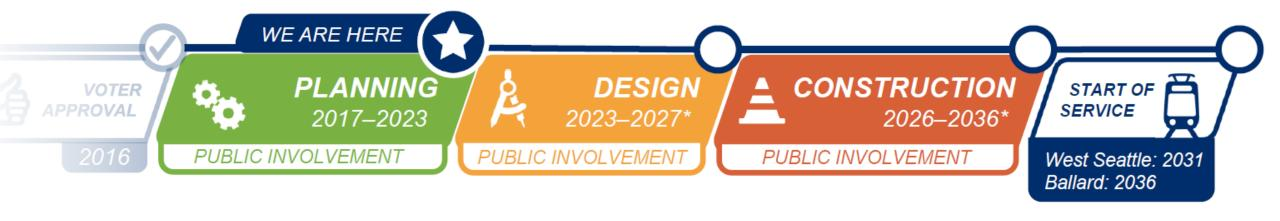
City Planning Work Group

Support Functions

- Racial Equity Toolkit
- Alternatives Analysis
- Reviewing & commenting on environmental analyses
- Partnering with other WSBLE Work Groups (Permitting, Engineering, Racial Equity & Engagement, Environmental)



Where we are



*not yet updated to reflect realignment

Near Term Timeline (Planning Phase)

Sound Transit project milestones

DEIS Publish + 90-day public comment period ST Board confirms or modifies Preferred Alternative

FEIS Publish

- Sound Transit Board selects a project to be built
- FTA Record of Decision
- City Council action to adopt alignment & station locations
- Updates to Transitway
 Agreement

2022

City
partnering
&
regulatory
activities

- Engaging communities alongside ST throughout DEIS to support mitigation discussion
- Reviewing DEIS and providing comment to Sound Transit
- Engaging communities
 to understand
 alternatives
 preferences

- Planning
- Engaging
 communities to
 gather input on
 station design
 approach, including
 Development
 Standards and
 Design Guidelines
- Advancing FTA grant work including ETOD strategy

- Advancing station design concepts alongside partner agencies
- Developing design concurrences
- Development
 Standards and
 Design Guidelines
 legislation adopted
 at Council

2024

Desian

 Begin to receive and process project permit applications



Station Context Planning & Station Area Planning

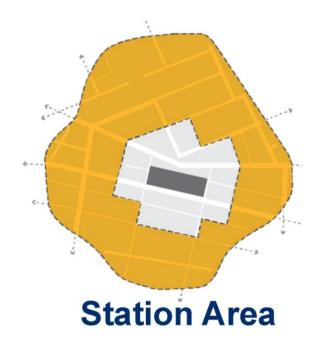
Station Context Planning

1-2 block radius around each station

Station Context

Station Area Planning

10-minute walkshed around each station



Station Context Planning & Station Area Planning

Station Context Planning

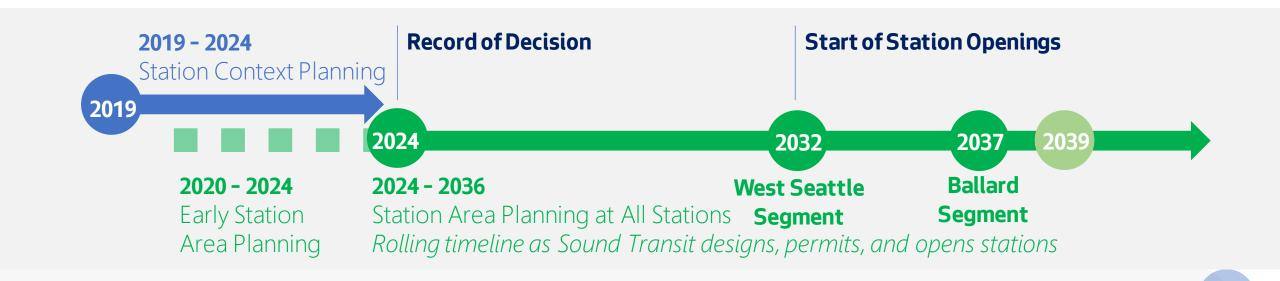
1-2 block radius around each station

Now through 2024

Station Area Planning

The 10-minute walkshed around each station

- Some early planning now
- Other areas begin planning at time of ROD



Station Context Planning



1-2 block radius

1. Planning with Sound Transit for optimal station siting and design

Sound Transit-led

Co-Planning with Sound Transit per City-ST Partnering Agreement (2017)

- Agency planners (City, County, Port) advise Sound Transit on:
 - Racial Equity Outcomes for station siting and design
 - Station access and transit integration
 - Station architecture, height, bulk, mass, and scale
 - Equitable Transit-Oriented Development
 - Economic & Community Development
 - Tradeoffs for station alternatives









1-2 block radius

1. Planning with Sound Transit for optimal station siting and design (cont'd)

- Public will review the <u>Station Context Framework Progress Report*</u> alongside DEIS and provide feedback
- Engagement by Sound Transit, City of Seattle, and KC Metro follows publication

*Additional reports published alongside the DEIS include a Racial Equity Toolkit Memo, a TOD Technical Memo, and a Non-Motorized Access Memo.

5th Ave



Station Context Planning



1-2 block radius

2. Developing regulatory tools and design guidance

City-led

Working alongside the project Permitting Work Group to develop:

- Alignment-wide Station Design Guidelines (to be shared with public for review in 2022)
- Alignment-wide Light Rail Development Standards
- Concurrence Agreements for site-specific outcomes

The City will engage community members and stakeholders during development of each deliverable.



Station Area Planning



10-minute walkshed

Planning for communities near transit

City-led

- Co-developed by community, individuals and organizations
- Coordinated with Sound Transit, King County Metro, Port of Seattle, other agencies
- Goals for racial equity, sustainability & climate change resilience, affordable housing & ETOD, community benefits, urban design & placemaking, station access & public realm, economic development, active transportation & transit integration



Station Area Planning



10-minute walkshed

Early Planning (2020/2021 onward)

RET Focus Areas

- Chinatown-International District (Jackson Hub)
- 2. Westlake (Westlake Hub)
- 3. Delridge (TBD)

Early Strategy Development (2020/2021 onward)

Industrial & Maritime Lands

- 4. Interbay
- 5. Smith Cove
- 6. SODO

Targeted Strategy Development (ROD [2024] onward)

Downtown stations

- 7. Midtown
- 8. Denny
- 9. South Lake Union
- 10. Seattle Center*

Community Planning (ROD [2024] onward)

Terminus stations

- 11. Ballard (partial IMS)
- 12. West Seattle Junction
- 13. Avalon

*Early planning location



FTA TOD Pilot Grant

OPCD awarded \$1.75 million FTA TOD Pilot grant for WSBLE in 2019

- Racial Equity Accountability
- Equitable Transit Oriented Development Framework
- Remnant Parcels Framework
- Station Access and Public Realm Strategy
- Community Involvement Task Forces

