

IMPROVING OUR COMMUNITIES

with Natural Drainage Systems (NDS) and Pedestrian Improvements

What are Natural Drainage Systems?


When it rains in the Delridge and Westwood neighborhoods, pollution from our streets runs into Longfellow Creek untreated. This is not healthy for the creek or for people. The good news is: there is something we can do.

Natural Drainage Systems consist of shallow depressions built in the roadway shoulder (the space between the street edge and the property line) and are filled with deep-rooted plants and spongy soils that temporarily hold and clean polluted stormwater from streets. These features capture and clean pollutants before they can reach Longfellow Creek.



Seattle Public Utilities (SPU) is planning to build natural drainage systems in your neighborhood in 2022. We are partnering with Seattle Department of Transportation (SDOT), Office of Arts & Culture 1% for the arts, and King County

Flood Control District.



Community benefits

Natural Drainage Systems offer multiple benefits to local neighborhoods and ecosystems, including:

- **Increased landscaping**
- **Lower risk of flooding**
- **Creation of habitat along our streets**
- Healthier creek ecosystems
- **Traffic calming**



Pedestrian improvements



The Levy to **MOVE SEATTLE**





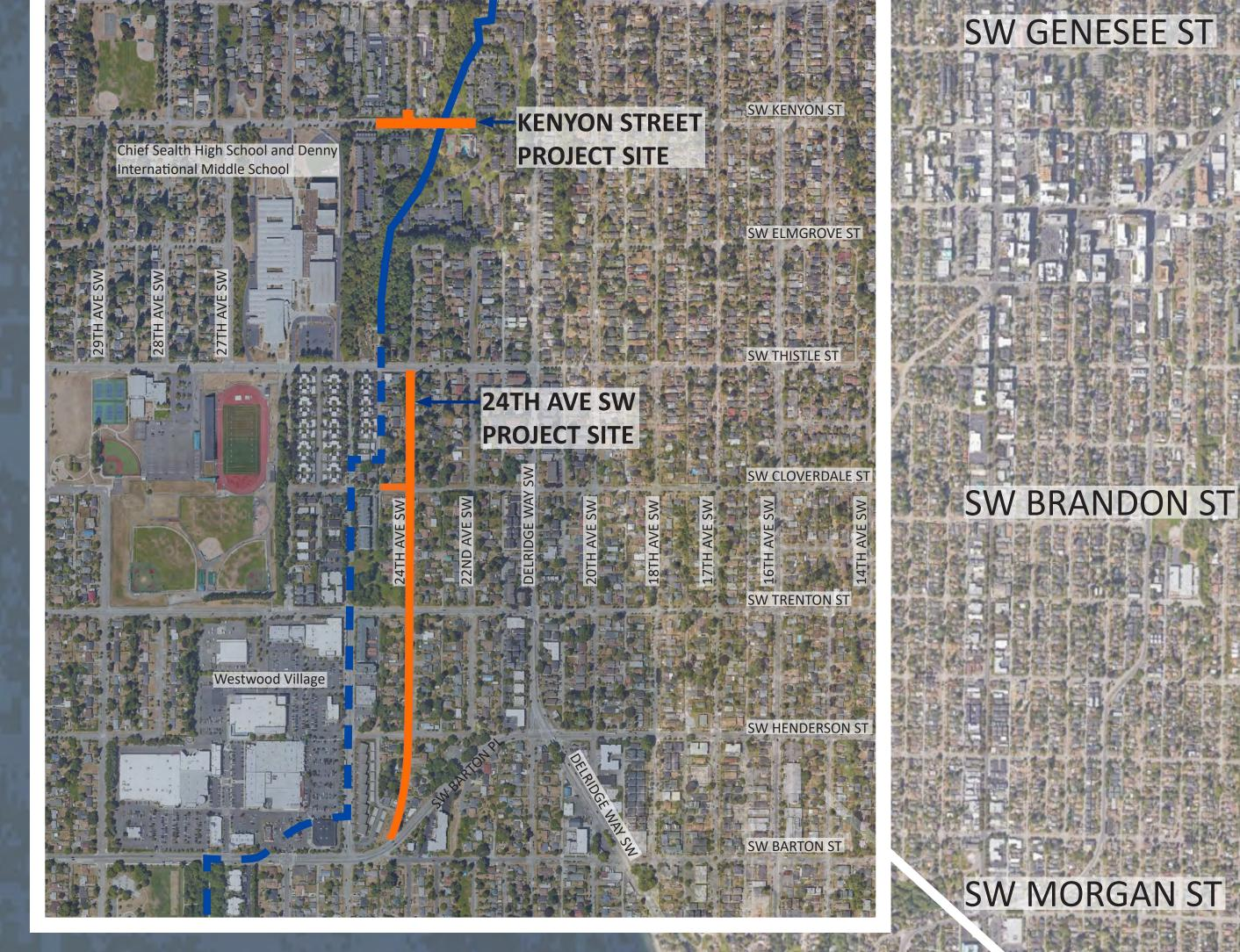
LONGFELLOW CREEK

Watershed Boundary

SYLVAN WAY PROJECT SITE

WEST SEATTLE BRIDGE





LONGFELLOW CREEK

Seattl

ONGFELLOW CREEK WATERSHED BOUNDARY

PUGET SOUND SALISH SEA

LEGEND

WATERSHED AREA **FLOWING INTO** LONGFELLOW CREEK

LONGFELLOW CREEK

LONGFELLOW CREEK (PIPED)

SYLVAN WAY NDS SITE

KENYON NDS SITE

SW HOLDEN ST SW KENYON ST

SW THISTLE ST

SW CLOVERDALE ST

SW TRENTON ST

SW HENDERSON ST

SW BARTON ST

ROXHILL

SW ROXBURY ST

PROJECT AREA



City of Seattle

The Levy to M©VE SEATTLE Q Q Q Q Ø Ø Ø

LOOD COUNTY


FINAL DESIGN

WHAT TO EXPECT How a typical NDS planting installa



How a typical NDS planting installation changes over time







NEWLY PLANTED

~1 year

BEFORE

GROWING

- ~5 years
- MATURE
 - •
 - •



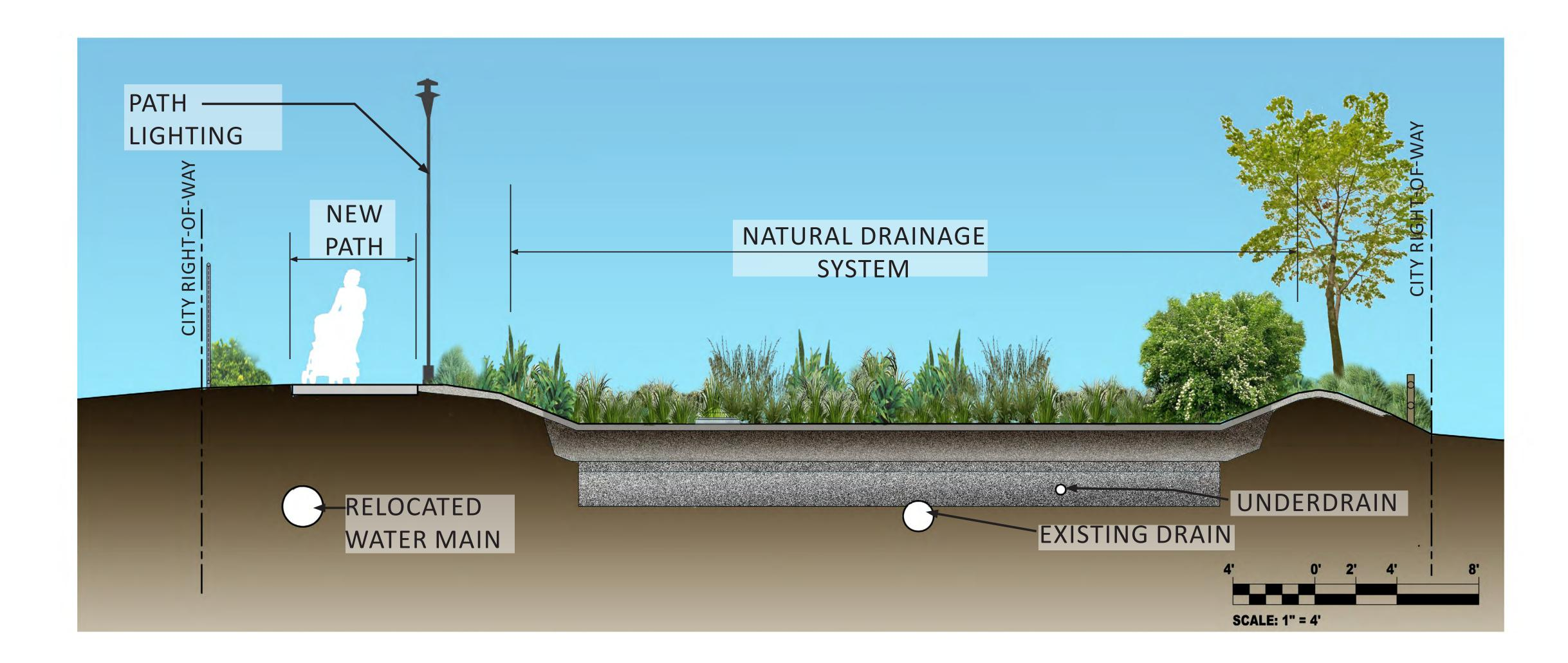
City of Seattle

KING COUNTY FLOOD CONTROL D I S T R I C T

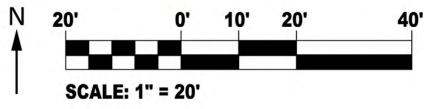


LONGFELLOW CREEK PATH Seattle

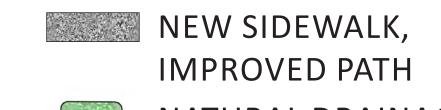
Potential NDS and Pathway Improvements SW Kenyon St and 24th Ave SW























NATURAL DRAINAGE SYSTEM (NDS)

PLANTING STRIP/LAWN

RESTORATION

EXISTING SIDEWALK

→ NEW WOODEN POST AND RAIL FENCE



MOVE SEATTLE





LONGFELLOW CREEK PATH



C

E **D**NNOO VIEW





The Levy to



