NATURAL DRAINAGE SYSTEMS 41ST PL NE: NE 107TH ST TO NE 105TH ST (100% DESIGN PHASE - ADJUSTMENTS MAY BE MADE AS DESIGN IS FINALIZED) STREET RIGHT OF WAY UTILIZATION KEY



NORTH \leftarrow



NOTE: IMPROVEMENTS AND ON-STREET PARKING WILL NOT BLOCK RESIDENTIAL DRIVEWAYS OR WALKWAYS (SEE ENLARGED PLANS FOR DRIVEWAY REPLACEMENTS)

SIDEWALK

NATURAL DRAINAGE SYSTEM & PLANTING ZONE

NO PARKING

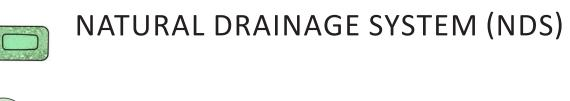
ON-STREET PARKING ZONE

INFORMAL PARKING ZONE

NATURAL DRAINAGE SYSTEMS 41ST PL NE: 41ST PL NE TO NE 105TH ST (100% DESIGN PHASE - ADJUSTMENTS MAY BE MADE AS DESIGN IS FINALIZED)



KEY





PLANTING AREA (VEGETATED RESTORED SURFACE TO BE LAWN, GROUNDCOVER, OR WOODCHIP MULCH)



REPLACEMENT DF STANDARD WIDTI

NORTH SECTION: **NEW ASPHALT-TH** THE WEST SIDE O SECTION: ROAD W ON EAST SIDE OF EXTENTS OF EXIST AND RESTORATIO CLARITY.



MULCH

GRAVEL

RIVEWAY (CITY ⁻ H)		CONCRETE FRONT WALK EXTENSION	CUR PEA
: ROAD WIDENING AND		ILLUSTRATION MARKER	PAR
HICKENED EDGE ON DF THE STREET. SOUTH			*CUR
WIDENING AND NEW CURB		ROCKERY	BASE HYDR
THE STREET. THE FULL			OF RE
STING PAVEMENT REPAIR	0	RELOCATED MAILBOXES	** BA
ON ARE NOT SHOWN FOR			PM.

NEW STORM DRAINAGE PIPES +

RIGHT-OF-WAY PARKING

CURRENT PARKING CAPACITY*: 34 PEAK WEEKDAY USAGE**: 8-9 PARKING CAPACITY PER IMPROVEMENT PLANS: 29

*CURRENT PARKING CAPACITY IS THE ESTIMATED NUMBER OF SPACES AVAILABLE, BASED ON 20' PARKING SPACE LENGTH AND LEGAL SETBACKS FROM DRIVEWAYS, HYDRANTS, STOP SIGNS, ETC., ACCORDING TO THE OBSERVED PARKING PATTERNS OF RESIDENTS ON THIS STREET.

** BASED ON PARKING COUNTS CONDUCTED AT 5:00 AM, 12:00 PM, 6:00 PM & 11:00

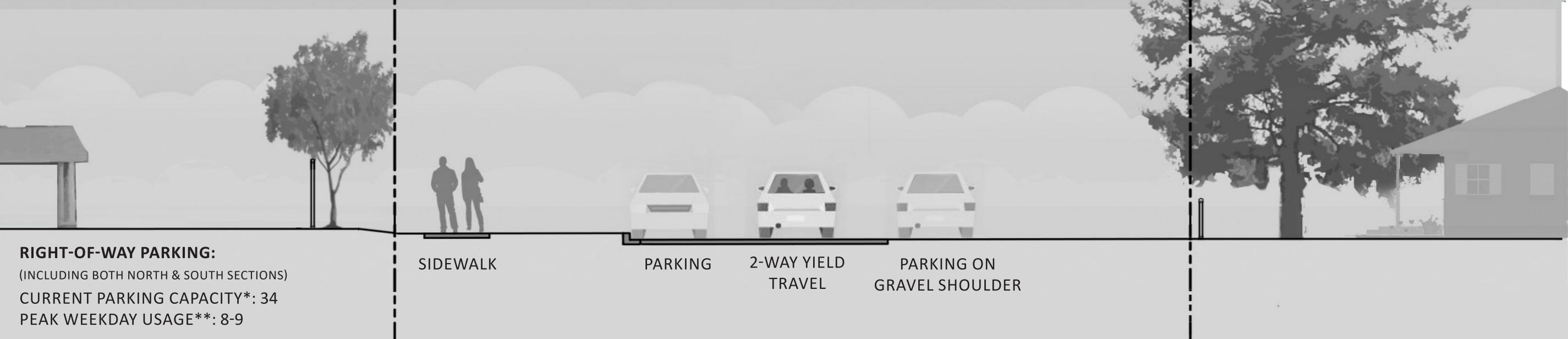


ILLUSTRATION #1

VIEW LOOKING NORTH 41ST PL NE AT NE 105TH ST

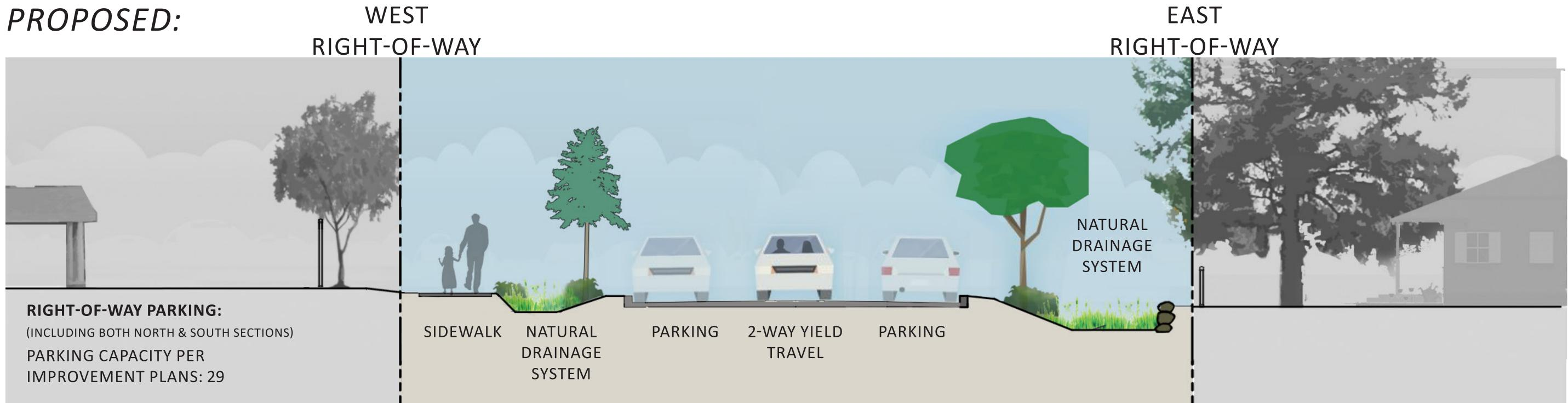
EXISTING:

WEST **RIGHT-OF-WAY**



*CURRENT PARKING CAPACITY IS THE NUMBER OF SPACES AVAILABLE, BASED ON 20' PARKING SPACE LENGTH AND LEGAL SETBACKS FROM DRIVEWAYS, HYDRANTS, STOP SIGNS, ETC., ACCORDING TO THE OBSERVED PARKING PATTERNS OF RESIDENTS ON THIS STREET.

**BASED ON PARKING COUNTS CONDUCTED AT 5AM, 12PM & 11PM.



EAST **RIGHT-OF-WAY**

EXISTING STREET SECTION 41ST PL NE

TYPICAL STREET SECTION (SOUTH SECTION) NEW CURB EAST SIDE & NATURAL DRAINAGE SYSTEMS BOTH SIDES 41ST PL NE

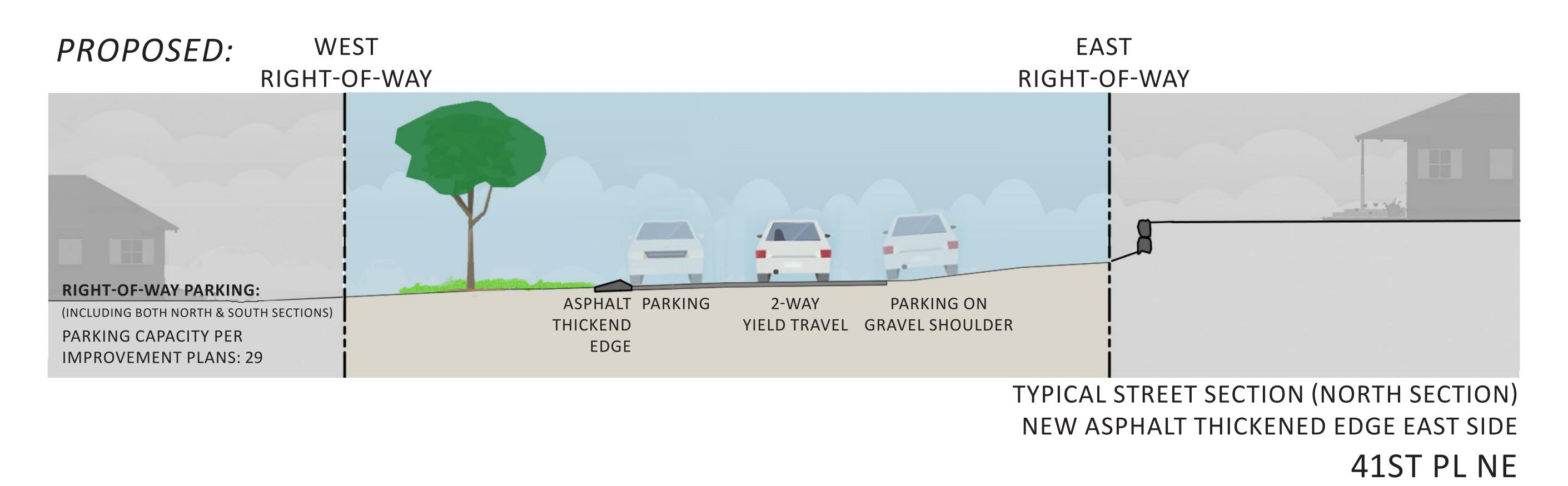
EXISTING:

WEST RIGHT-OF-WAY

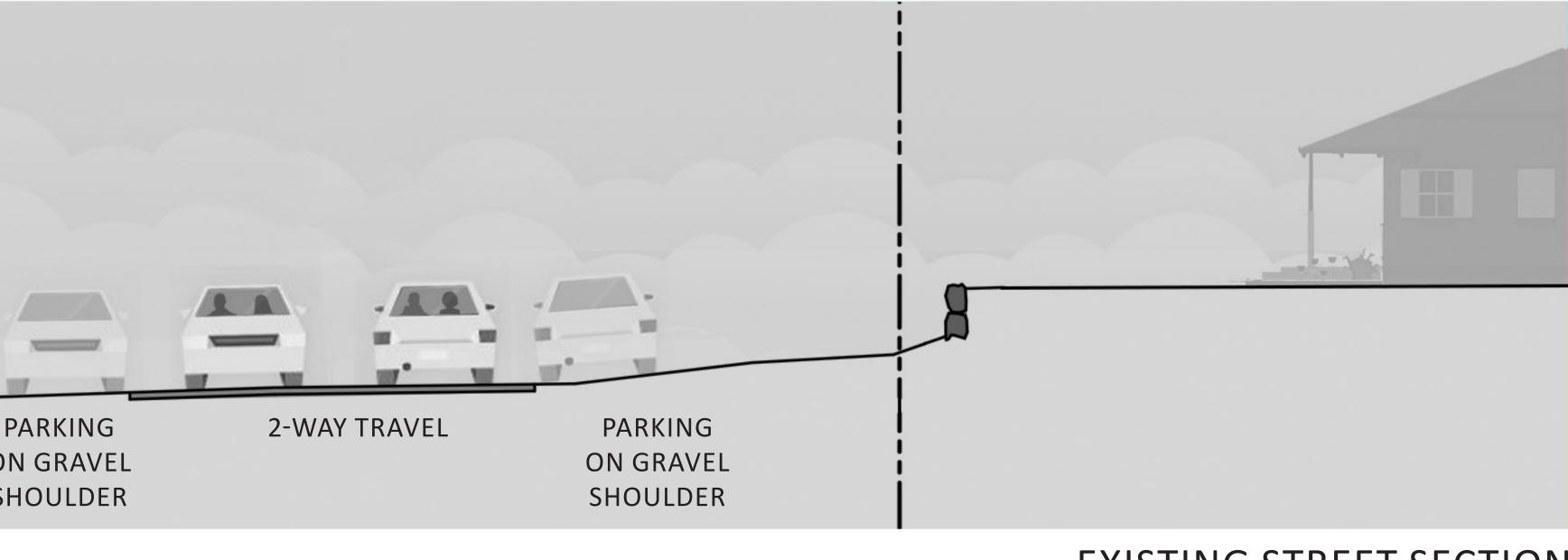
RIGHT-OF-WAY PARKING:	
(INCLUDING BOTH NORTH & SOUTH SECTIONS)	P
CURRENT PARKING CAPACITY*: 34	ON
PEAK WEEKDAY USAGE**: 8-9	SH

*CURRENT PARKING CAPACITY IS THE NUMBER OF SPACES AVAILABLE, BASED ON 20' PARKING SPACE LENGTH AND LEGAL SETBACKS FROM DRIVEWAYS, HYDRANTS, STOP SIGNS, ETC., ACCORDING TO THE OBSERVED PARKING PATTERNS OF RESIDENTS ON THIS STREET.

**BASED ON PARKING COUNTS CONDUCTED AT 5AM, 12PM & 11PM.



EAST RIGHT-OF-WAY



EXISTING STREET SECTION 41ST PL NE