NATURAL DRAINAGE SYSTEMS

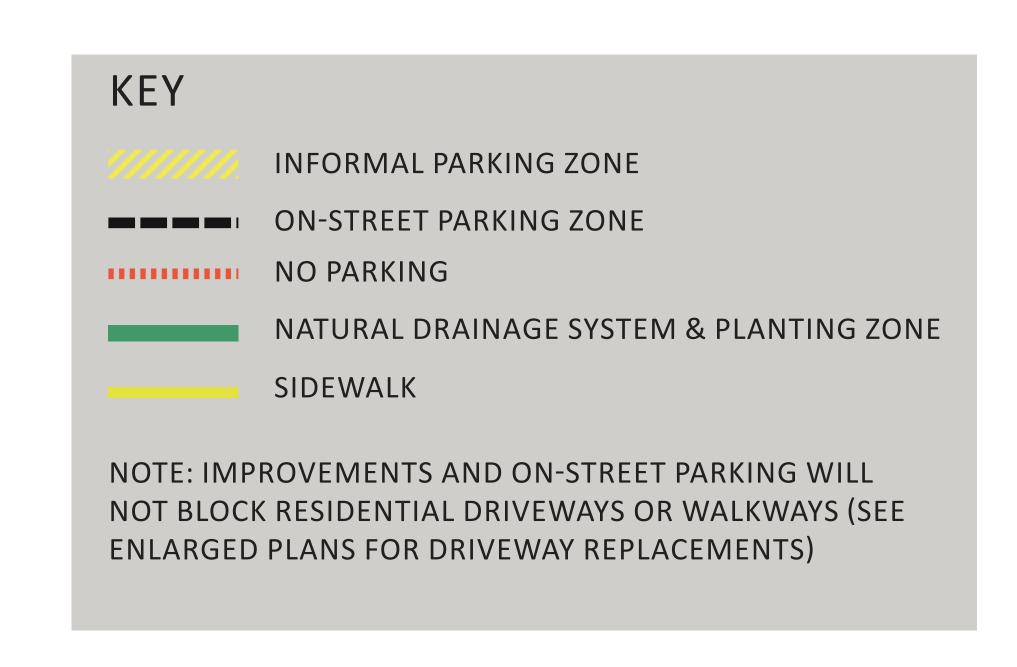
N 117TH ST: MERIDIAN AVE N TO 1ST AVE NE

(100% DESIGN PHASE - ADJUSTMENTS MAY BE MADE AS DESIGN IS FINALIZED)

STREET RIGHT OF WAY UTILIZATION KEY





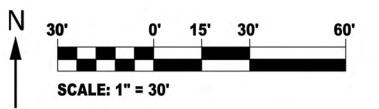


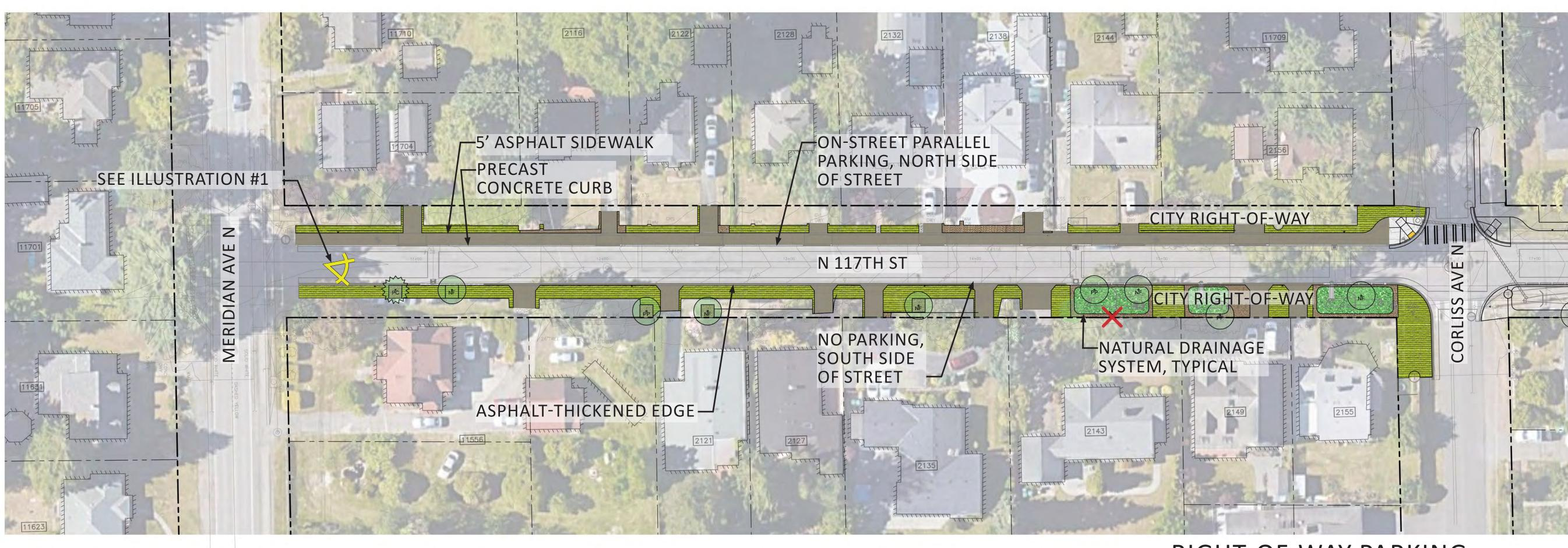
NATURAL DRAINAGE SYSTEMS

N 117TH ST: MERIDIAN AVE N TO CORLISS AVE N

(100% DESIGN PHASE - ADJUSTMENTS MAY BE MADE AS DESIGN IS FINALIZED)







KEY



NATURAL DRAINAGE SYSTEM (NDS)



NEW STREET TREE



PLANTING AREA (VEGETATED RESTORED SURFACE TO BE LAWN, GROUNDCOVER, OR WOODCHIP MULCH)

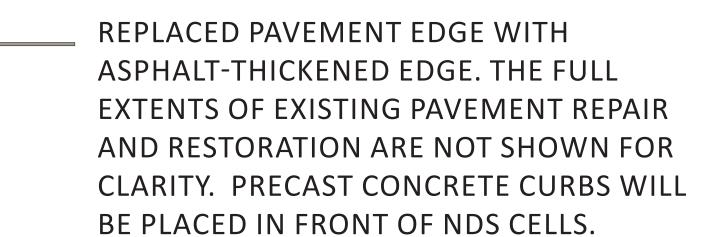


MULCH



REPLACEMENT DRIVEWAY (CITY STANDARD WIDTH)













RIGHT-OF-WAY PARKING

CURRENT PARKING CAPACITY*: 36
PEAK WEEKDAY USAGE**: 12

PARKING CAPACITY PER IMPROVEMENT PLANS: 17

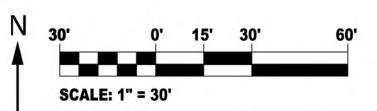
*CURRENT PARKING CAPACITY IS THE ESTIMATED NUMBER OF SPACES AVAILABLE, BASED ON 20' PARKING SPACE LENGTH AND LEGAL SETBACKS FROM DRIVEWAYS, HYDRANTS, STOP SIGNS, ETC., ACCORDING TO THE OBSERVED PARKING PATTERNS OF RESIDENTS ON THIS STREET.

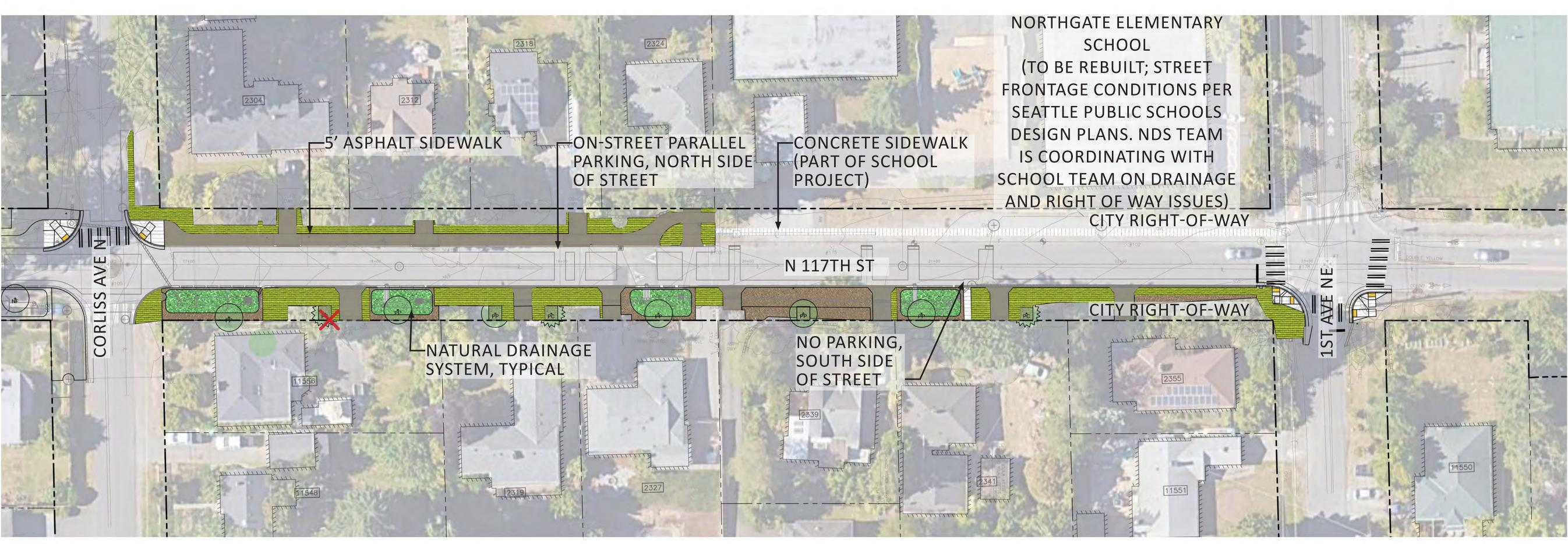
** BASED ON PARKING COUNTS CONDUCTED AT 5:00 AM, 12:00 PM, 6:00 PM & 11:00 PM.

NATURAL DRAINAGE SYSTEMS N 117TH ST: CORLISS AVE N TO 1ST AVE NE

(100% DESIGN PHASE - ADJUSTMENTS MAY BE MADE AS DESIGN IS FINALIZED)



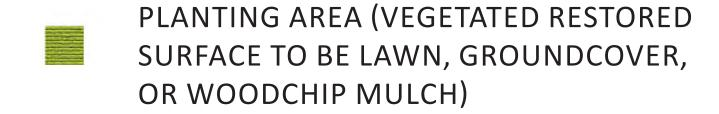




KEY





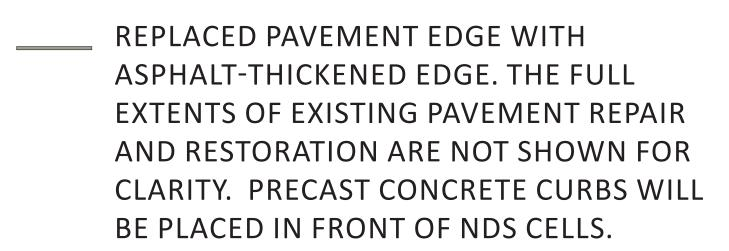






REPLACEMENT DRIVEWAY (CITY STANDARD WIDTH)







OR CONCRETE SIDEWALK





RIGHT-OF-WAY PARKING

CURRENT PARKING CAPACITY*: 31
PEAK WEEKDAY USAGE**: 10
PARKING CAPACITY PER IMPROVEMENT PLANS: 12⁺

*CURRENT PARKING CAPACITY IS THE ESTIMATED NUMBER OF SPACES AVAILABLE, BASED ON 20' PARKING SPACE LENGTH AND LEGAL SETBACKS FROM DRIVEWAYS, HYDRANTS, STOP SIGNS, ETC., ACCORDING TO THE OBSERVED PARKING PATTERNS OF RESIDENTS ON THIS STREET.

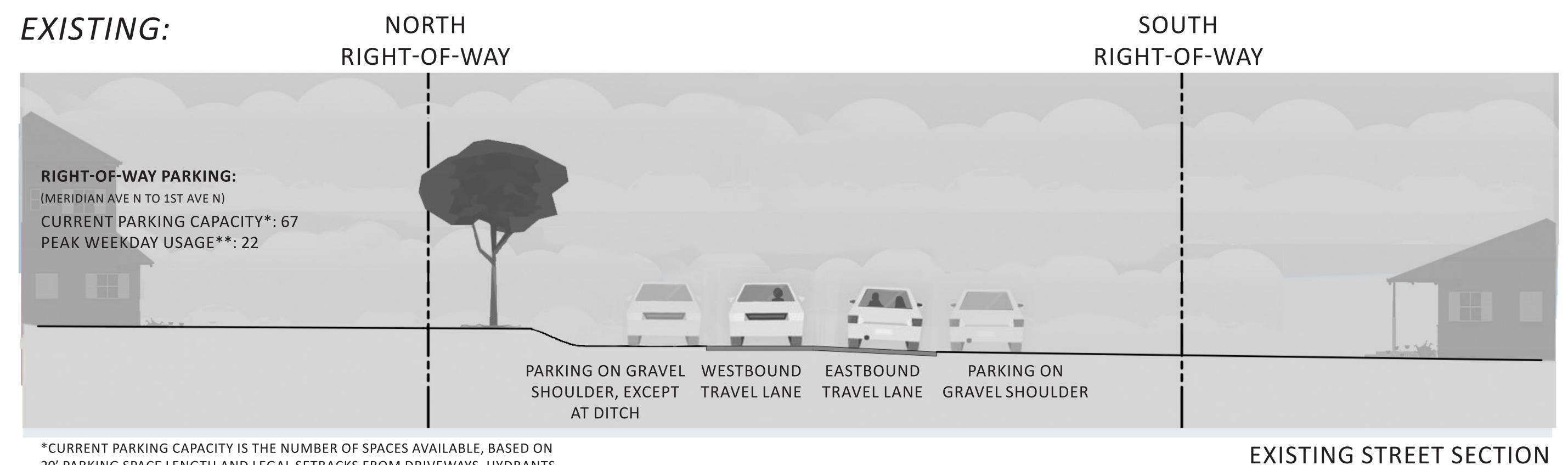
^{**} BASED ON PARKING COUNTS CONDUCTED AT 5:00 AM, 12:00 PM, 6:00 PM & 11:00 PM.

⁺ DOES NOT INCLUDE PARKING SPACES ALONG SCHOOL FRONTAGE.



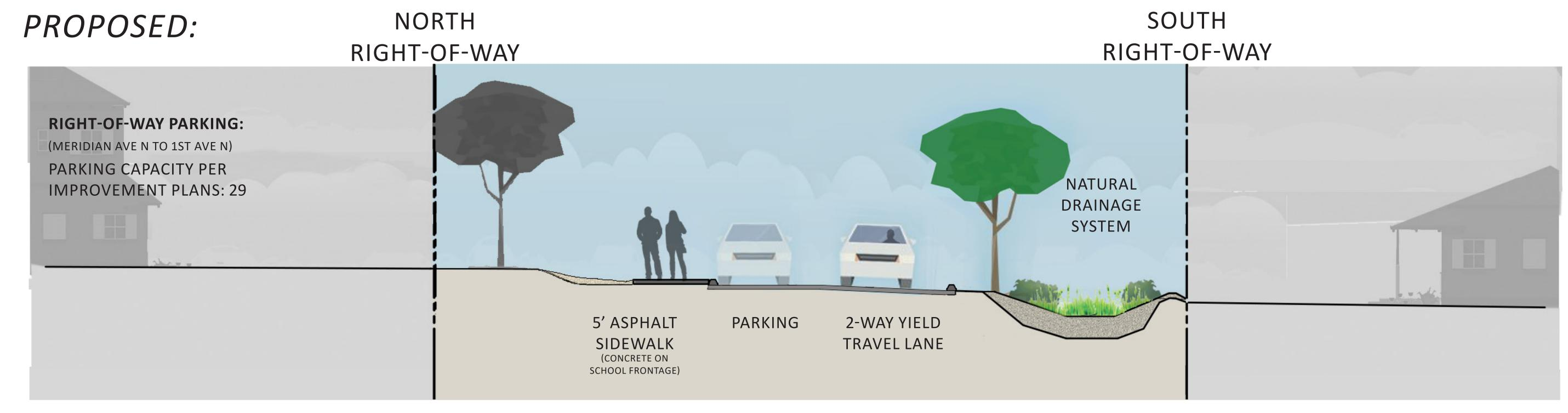
ILLUSTRATION #1

LOOKING EAST FROM MERIDIAN AVE N
N 117TH ST



*CURRENT PARKING CAPACITY IS THE NUMBER OF SPACES AVAILABLE, BASED ON 20' PARKING SPACE LENGTH AND LEGAL SETBACKS FROM DRIVEWAYS, HYDRANTS, STOP SIGNS, ETC., ACCORDING TO THE OBSERVED PARKING PATTERNS OF RESIDENTS ON THIS STREET. PARKING SPACES IN SCHOOL LOADING ZONE NOT INCLUDED IN CURRENT OR PROPOSED CAPACITY.

**BASED ON PARKING COUNTS CONDUCTED AT 5AM, 12PM & 11PM.



TYPICAL STREET SECTION - NEW SIDEWALK AND CURBING ON NORTH SIDE,
NEW CURBING AND NATURAL DRAINAGE SYSTEM ON SOUTH SIDE
SECTION BETWEEN MERIDIAN & 1ST

N 117TH ST