

IMPROVING OUR COMMUNITIES

with Natural Drainage Systems (NDS) and Pedestrian Improvements


What are Natural Drainage Systems?

When it rains in the Delridge and Westwood neighborhoods, pollution from our streets runs into Longfellow Creek untreated. This is not healthy for the creek or for people. The good news is: there is something we can do.

Natural Drainage Systems consist of shallow depressions built in the roadway shoulder (the space between the street edge and the property line) and are filled with deep-rooted plants and spongy soils that temporarily hold and clean polluted stormwater from streets. These features capture and clean pollutants before they can reach Longfellow Creek.



Seattle Public Utilities (SPU) is planning to build natural drainage systems in your neighborhood in 2022. We are partnering with Seattle Department of Transportation (SDOT), Office of Arts & Culture 1% for the arts, and King County Flood Control District.



Community benefits

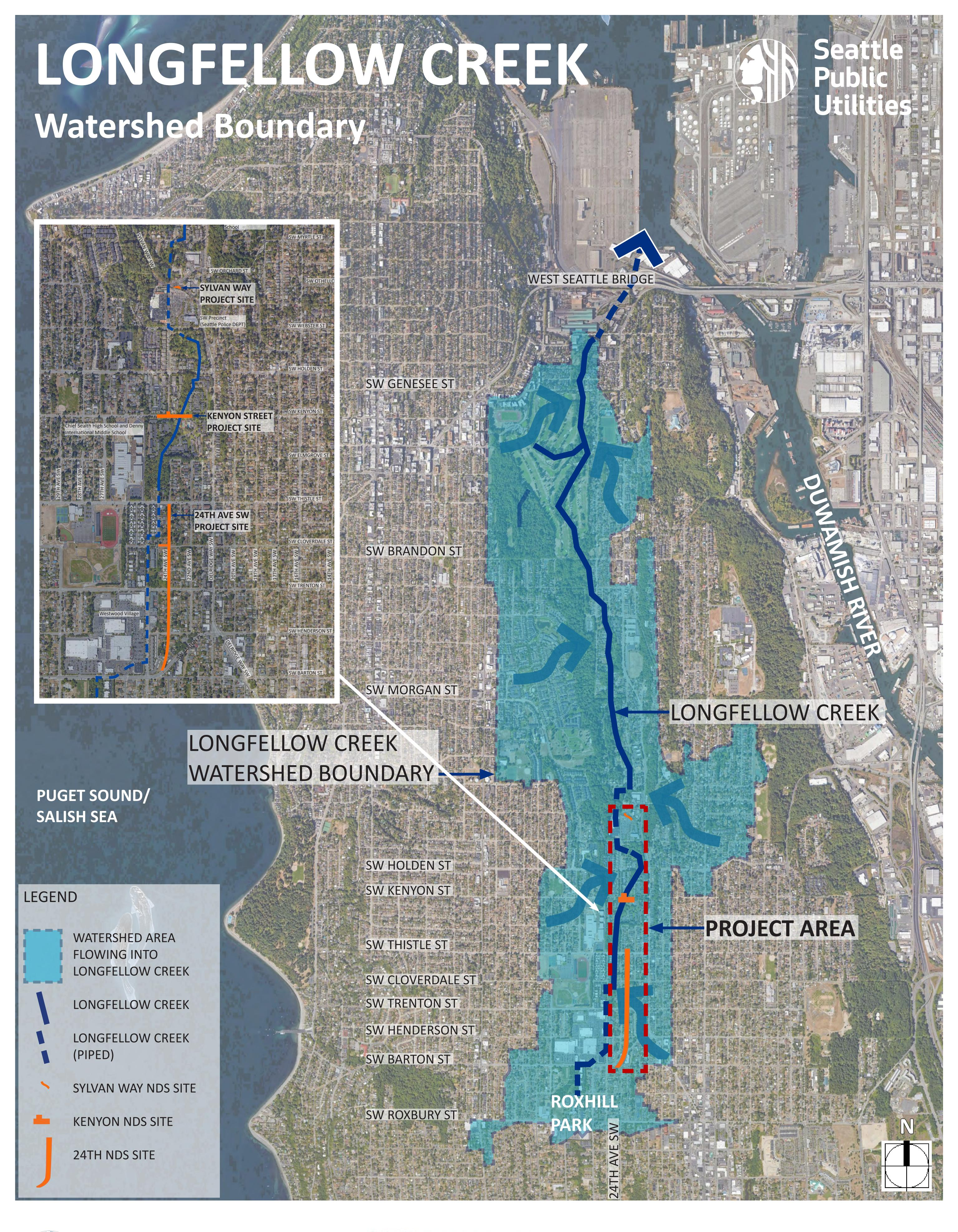
Natural Drainage Systems offer multiple benefits to local neighborhoods and ecosystems, including:

- Increased landscaping
- Lower risk of flooding
- Creation of habitat along our streets
- Healthier creek ecosystems
- Traffic calming
- More street trees
- **Pedestrian improvements**
















WHAT TO EXPECT




How a typical NDS planting installation changes over time



BEFORE



NEWLY PLANTED




~1 year

GROWING













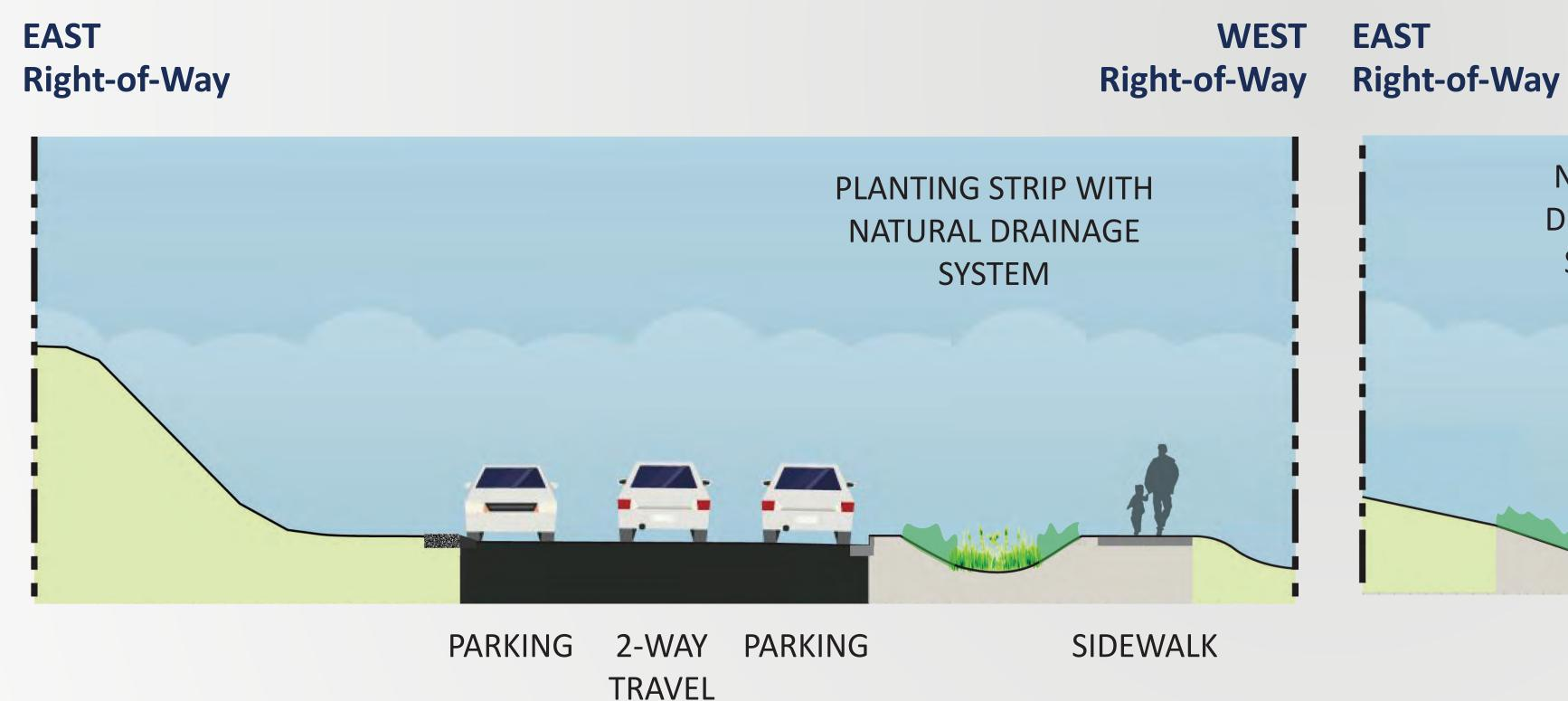
Typical existing street conditions



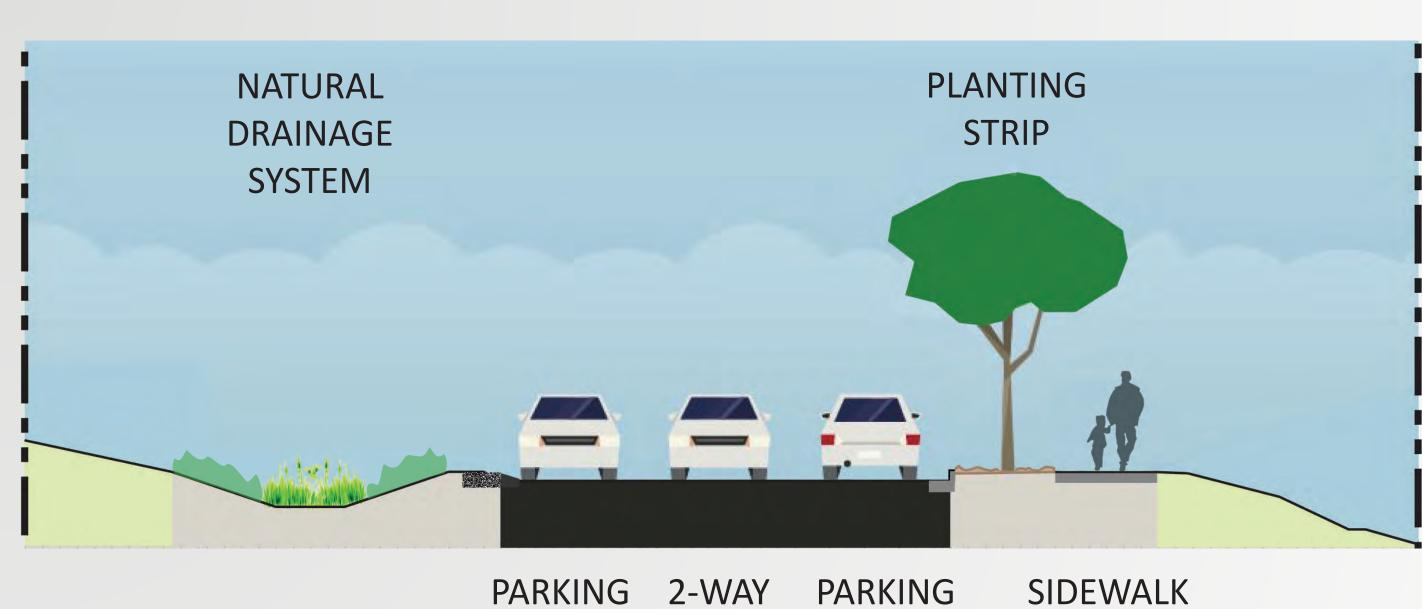
EAST

Typical proposed street conditions

*Street conditions vary along 24th Ave SW Corridor

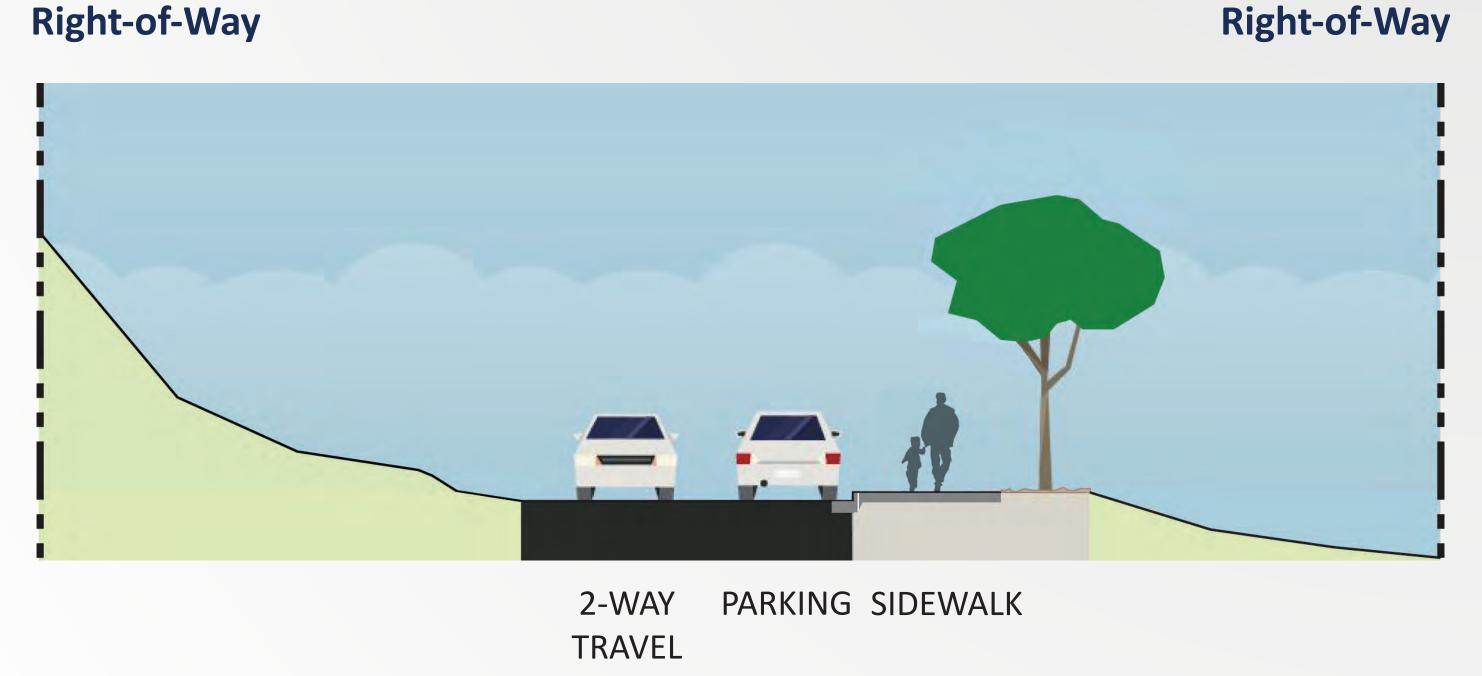


New Sidewalk + Natural Drainage System between SW Cloverdale St and SW Barton Pl



New Sidewalk + Planting Strip between SW Cloverdale St and SW Barton Pl

TRAVEL



Natural Drainage System Opposite New Sidewalk between SW Cloverdale St and SW Barton Pl



New Sidewalk between SW Thistle St and SW Cloverdale St

TRAVEL



EAST



WEST

EAST



WEST

WEST

Right-of-Way



What's in store for the 24th Ave SW Corridor?

24th Ave SW between SW Cloverdale St and SW Trenton St



Illustration #1: Sidewalk view looking South

24th Ave SW between SW Barton St and SW Henderson St



Illustration #2: Street view looking North, early summer









24th Ave SW: Thistle to Cloverdale

Potential Natural Drainage Systems and Sidewalk Improvements





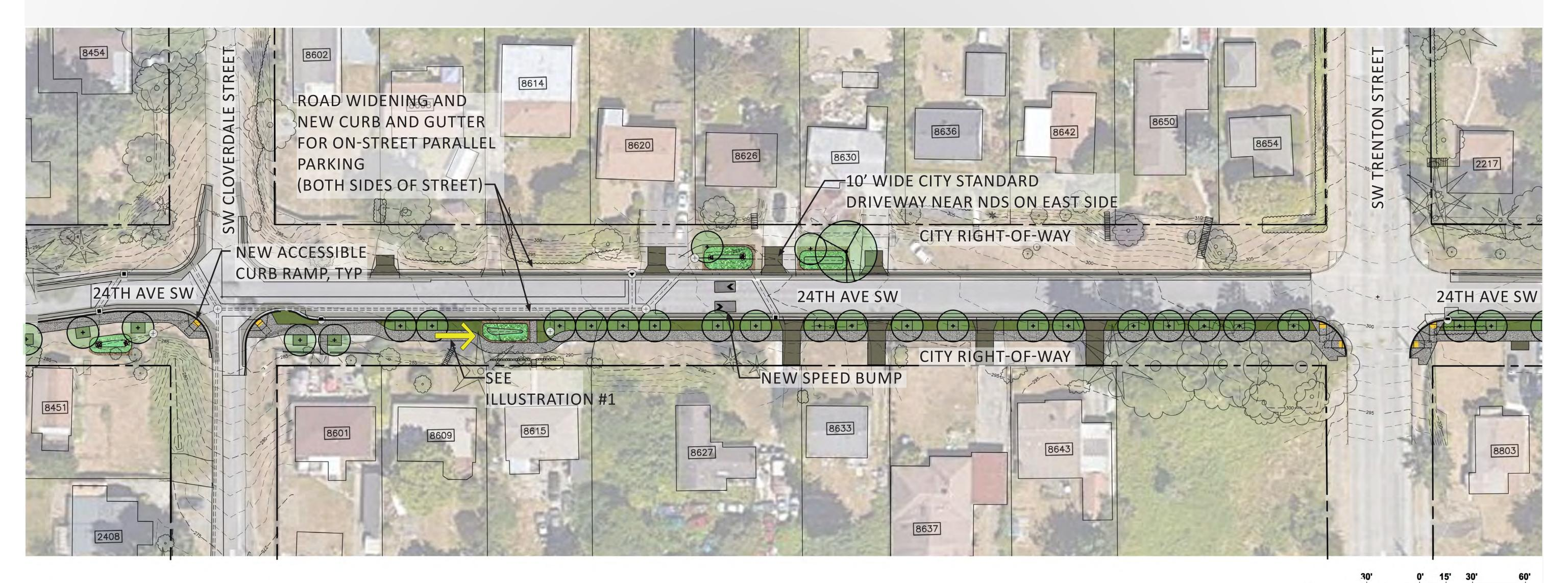






24th Ave SW: Cloverdale to Trenton

Potential Natural Drainage Systems and Sidewalk Improvements



KEY

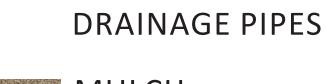








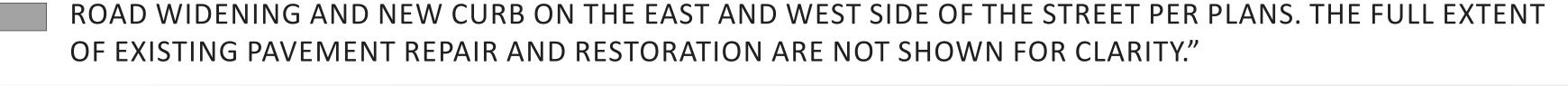
10' WIDE CITY STANDARD **DRIVEWAY ACROSS SIDEWALK**



• NEW STORM









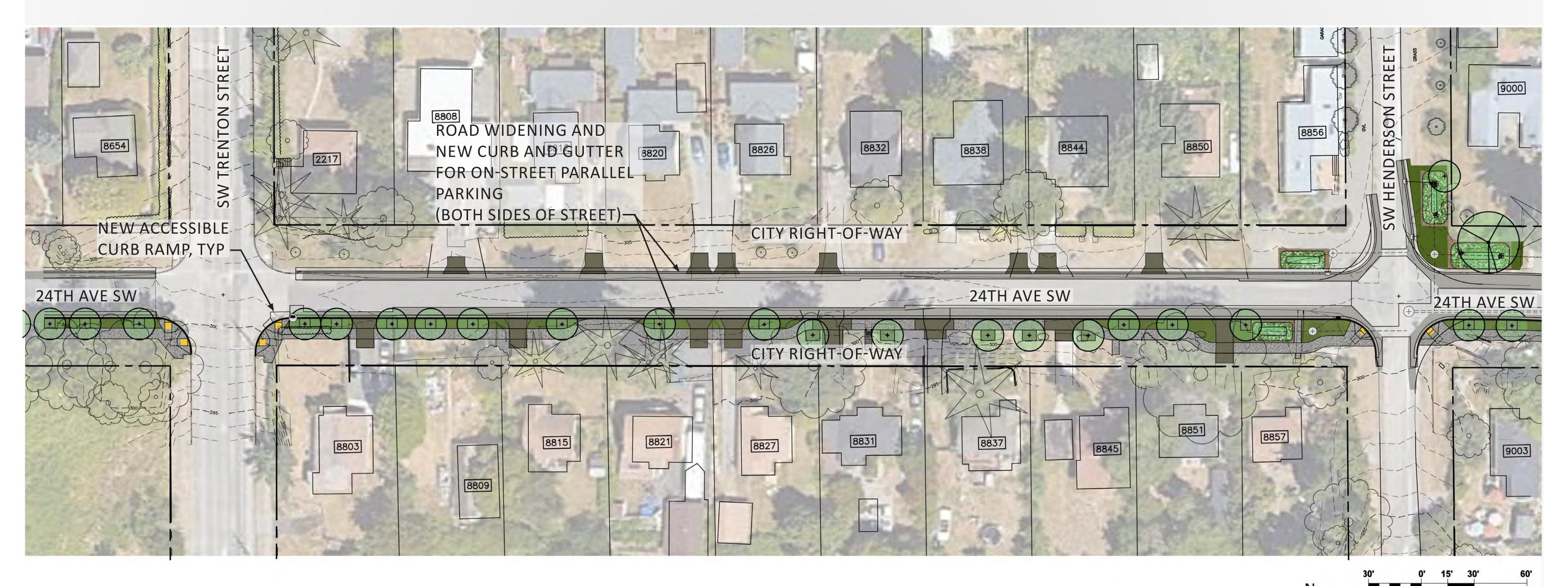






24th Ave SW: Trenton to Henderson

Potential Natural Drainage Systems and Sidewalk Improvements





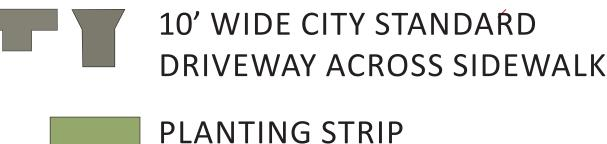




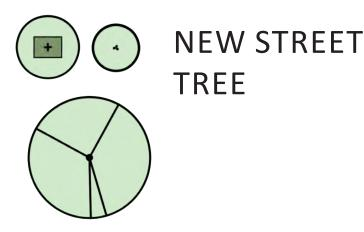


















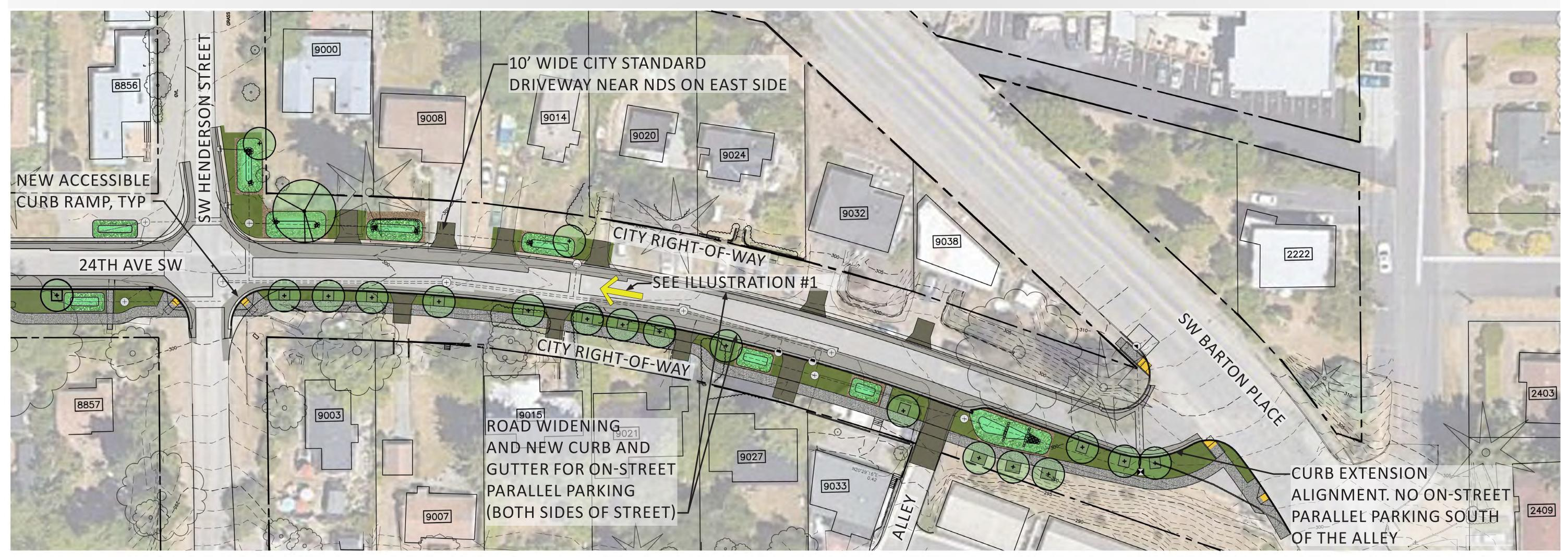


SCALE: 1" = 30'

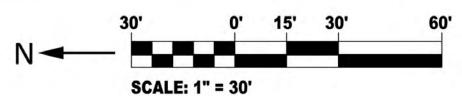


24th Ave SW: Henderson to Barton

Potential Natural Drainage Systems and Sidewalk Improvements



KEY







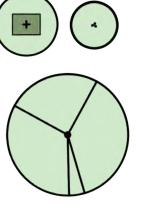
NATURAL DRAINAGE SYSTEM (NDS)



10' WIDE CITY STANDARD DRIVEWAY ACROSS SIDEWALK



MULCH



NEW STREET TREE



PLANTING STRIP





