



### Our Vision, Mission, Values, & Goals

Seattle is a thriving equitable community powered by dependable transportation. We're on a mission to deliver a transportation system that provides safe and affordable access to places and opportunities.



#### **Presentation Outline**

- COVID-19 Response
- Evaluation
- What's next?
- Q&A



**STREETS** 

 Open Restaurant Open Store

- Temporary Pick Up Zone New Stay Healthy Street

Crossing Improvement Crossing Signal

**Existing Bike Facilities** 

- Multi-use Trail Neighborhood Greenway

# Making life easier during COVID-19

Stay Healthy Streets were added to:

- Create space for you to walk and bike
   6 feet apart close to home
- Connect you to groceries stores, pharmacies, and businesses
- Reduce car traffic to keep you safer while walking and biking
- Reduce impacts to hospitals and essential workers





#### STAY HEALTHY STREETS

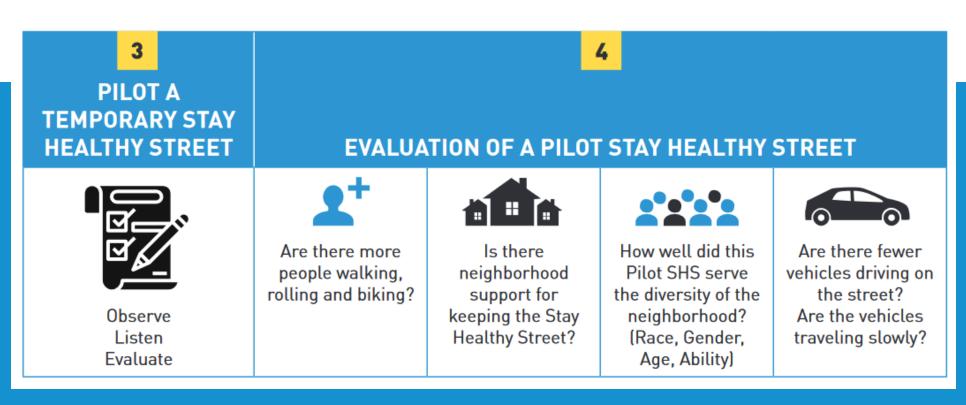
#### Process for Identifying Permanent Stay Healthy Streets





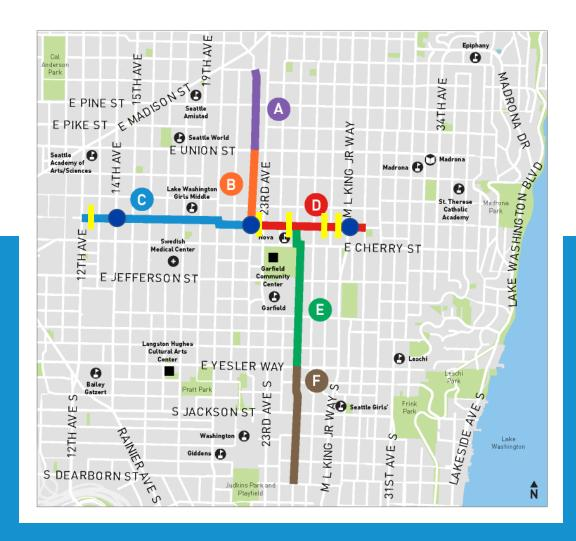
#### Is this street a good candidate for permanent implementation?



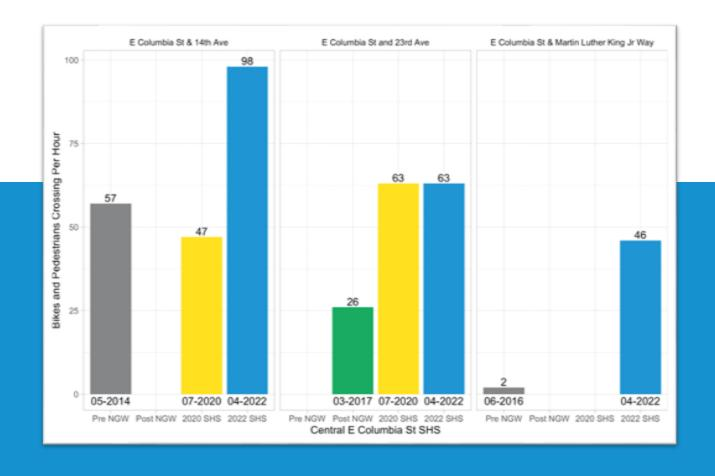


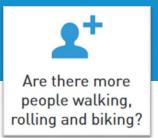
#### **Data Collection Location**

Icon	Location	Туре
	E Columbia St & 14th Ave	Turning Movement Count
	E Columbia St & 23rd Ave	
	E Columbia St & Martin Luther King Jr Way	
	E Columbia St e/o 12th Ave	7 day bike data 7 day vehicle data
	E Columbia St w/o 23rd Ave (Bike) E Columbia St e/o 24th Ave (Vehicle)	
	E Columbia St e/o 27th Ave (2014) E Columbia St e/o 26th Ave (2022)	



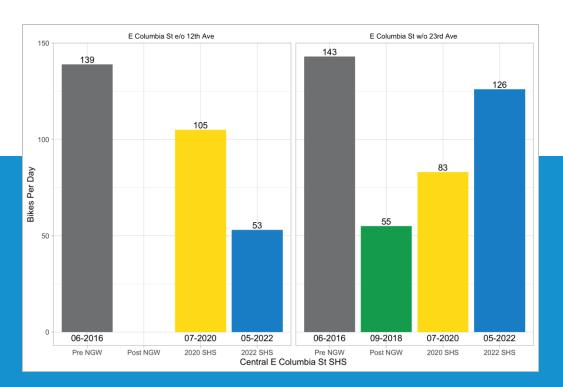
## People walking and biking per hour

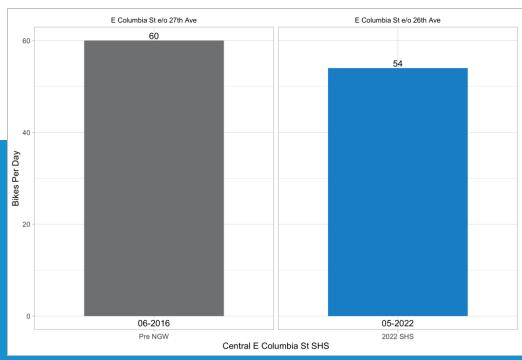






## People biking per day (7 day average)

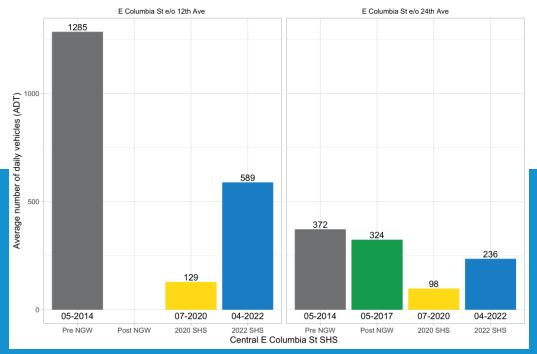


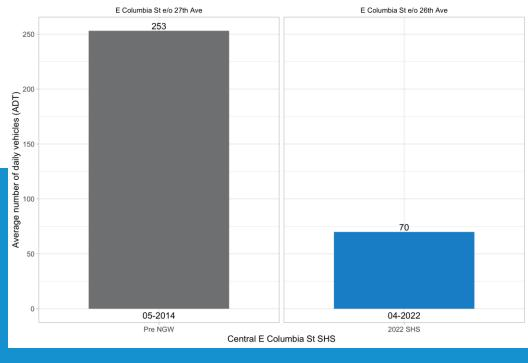






## Vehicles per day (7 day average)

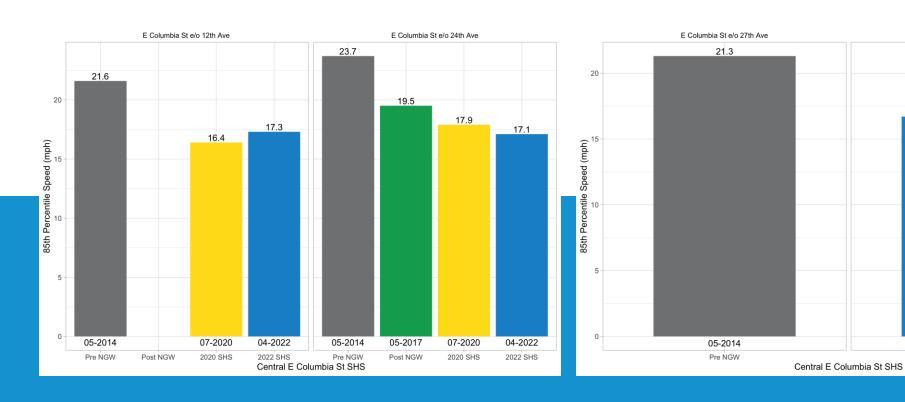








#### **Vehicles speed** (85% of vehicles drive this speed or slower)







E Columbia St e/o 26th Ave

04-2022

## **Community feedback**

- SHS as an extension of Immaculate P-Patch Community Garden on 18<sup>th</sup> Ave and E Columbia St.
- Public art installation in traffic circles at 15<sup>th</sup> Ave/16<sup>th</sup> Ave and E Columbia St.

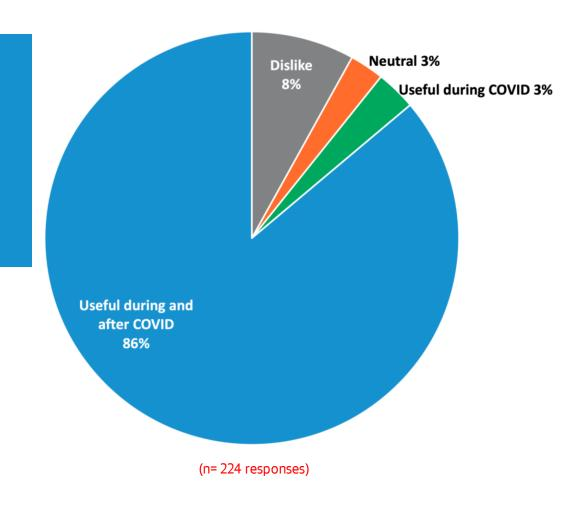


Photo Credit: City of Toronto

Photo Credit: SDOT - Little Brook Stay Healthy Street Photo Credit: Ozier Muhammad/The New York Times

#### **Online Survey ~ 226 Responses for Central District**

How do you feel about the Stay Healthy Streets that were put in your neighborhood during the pandemic?





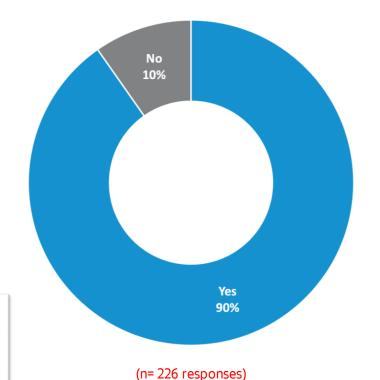


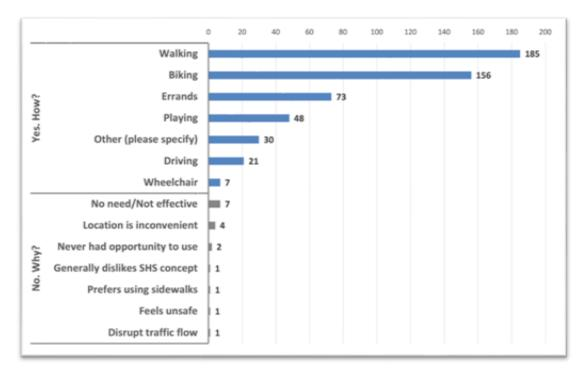
Is there

neighborhood support for

keeping the Stay Healthy Street?

Have you or your household used the Stay Healthy Streets? If yes, how? If no, why?

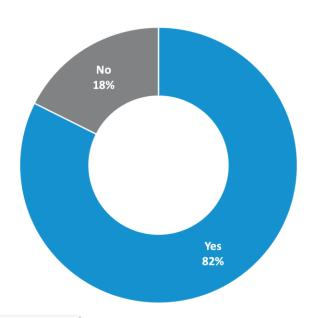




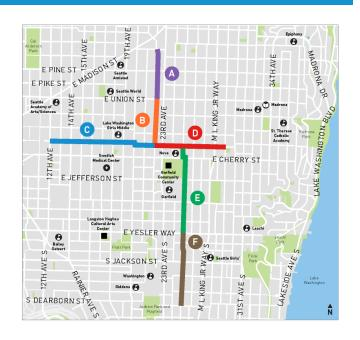
(n= 216 responses)



When using Stay Healthy Streets do you feel safe? If you answered no, where on the Stay Healthy Street do you feel unsafe?





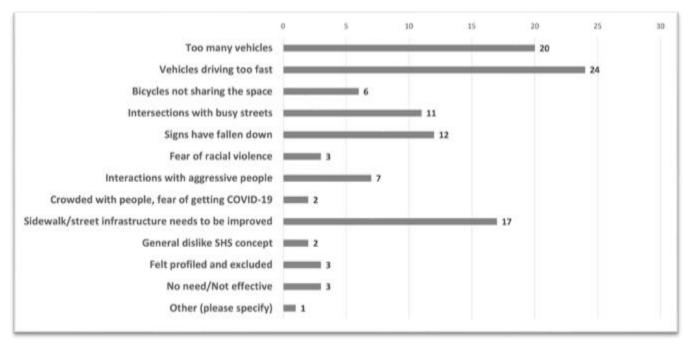


(n= 216 responses)

(n= 212 responses)



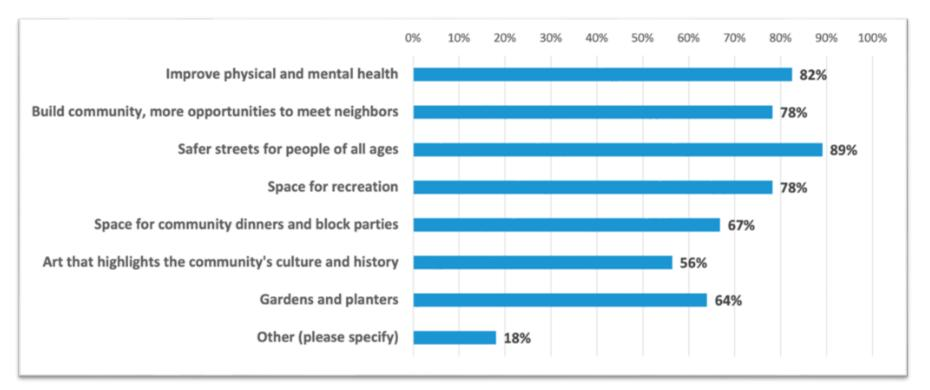
#### Why do you feel unsafe on the Stay Healthy Street?







## Thinking about the future of your neighborhood after COVID-19: How could Stay Healthy Streets improve your community?



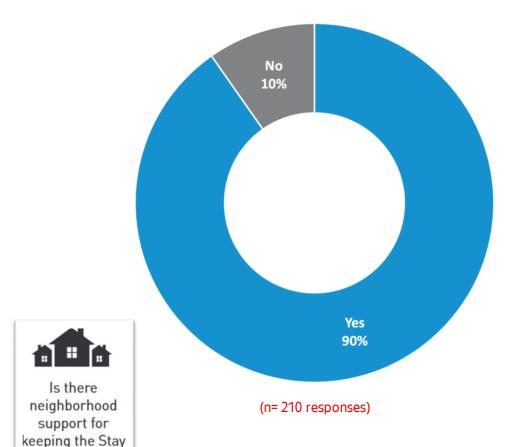


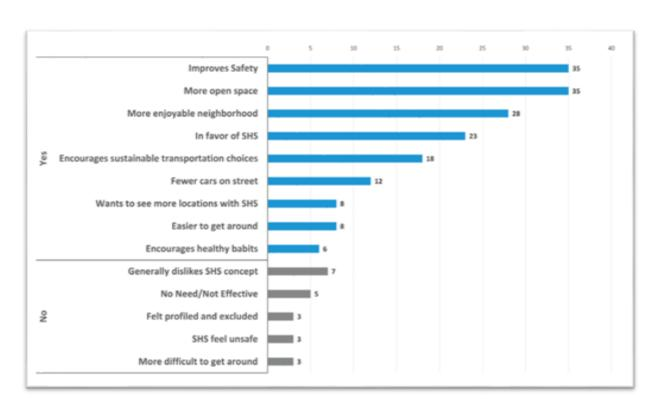
(n= 211 responses)



Healthy Street?

#### Do you want Stay Healthy Streets to be permanent in your community? Why?





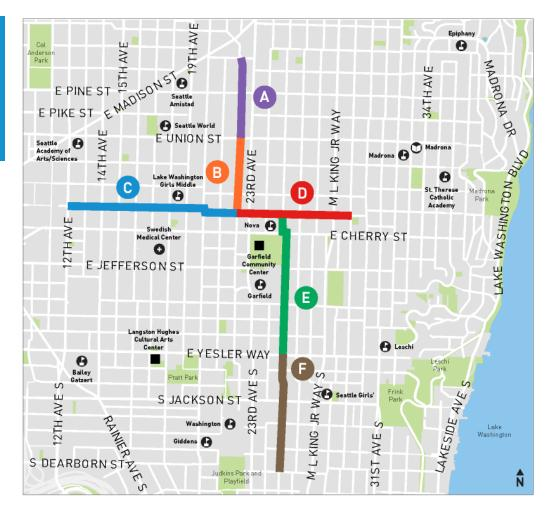
(n= 131 valid responses)



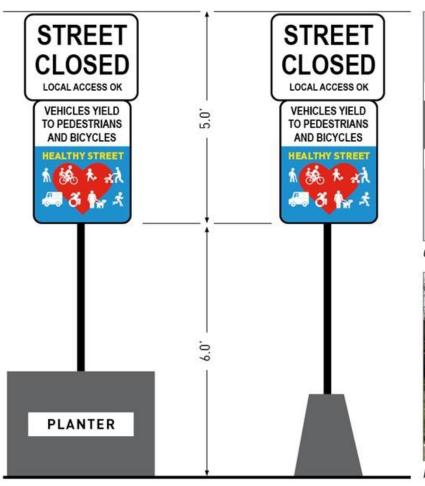
## Which sections, if any, should be made permanent?

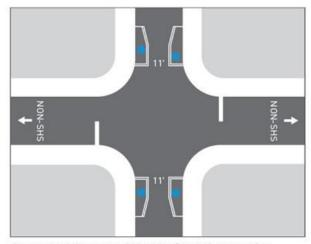
#### **Recommendations:**

Sections C and D – continue pilot with further outreach



#### **Permanent Healthy Street Options**





 ${\it Conceptual\ diagram\ of\ Healthy\ Street\ intersection}$ 



Permanent Healthy Street treatments in Greenwood)











Sign Block: 22" Diameter x 23" Tall

