


STREET VACATION
PETITION
DIAGONAL AVENUE SOUTH

SDC Public Benefit Review

September 3, 2020



## Public Trust Review 07/02/2020

#### **Actions**

- Approved CIP concept design
- Approved the public trust analysis phase

#### **Recommendations:**

- Document community engagement, including demographics
  - Full community engagement report submitted in vacation petition, including demographics of survey respondents

- Show how community issues have been addressed
  - Flume project includes both off-leash area <u>and</u> trail
  - Trees and domestic water added to the site

#### Recommendations, con't:

- Further explanation of public benefit project's funding commitment by participating departments, including the any necessary phasing of funding and construction
  - Essential components of useable and safe project now have 100%
     committed funds more detail further in presentation

- Consider additional screening on eastern edge of project site
  - Response further in the presentation

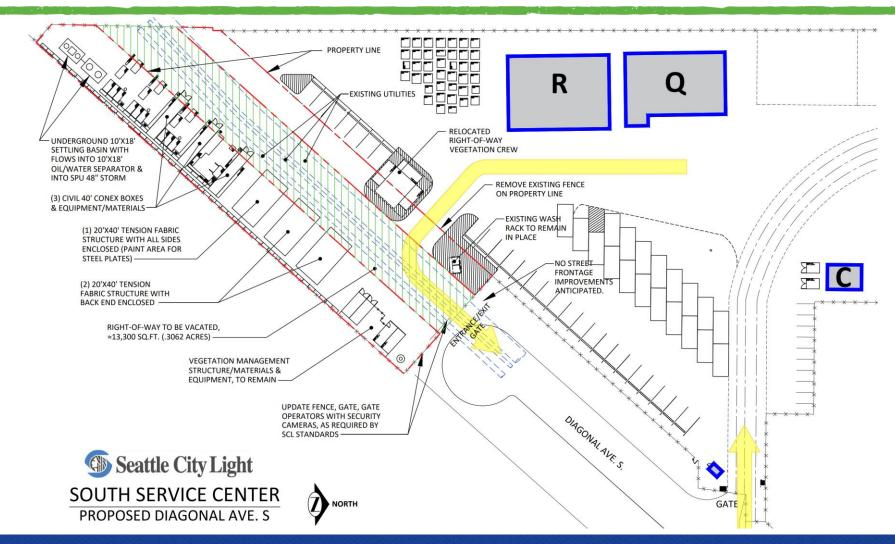
## **Vacation Site Update**



#### Recap of scope of project @ Diagonal Ave vacation site

- Project is modest, approx. \$1.5 M
- No significant change in use
- No through traffic possible on portion to be vacated
- No permanent structures on vacated portion

#### Project Description, cont.



### Project Description, cont. – temporary tension structure examples





## **Public Benefit**



#### Overview

- Public benefit is off-site in Georgetown, rather than at vacation site, increasing value to the community
- Goal is to create off-leash area (OLA) <u>and</u> a segment of a bicycle/pedestrian trail in underserved area

#### Components

#### OLA

- 19,000 + sq ft with pedestrian access
- domestic water to site

#### Trail

- paved pedestrian and bicycle trail
- street improvements
- Components benefitting both OLA and trail
  - Dedication of 46,338 sq ft of property
  - Site prep, stormwater treatment and lighting

#### Investment of resources

	Cost Share (\$k)			
Component	SPR	SDOT	SCL	Total
Site prep			480	480
OLA, incl. ped. access, water	400		185	585
& ½ stormwater				
Trail, incl. street improve., lighting,		400	1,283	1,683
trees & ½ stormwater				
Total development costs	400	400	1,948	2,748
Property transfer			1,854	1,854
Grand total	400	400	3,802	4,602

#### Departmental Roles and Funding Status, cont.

- The entire project is fully funded without requiring additional Council appropriation or external grants.
- Additional future funds could support enhancements to the project.

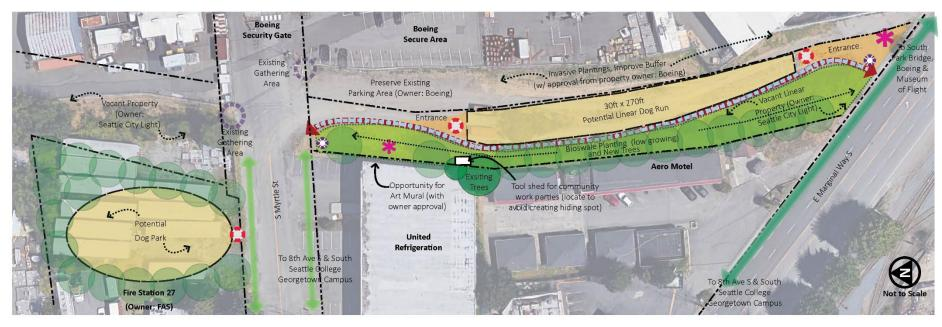
## **Georgetown Flume Site Design**



#### Community Goals to be Met by Design

- Georgetown Open Space Vision Framework
- Duwamish Valley Action Plan
- Georgetown Mobility Study

## Project Background Georgetown Open Space Vision Framework



- · A dog park or off-leash area is the most desired open space amenity among Georgetown residents, and these are some of the few parcels in Georgetown which are on undeveloped public land. The linear parcel between E. Marginal Way S. and S. Myrtle St is owned by Seattle City Light and the vacant lot adjacent to Fire Station 27 is mostly owned by FAS with a small portion under City Light ownership. Fence lines to not correspond to property lines, here. A portion of land that is contiguous with the City Light parcel which is owned by Boeing and could increase the size of the linear space substantially.
- · Both spaces are currently underutilized. The linear space is subject to illegal dumping, and is used for unauthorized storage. The Aero Motel also

#### **DESIGN NARRATIVE**

encroaches on the linear City Light property. Some community members report that it is used as a getaway route for criminal activity.

- · Activation of this site could help improve safety. The natural swale along the western edge of the linear site is overgrown with invasive plants and could be replanted with new trees and converted to a bioswale. These efforts could contribute to stormwater management, increase tree canopy coverage, and create a buffer against surrounding industry. Plant species should be selected for habitat value; lowgrowing varieties are recommended to maintain sight lines across the parcel.
- · These priority sites can add entirely new open space for

connector for community members who live toward the south end of the residential core.

- The vacant property east of Fire Station 27 holds similar potential and was requested as a potential new site for a dog park, however, the property owner (FAS-Finance and Administrative Services) could not be reached to discuss feasibility.
- One community member notes that this would provide "an off-street connector path for pedestrians and bicyclists traveling between South Park and Georgetown via E Marginal Way South. The history of the land and its connection to the Steam Plant Museum merits interpretation along the 'River Walk'."

#### LEGEND



(remove existing invasive species) Low-growing, Drought Tolerant Planting

(remove existing invasive species/gravel) Gateway Art Piece

Wayfinding Installation Opportunity

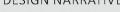
Entrance

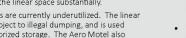
Primary Improved Walking/Bike Route

Secondary Improved Walking/Bike Route

Interpretive "River Walk"

Potential Multi-use Path





the neighborhood while providing a new small park and

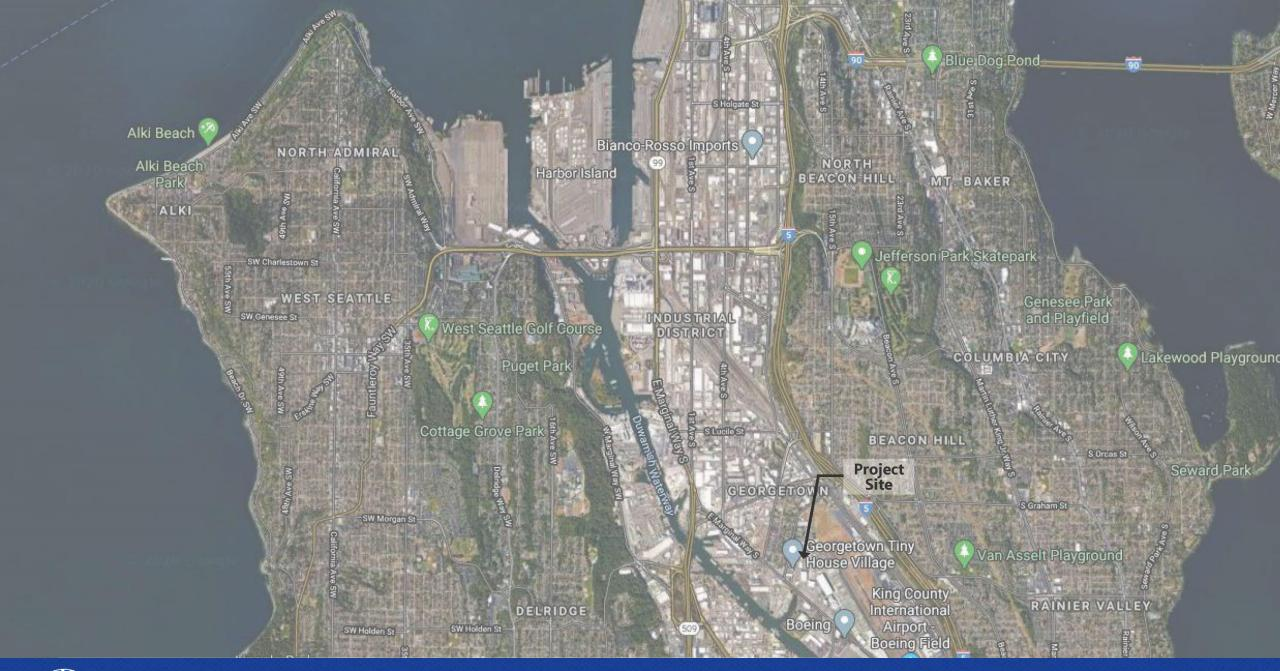
Concept Designs and Future Efforts | Priority Sites: Georgetown Dog Park



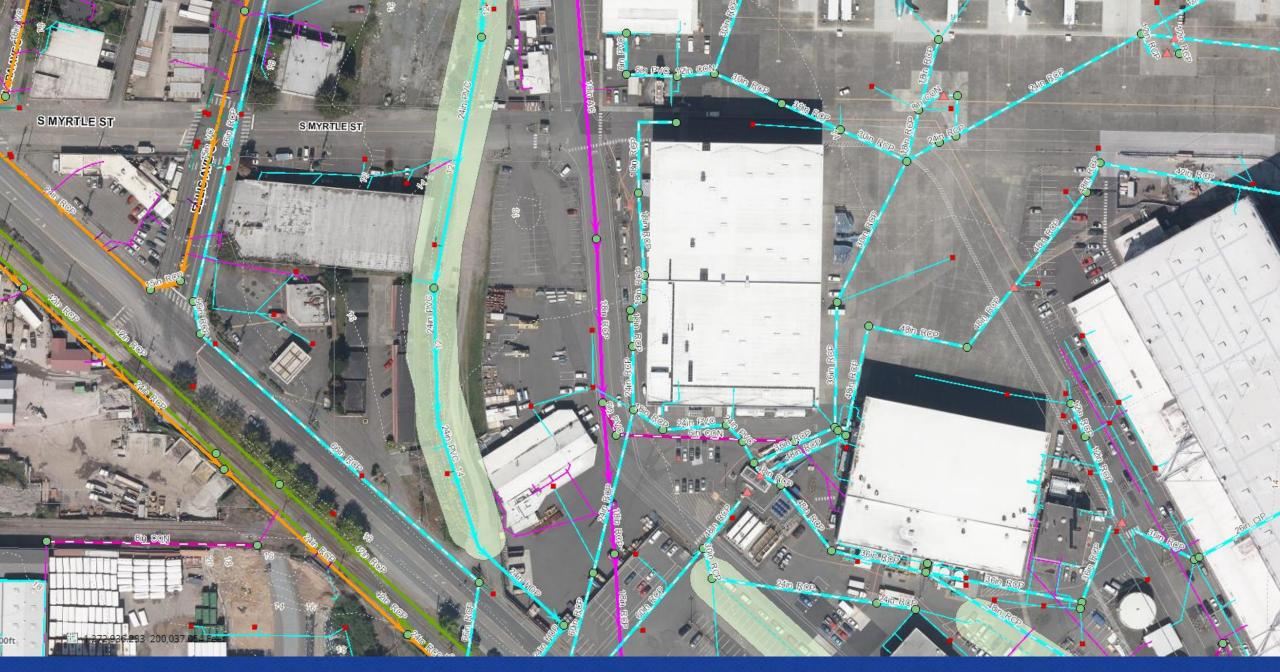
#### Community Outreach To Date

- City Light community engagement in summer of 2019
- Public Meeting 6/22/2020 & survey

Design Commission Meeting 7/2/2020









### Existing Site Looking South to E Marginal Way S



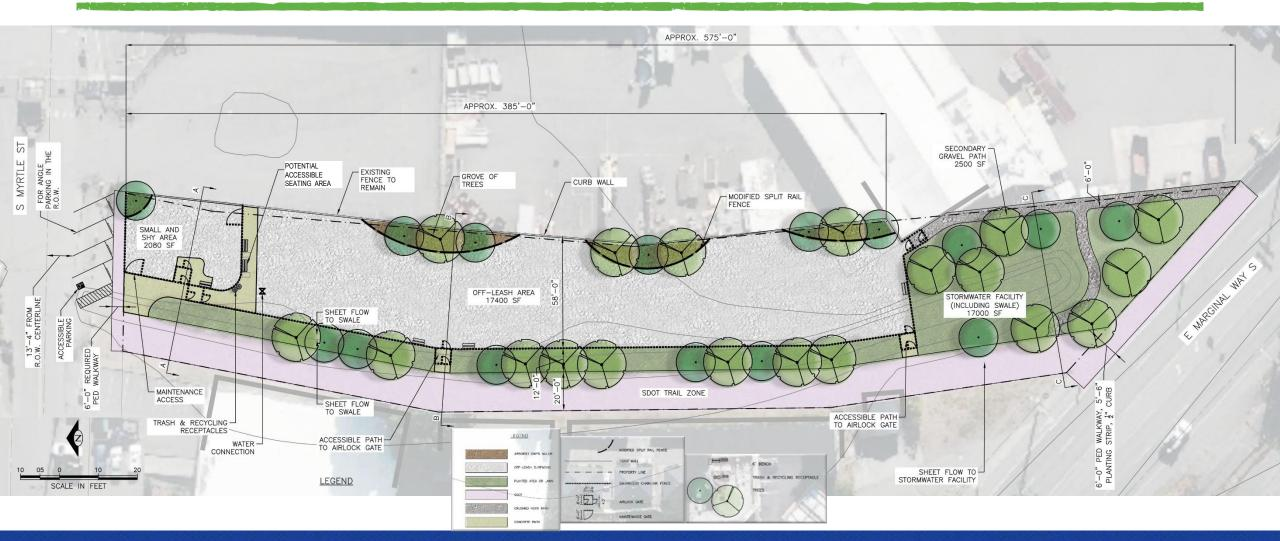
### Existing Site Looking North to S Myrtle St



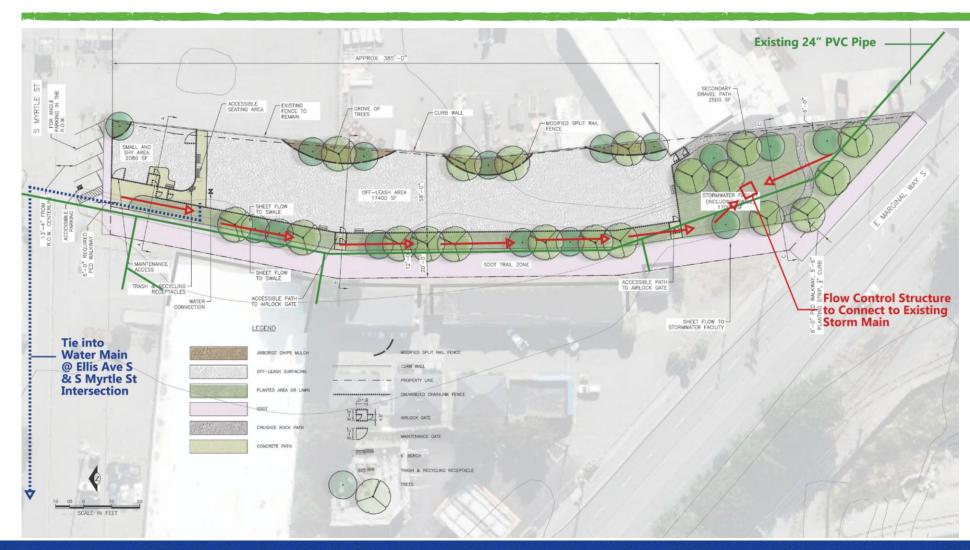
### Existing Site Looking South to E Marginal Way S



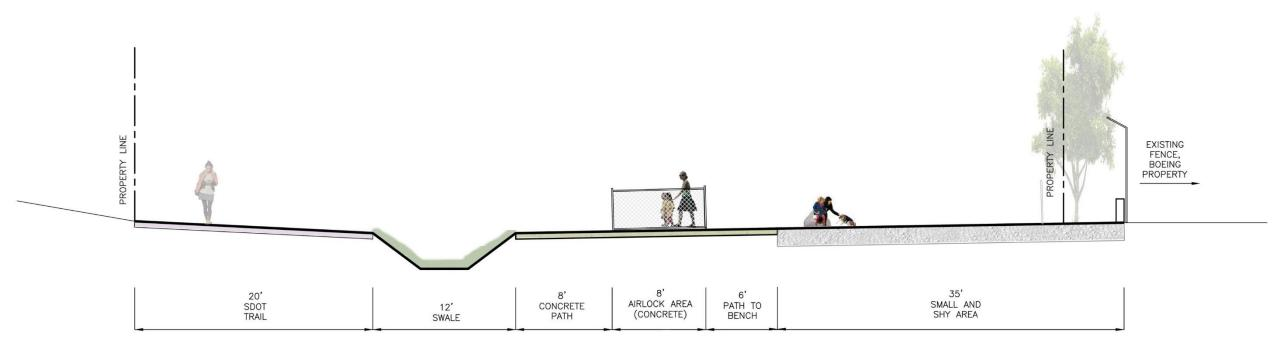
#### Site Plan



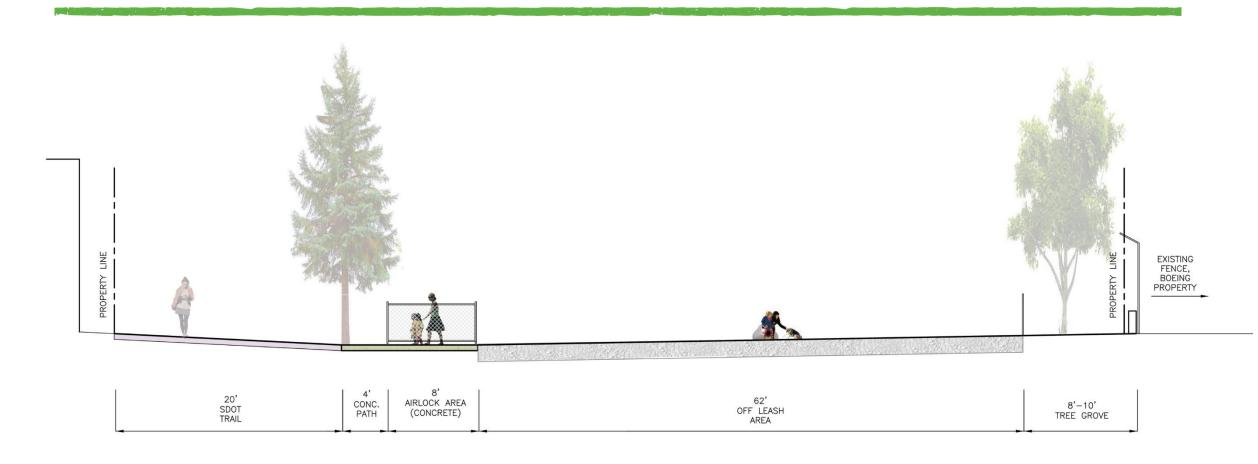
#### Drainage Diagram



#### Section A: Small and Shy Area




#### Section B: Off-Leash Area




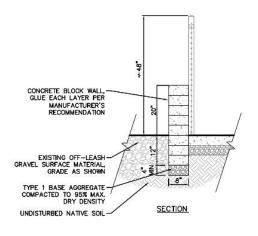
### Section C: Drainage Facility

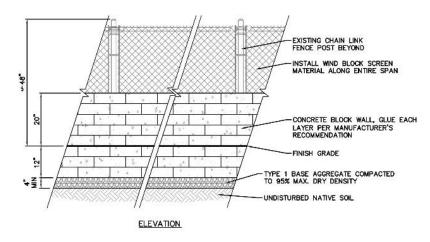


#### Low Retaining Wall









#### Airlock Gates to OLA






#### **Potential Site Furniture**







#### Swale





#### Potential Plant Palette











- Drought Tolerant & adaptable to harsh conditions
- Mix of deciduous & evergreen
- Provide shade
- Minimize maintenance (no fruit, pinecones, etc.)

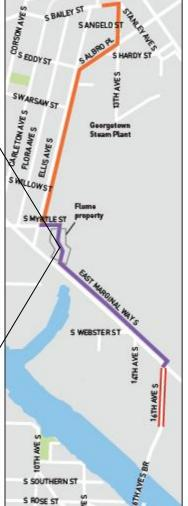
#### **OLA Cost Breakdown**

- Total Cost: \$1,312,000
  - General Conditions & Demolition: \$360,000
  - Grading & Site Surfacing: \$175,000
  - Domestic Water: \$110,000
  - Bioretention: \$410,000
  - OLA: \$165,000
  - Planting & Irrigation: \$80,000
  - Signage & Waste Receptacles: \$12,000

#### Georgetown to South Park Trail and the Flume

- New shared use path connecting the Georgetown and South Park communities.
- Communities share Library and community center





S THISTLE ST

S SULLIVAN ST

#### **Georgetown Connection**

Ellis, Albro, 13th: A walking/ biking path on Ellis Ave S, S Albro Pl, and 13th Ave S





Existing: Ellis Ave S





Existing: S Albro St

Existing: 13th Ave S

#### E Marginal Way S Connection

North side: A walking/biking path or protected bike lane on the north side of E Marginal Way



Existing: E Marginal Way S





- 16th Ave S: One-way protected bike lanes on both sides of 16th Ave S leading to the South Park bridge



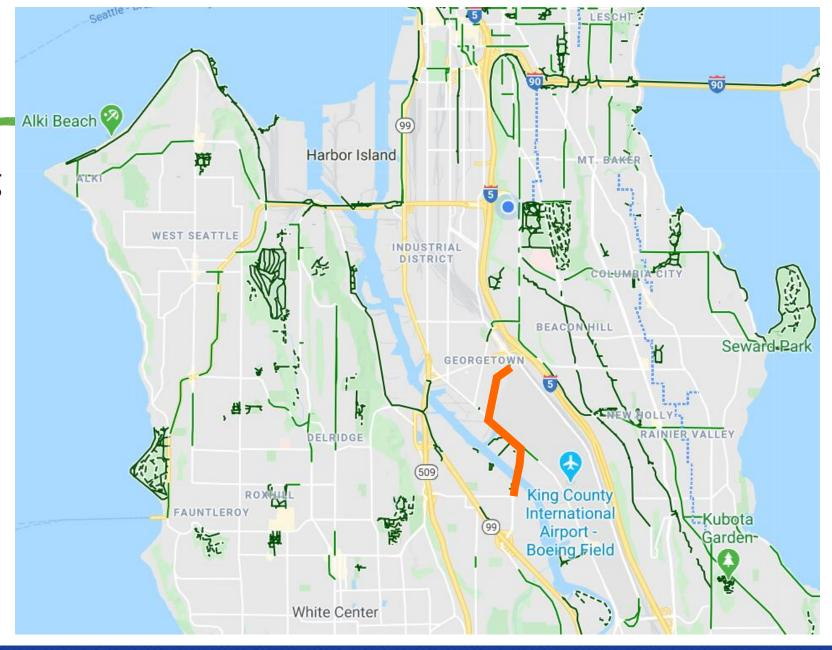


Existing: 16th Ave S (north of South Park Bridge)



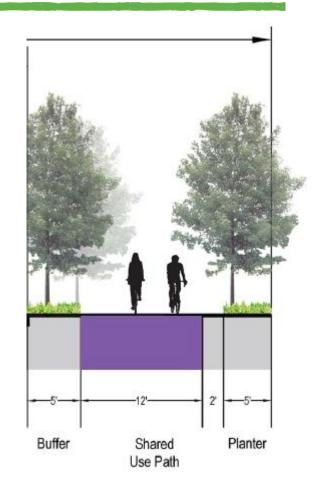
# Georgetown to South Park Trail context

- Green shows existing Bike facilities.
- Creates a new pedestrian and bike connection where none currently exist.



#### Georgetown To South Park Trail – Flume Section

- Community initiated project.
- 6 Letters of Support from Duwamish Valley Community Organizations.
- Designed for those walking, biking, and rolling.
- Design reduces user conflict.
- With the West Seattle bridge closed, community is concerned about experiencing grid lock traffic and the air pollution impacts of 100,000 more vehicles per day.



#### How proposal satisfies Street Vacation Guidelines for public benefit

- Support by the community via the community engagement process (Sec IV.A & IV.B)
  - Strong community support for OLA and trail at flume site predates this proposal, was confirmed in our Community Engagement Process, and continues to this day
- Improving race and social equity (Sec IV.A & IV.B)
  - Proposal creates amenity for traditionally underserved communities, is a part of the Duwamish Valley Action Plan, and addresses more recent impacts to these communities from the West Seattle Bridge closure

- Pedestrian and bicycle improvements (Sec IV.B.1)
  - Public benefit proposal includes pedestrian/bicycle trail
- Open spaces/green spaces (Sec IV.B.1)
  - Entire proposal is open space, including a good portion of green space

- Public nature of the project requiring the vacation (Sec IV.A)
  - SCL will be using the Diagonal vacation site for public utility purposes

- The level of the public benefit should be commensurate with the scale of the vacation project, in terms of: traffic volumes of vacated portion, size of project, size of vacated area (Sec IV.A)
  - Vacated portion has zero through-traffic
  - Contribution to the public benefit of \$3,802,000 in property and cash is more than double the \$1.5M size of the CIP project at the Diagonal site
  - Public benefit site is more than <u>three times</u> the size of the vacated portion and greater than the entire CIP project site.

- City may accept real property as a public benefit (Sec IV.B.3)
  - Considerable property is being provided as a public benefit
  - Public benefit proposal goes beyond property, including \$1,948,000 in financial commitment
  - Complete community amenity is created by committed partnership with sister City departments