University of Washington West Campus Site W27

Seattle, Washington



UNIVERSITY OF WASHINGTON :: WEST CAMPUS SITE W27 – SEATTLE, WA 08.10.2021 1

AGENDA

I. Project Introduction II. Project Vision **III. Schedule Overview** IV. Q&A



UNIVERSITY OF WASHINGTON :: WEST CAMPUS SITE W27 – SEATTLE, WA 08.10.2021 2

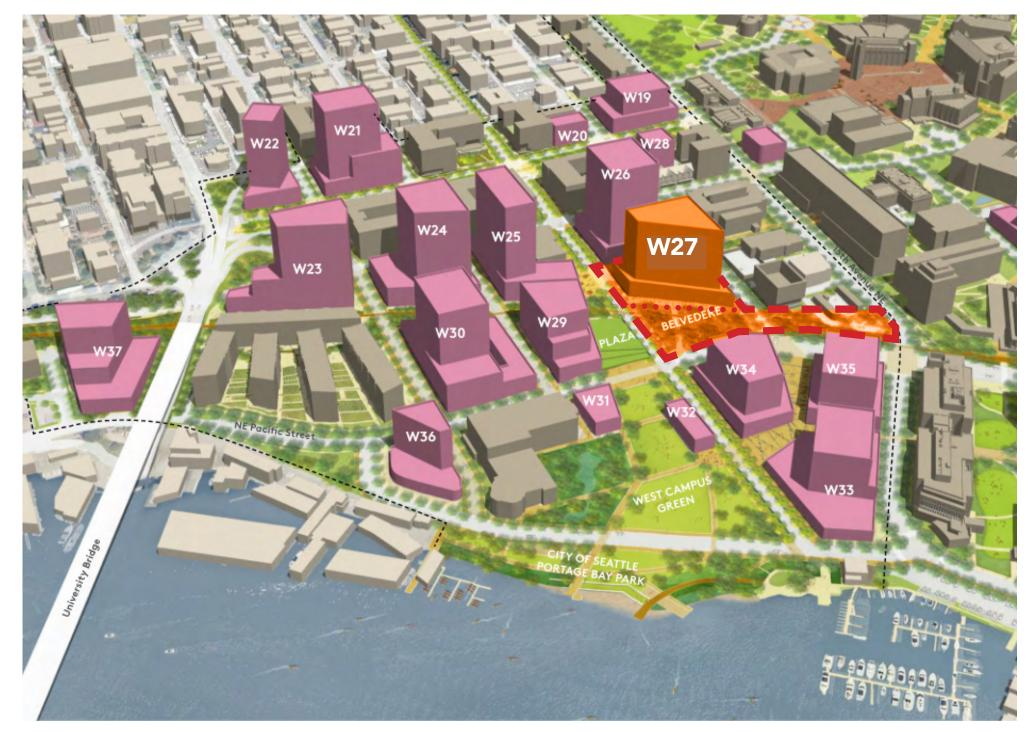
PROJECT OVERVIEW

• **Development Partnership with UW** –A Ground Lease where the Wexford team will Design, Build, Operate and Maintain the building pending Regent approval (November).

• The vision for Site W27 includes up to **340,000 square feet** of lab, office, classrooms, and meeting space that will foster collaborations with industry, government and UW.

• Site W27 will house the **UW Clean Energy Institute (CEI)**, an interdisciplinary research unit that supports the advancement of nextgenerationtechnology and the **Northwest Institute on Material Physics**, **Chemistry, and Technology (NW Impact)**, a joint research center of UW and the Department of Energy's Pacific Northwest National Labs (PNNL).

• The balance of the building will be developed for private and public tenants that have research and/or products and services aligned with the UW's education and research mission. Tenant focus on 'clean energy' as well as 'solutions for a healthy planet'.



WEST CAMPUS CONTEXT



W27 SITE

• West: Brooklyn Avenue NE –a green street acting as a main connector for pedestrians, bikes and vehicles in the north-south direction;

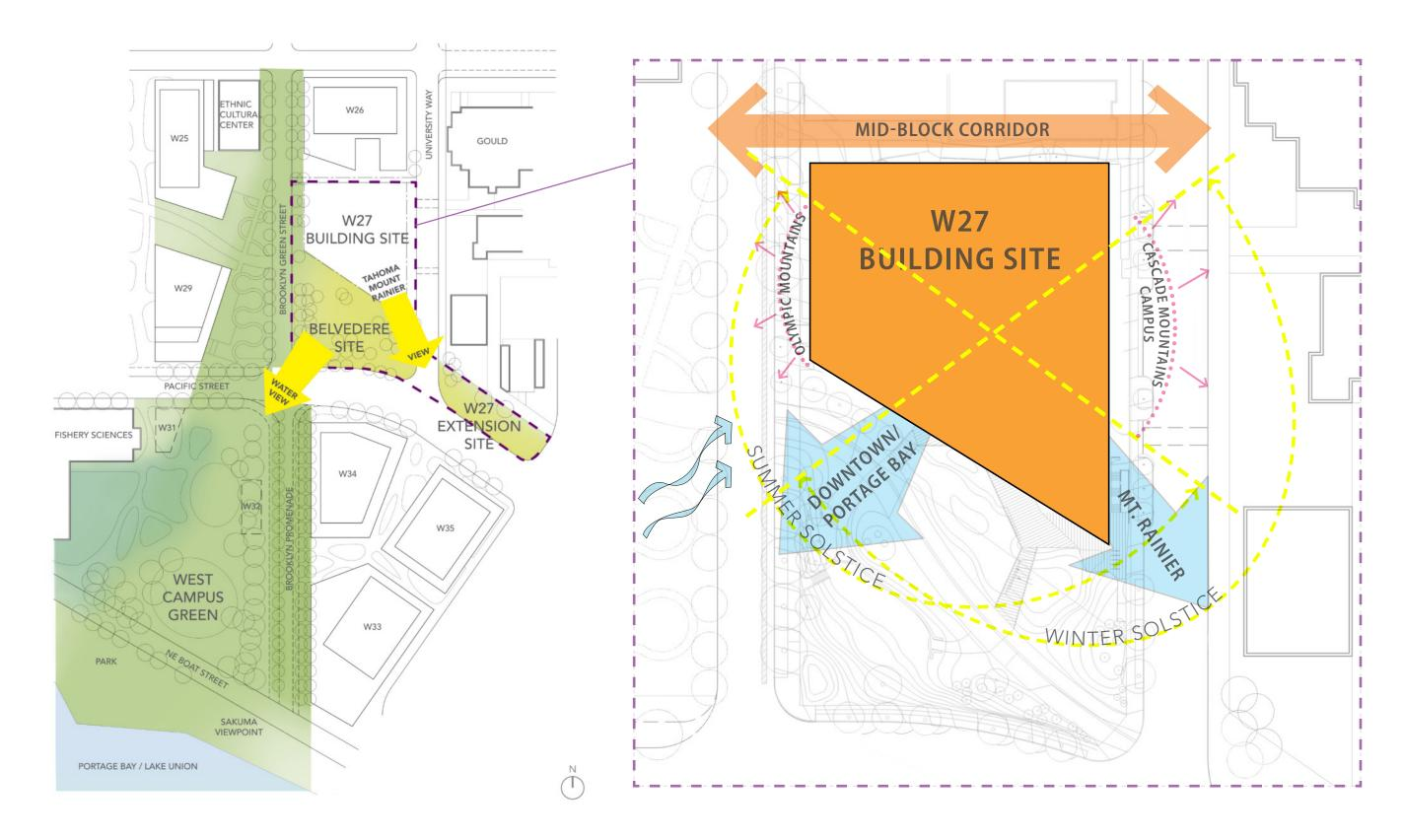
• **East**: University Way NE –a main northsouth thoroughfare referred to as "The Ave", with popular retail amenities as well as other commercial and residential development;

• North: a pedestrian walkway(Midblock Corridor) and future West Campus development site(W26) connecting West Campus to the Main Campus;

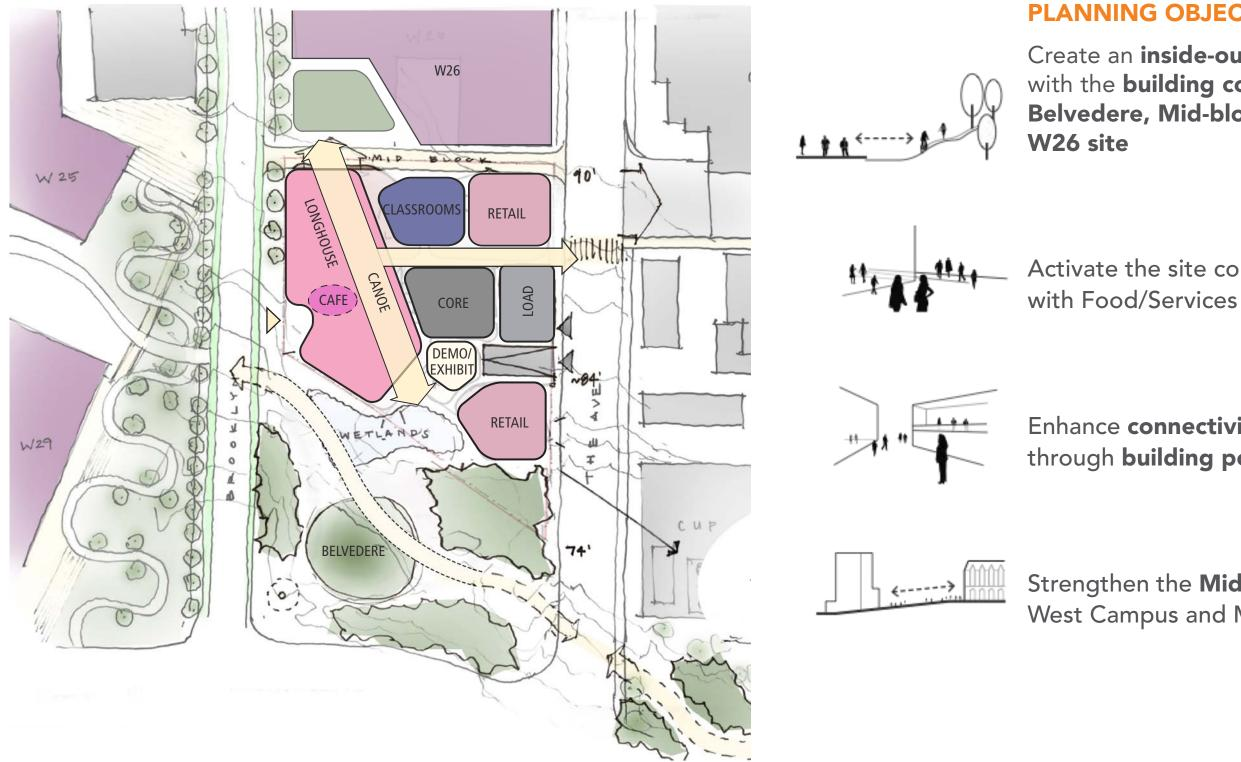
• **South**: The Project includes 2 sections of the Burke Gilman Trail; NE Pacific Street



VIEW OPPORTUNITIES



GROUND FLOOR ACTIVATION / ACTIVE EDGES





PLANNING OBJECTIVES

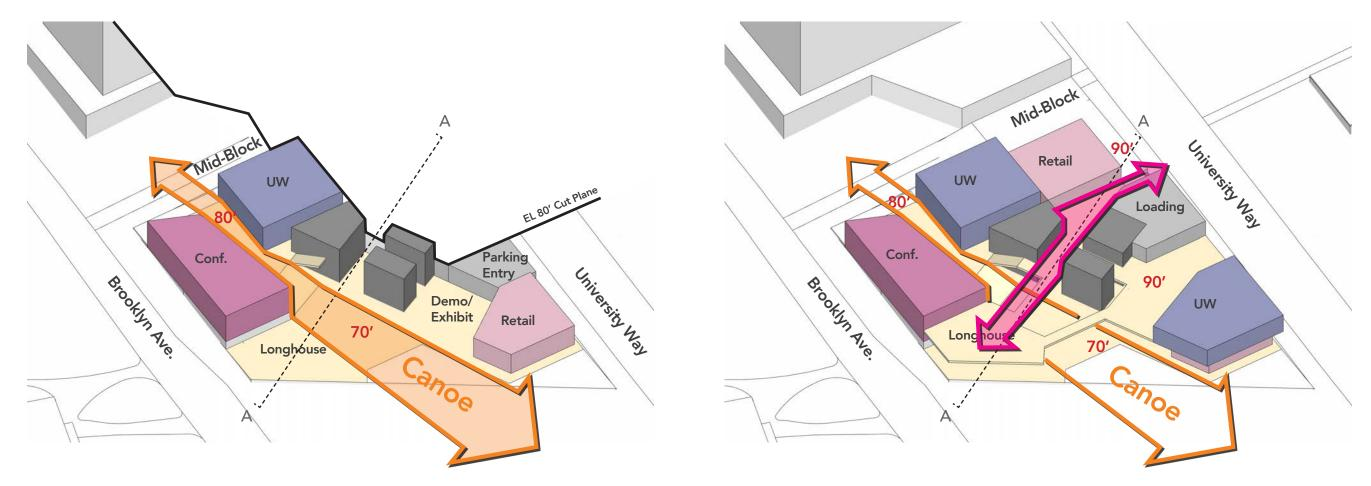
Create an inside-outside relationship with the **building community spaces** and Belvedere, Mid-block Corridor, and future

Activate the site corner along "The Ave"

Enhance **connectivity** across the site through **building porosity**

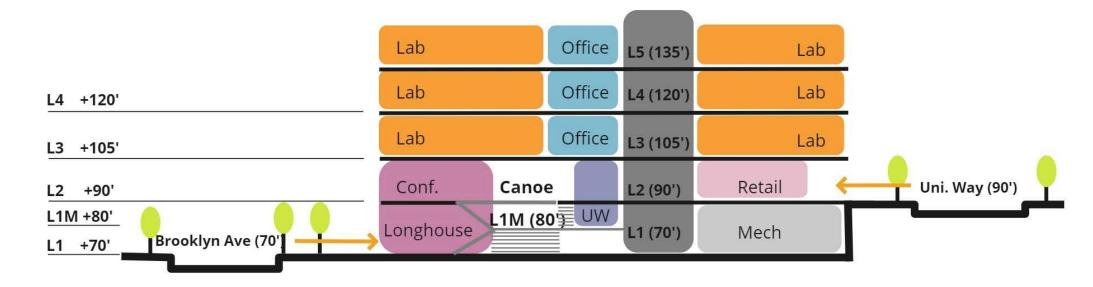
Strengthen the Mid-block Corridor between West Campus and Main Campus

GROUND FLOOR ACTIVATION



LEVEL 1 (70') & LEVEL 1M (80')

LEVEL 2 (90')



A-A SECTION

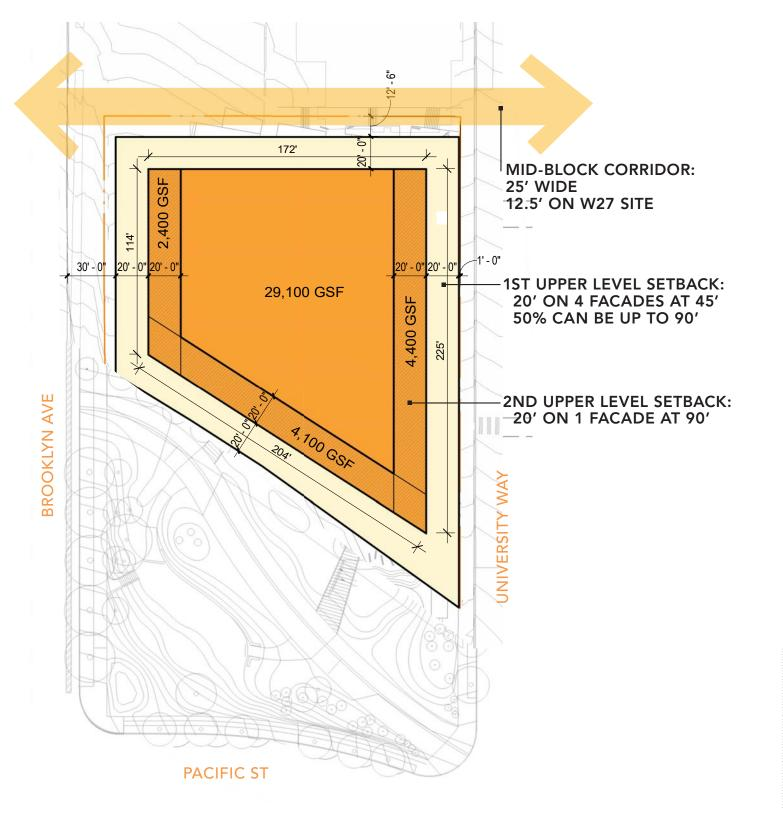


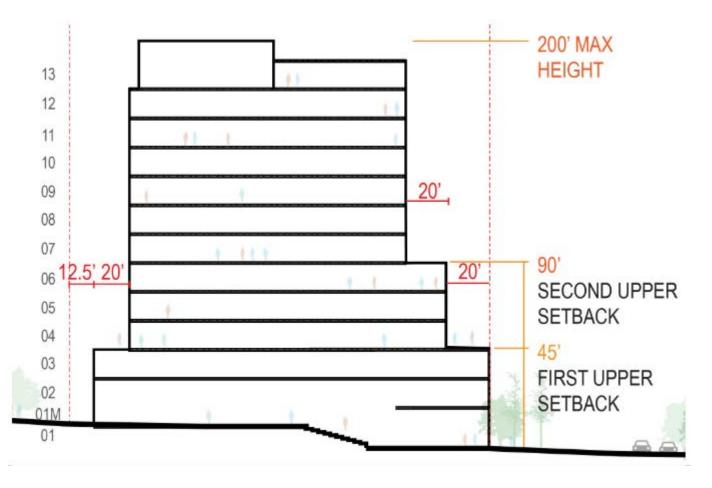
GROUND FLOOR ACTIVATION



UNIVERSITY OF WASHINGTON :: WEST CAMPUS SITE W27 – SEATTLE, WA 08.10.2021 9

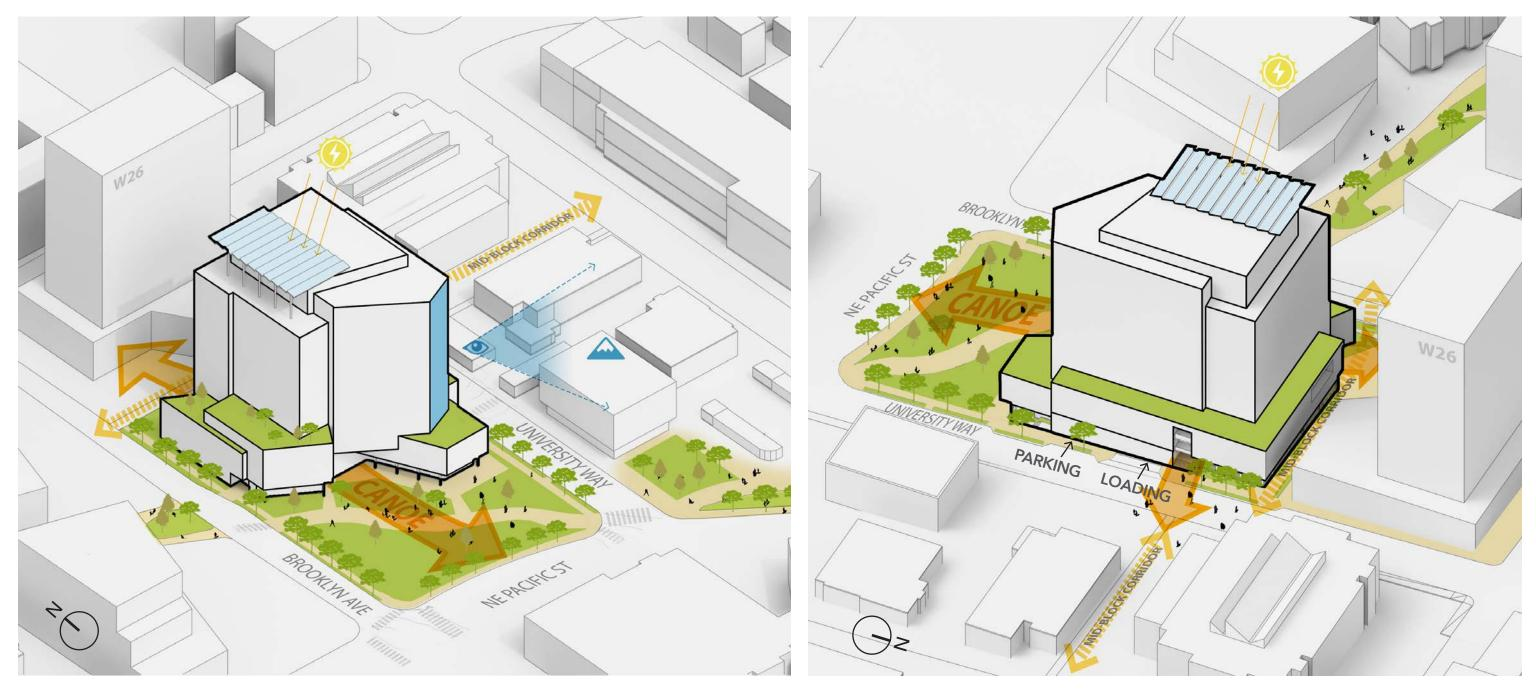
CAMPUS MASTER PLAN CONSTRAINTS





SITE ID	TOTAL MAXIMUM GROSS SQUARE FEET	MAXIMUM BLDG HT LIMIT	
W27(COMPUS MASTER PLAN STANDARD)	340,000	200	
FUTURE SCHEME	UP TO MAX	UP TO MAX	

BUILDING MASSING

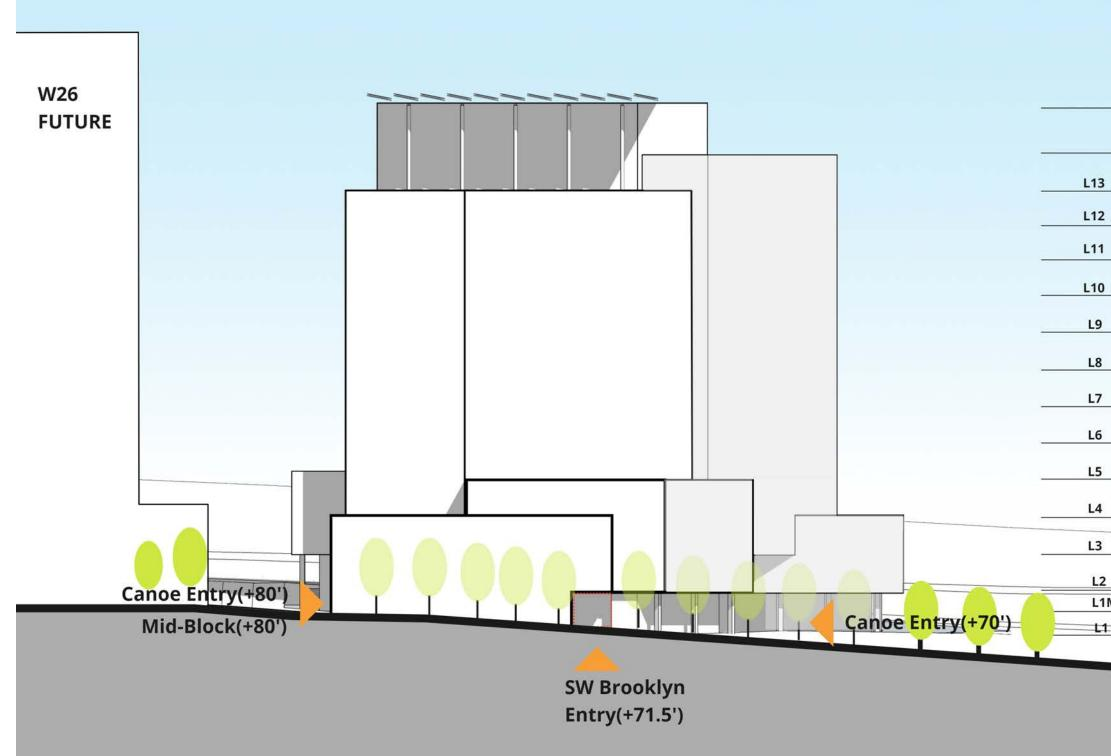


MASSING VIEW FROM SW

MASSING VIEW FROM NE



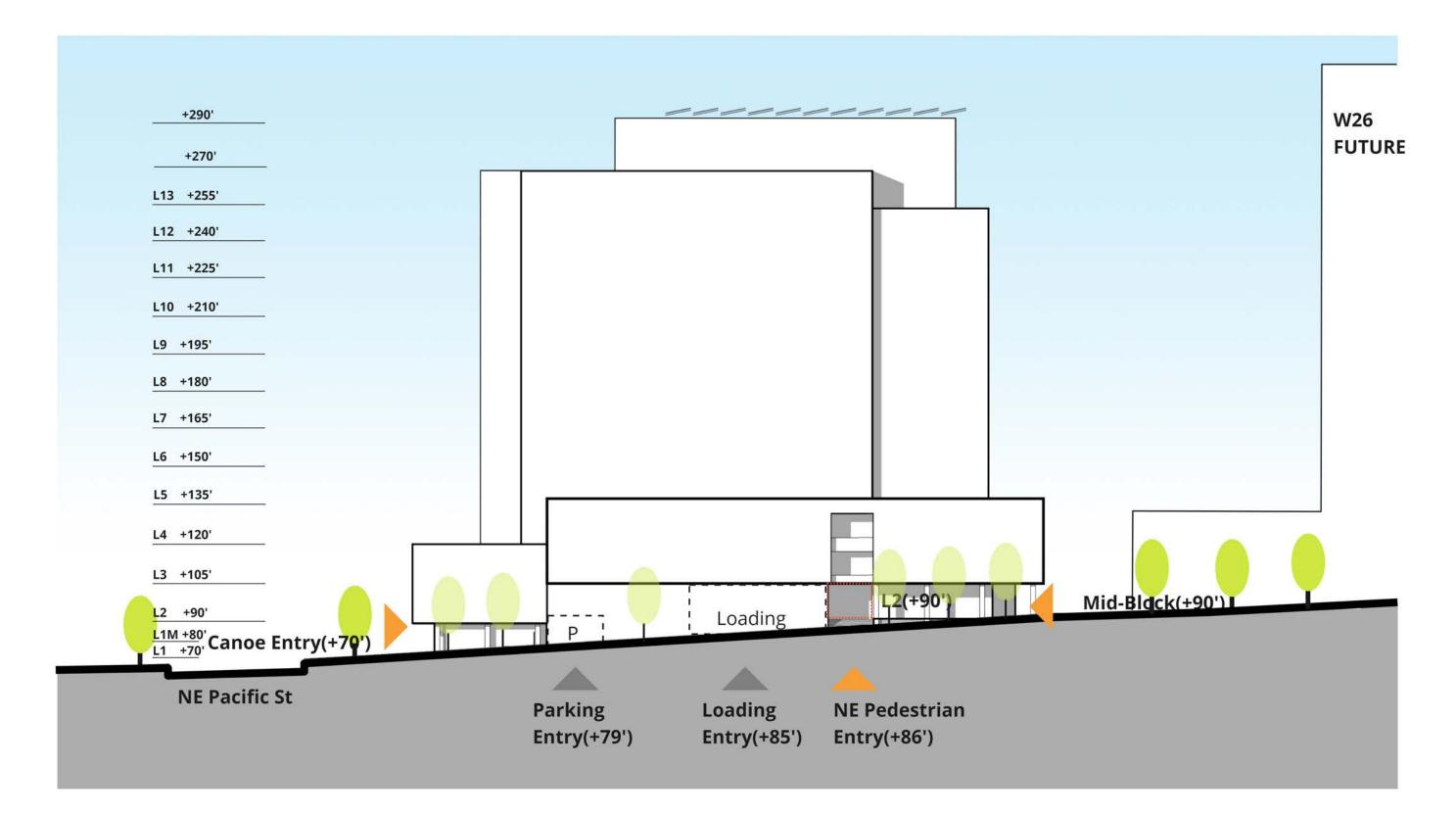
ELEVATION ALONG BROOKLYN AVE





+290'				
+270'				
+255'				
+240'				
+225'				
+210'				
+195'				
+180'				
+165'				
+150'				
+135'				
+120'				
+105'				
+90'				
M +80'				
+70'			-	
-	5			
NE Pa	acifi	c St		


ELEVATION ALONG UNIVERSITY WAY



VIEW FROM NE PACIFIC ST



LAND ACKNOWLEDGMENT - COAST SALISH PHILOSOPHY



I don't believe in magic. I believe in the sun and stars, the water, the tides, the floods, the owls, the hawks flying, the river running, the wind talking. They're measurements. They tell us how healthy things are. How healthy we are. **Because we and they** are the same.


— Billy Frank Jr. Nisqually Tribe

WETLAND






MEADOW





FOREST EDGE






UNIVERSITY OF WASHINGTON :: WEST CAMPUS SITE W27 – SEATTLE, WA 08.10.2021 18

HERITAGE STONE








SITE PLAN



BELVEDERE CONCEPT



LEGEND



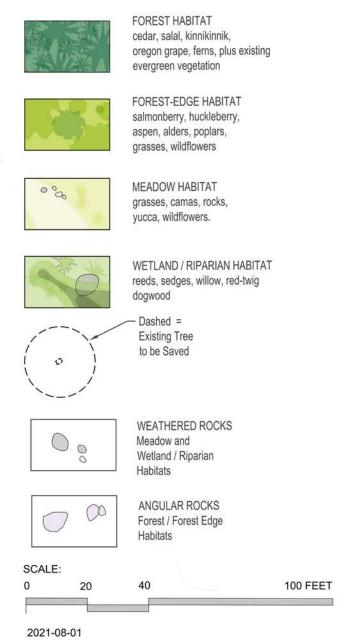


NORTH SITE MID-BLOCK CORRIDOR

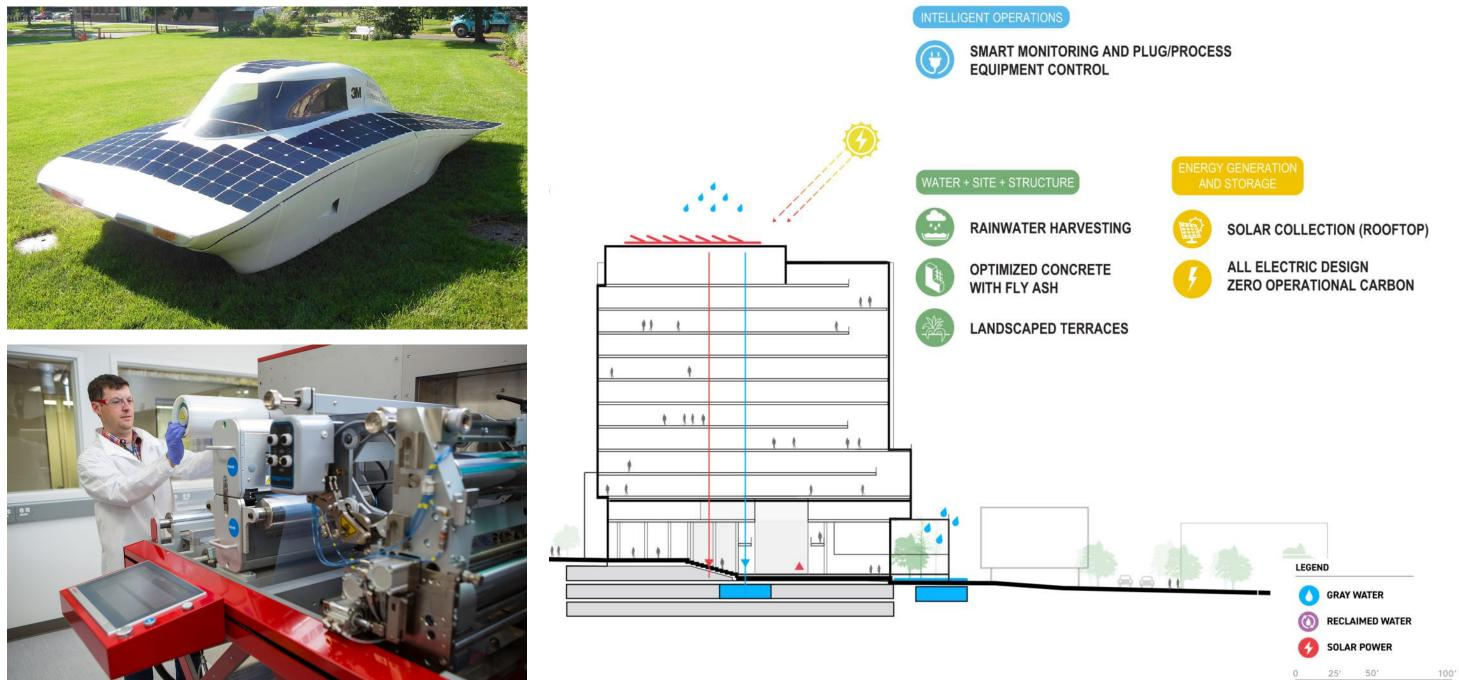




LEGEND



CLEAN ENERGY - FUTURE

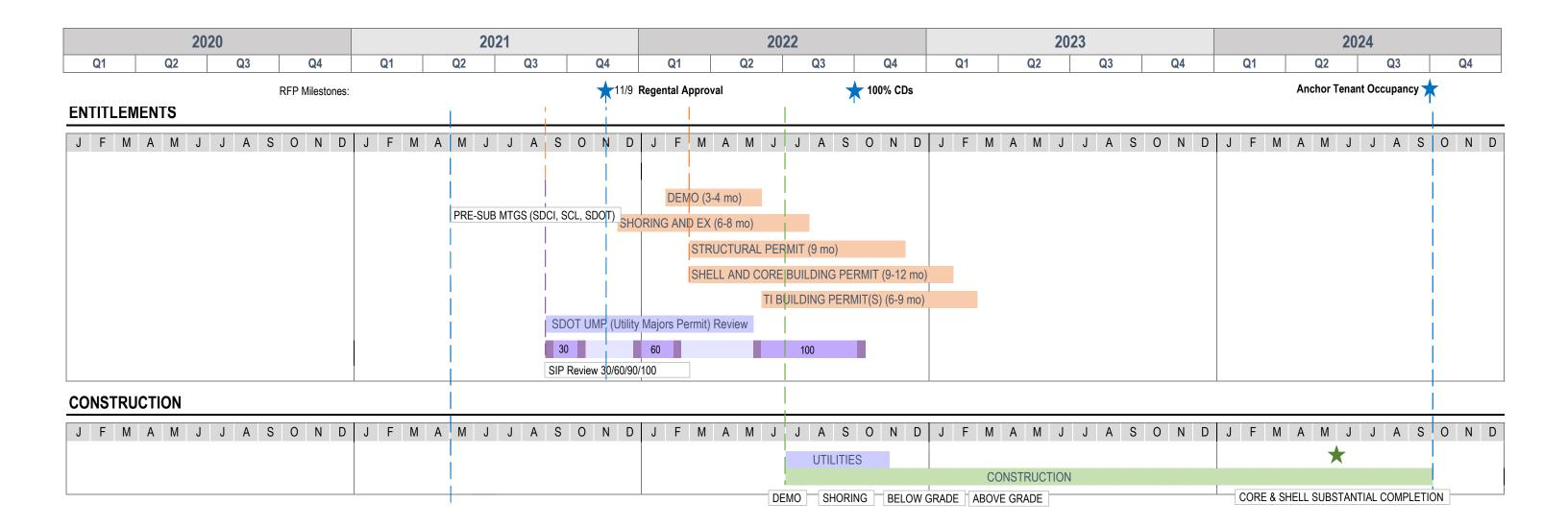








SCHEDULE OVERVIEW





Q & A

