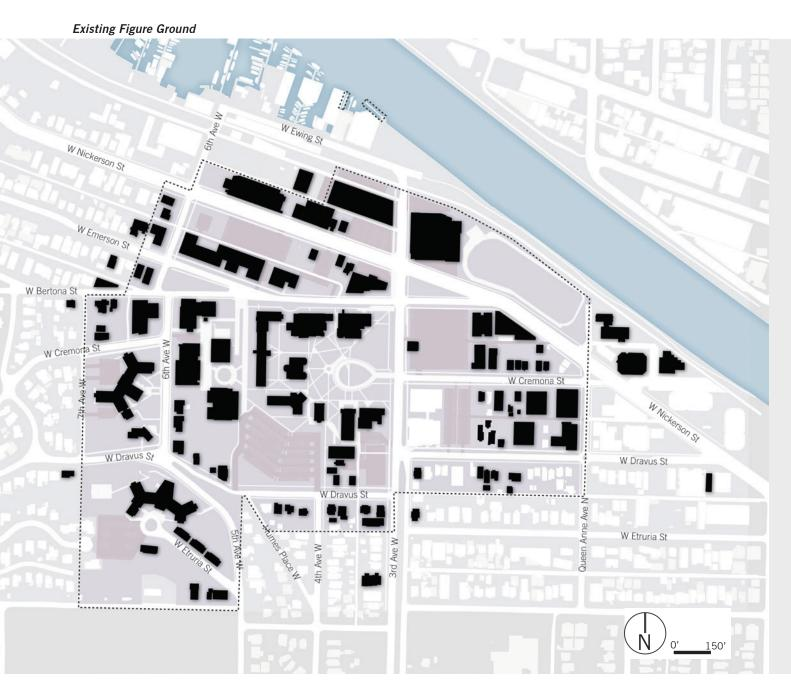
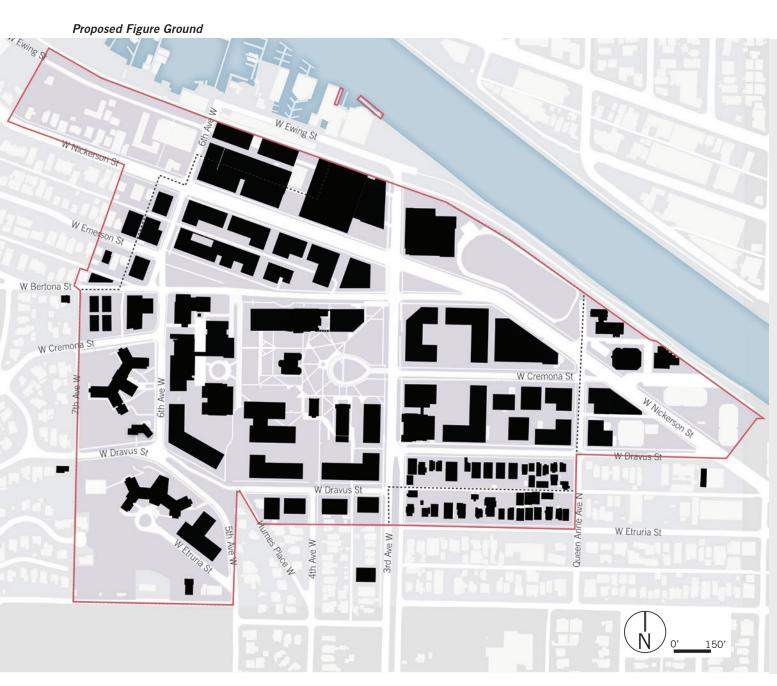


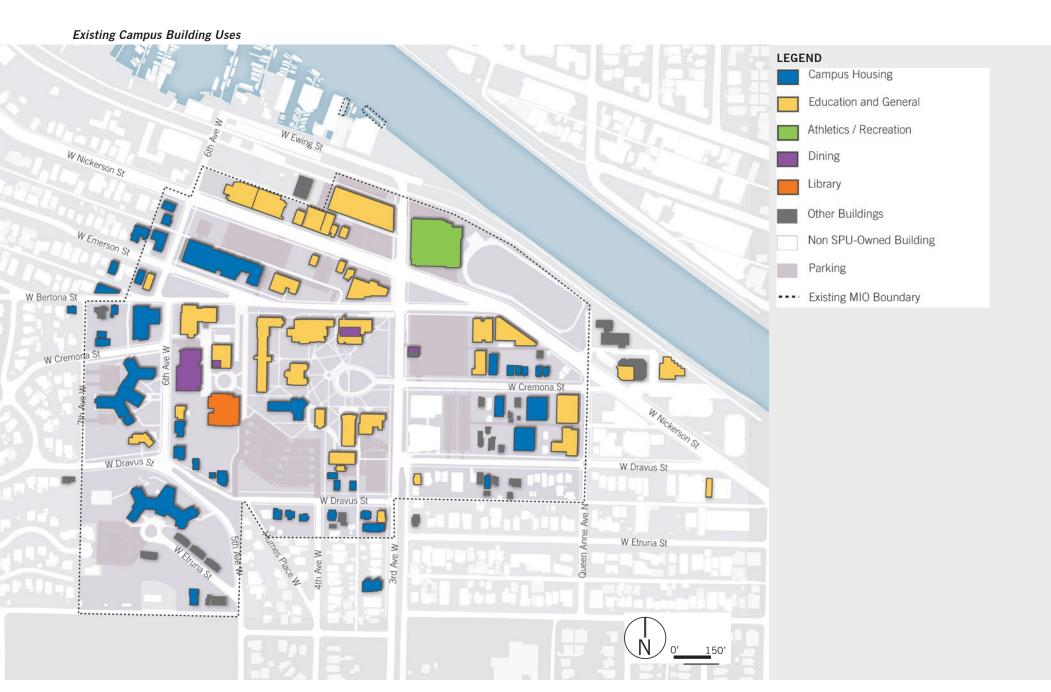
### **AGENDA**

- Existing Figure Ground
- Proposed Figure Ground
- Existing Campus Building Uses
- Long-Term Building Uses
- Open Space Per 2000 MIMP
- Existing Tree Canopy
- Proposed Open Spaces
- Proposed Designated Open Spaces
- Existing Zoning and MIO Overlay
- Proposed Zoning and MIO Overlay
- Height and Setback- Plan
- Height and Setback- Section
- Existing Massing
- Long Term Massing
- Overall Massing

# CAMPUS-WIDE OVERVIEW







Long Term Building Uses **LEGEND** Structured Parking Future Education & General Existing Education & General Mixed Use with Complimentary Parking Recreation Mixed Use with Housing Above Residence Hall with Ground Level E&G Future Housing W Bertona St Existing Housing Existing MIO Boundary Proposed MIO Boundary W Cremona St W Cremona St W Dravus St W Etruria St



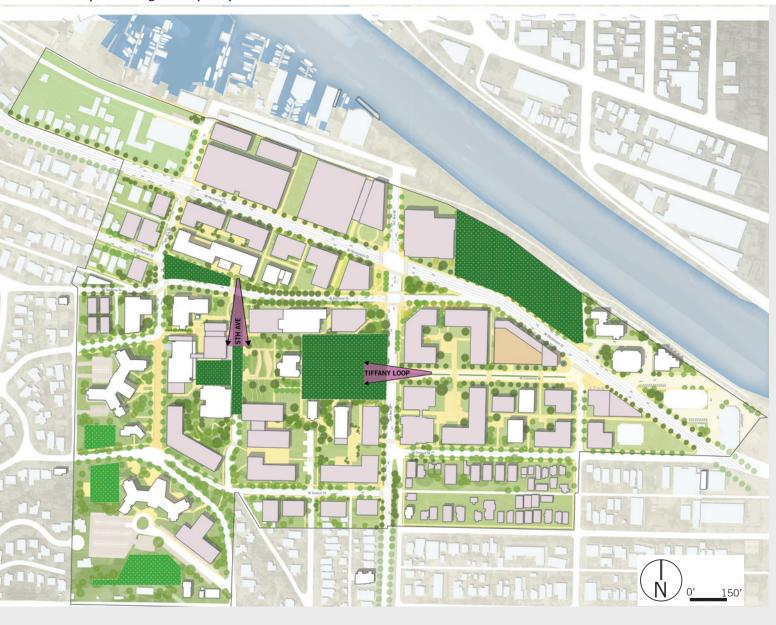


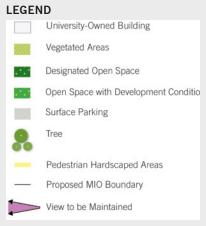
# Proposed Open Spaces

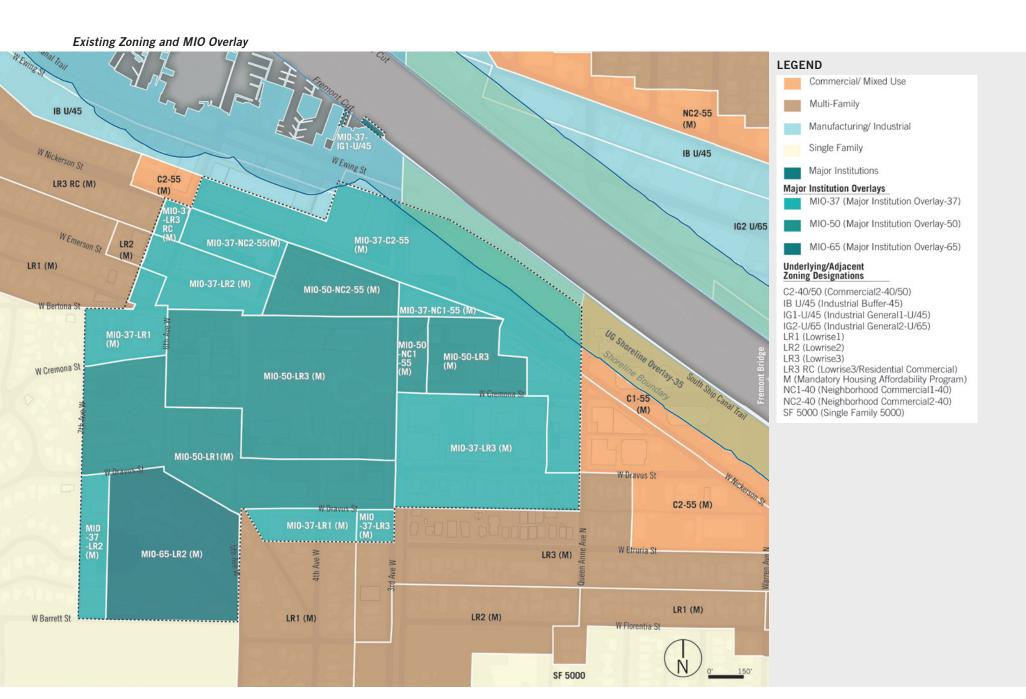


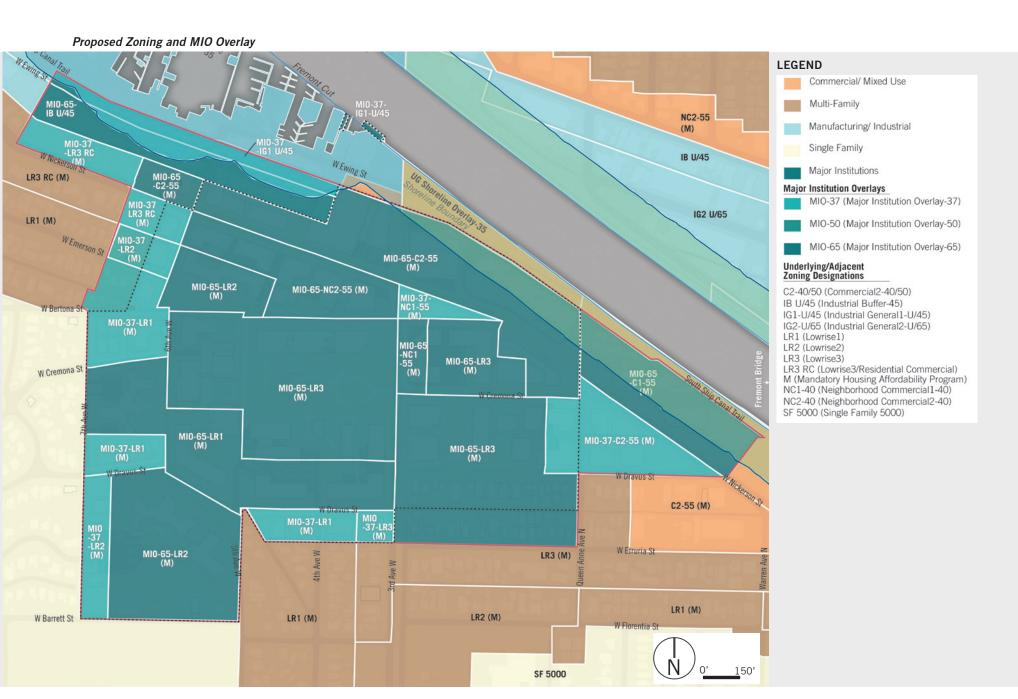


### Proposed Designated Open Spaces

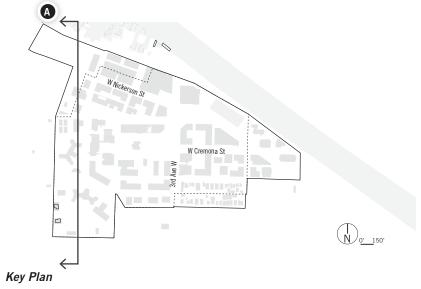








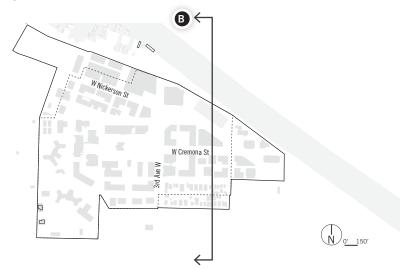
# Proposed Campus Sections



Proposed Zoning in MIO Boundary
Existing Zoning in MIO Boundary

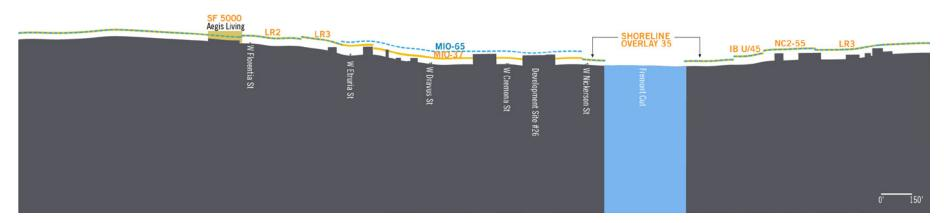


# Proposed Campus Sections



Key Plan

Proposed Zoning in MIO Boundary
Existing Zoning in MIO Boundary



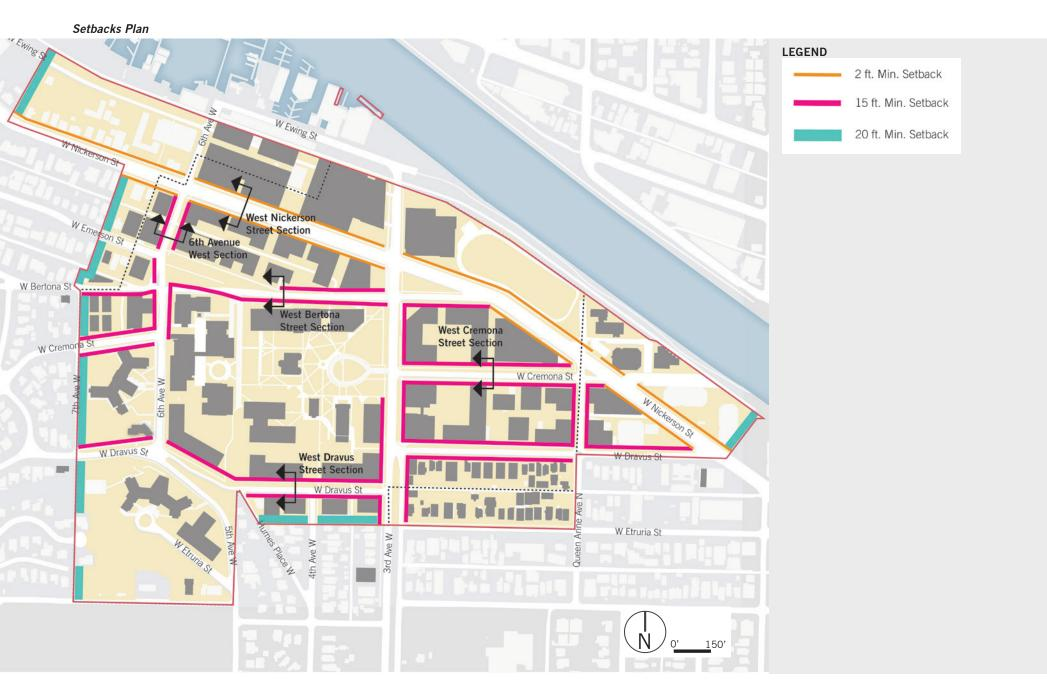
# Proposed Campus Sections

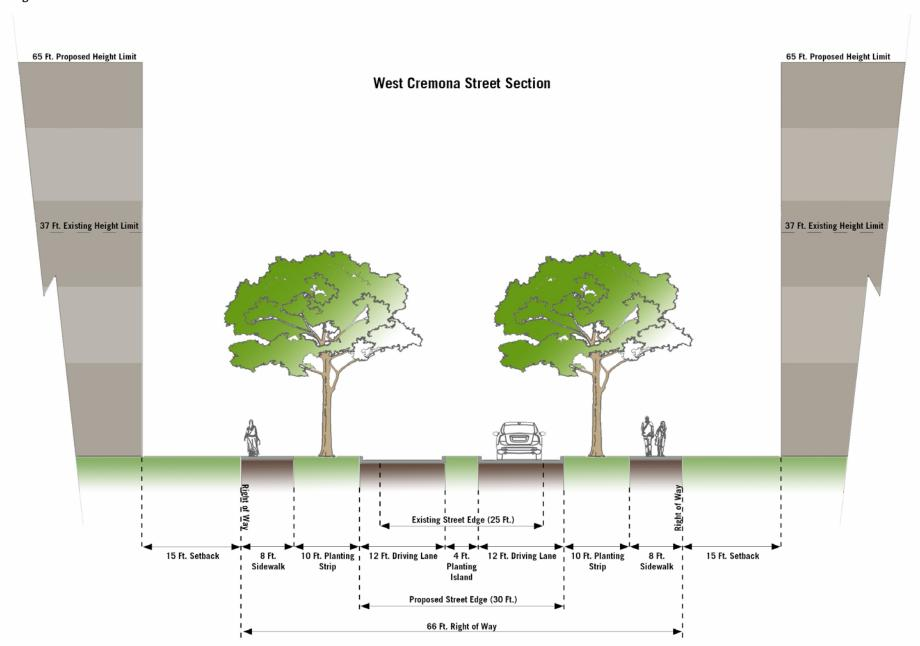


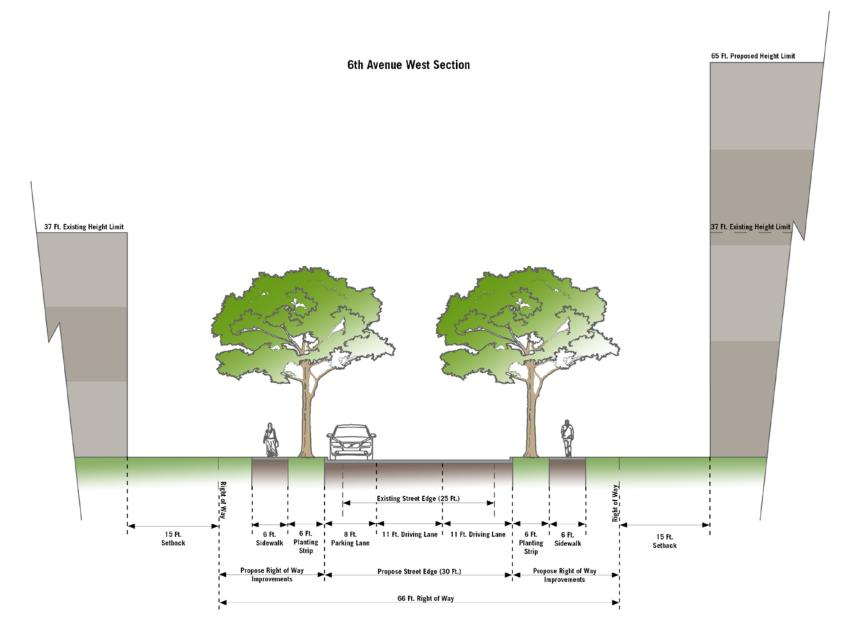
Key Plan

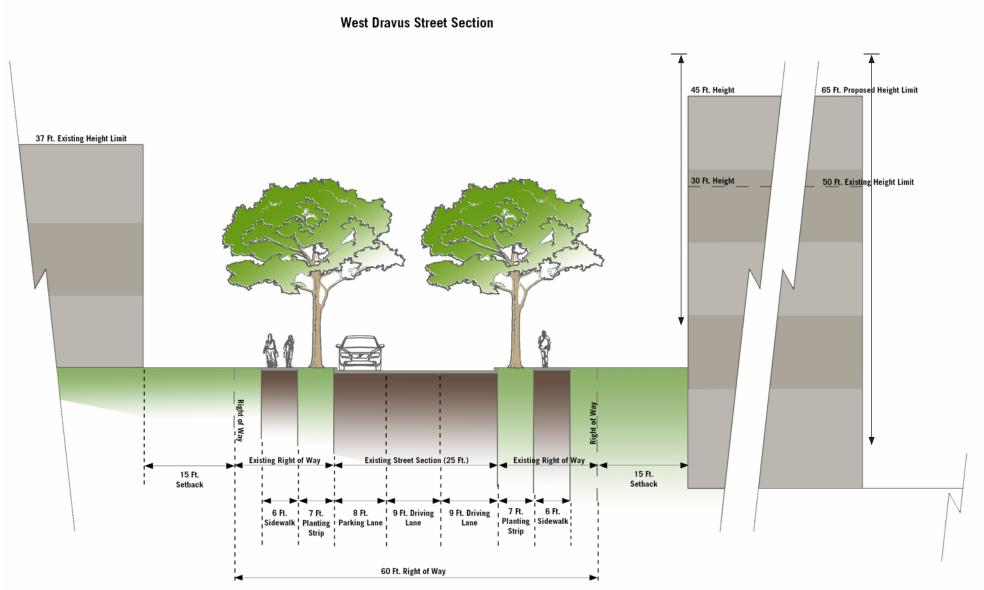
Proposed Zoning in MIO Boundary
Existing Zoning in MIO Boundary





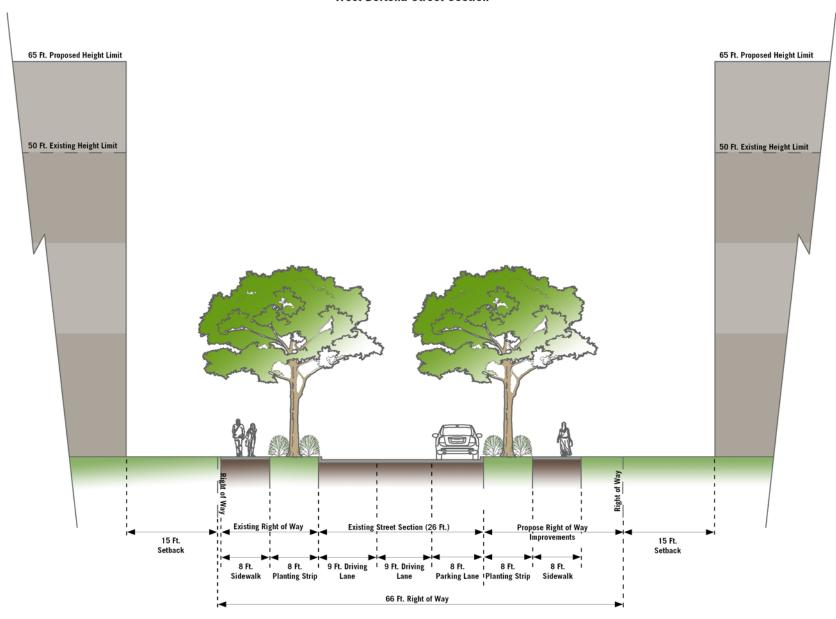




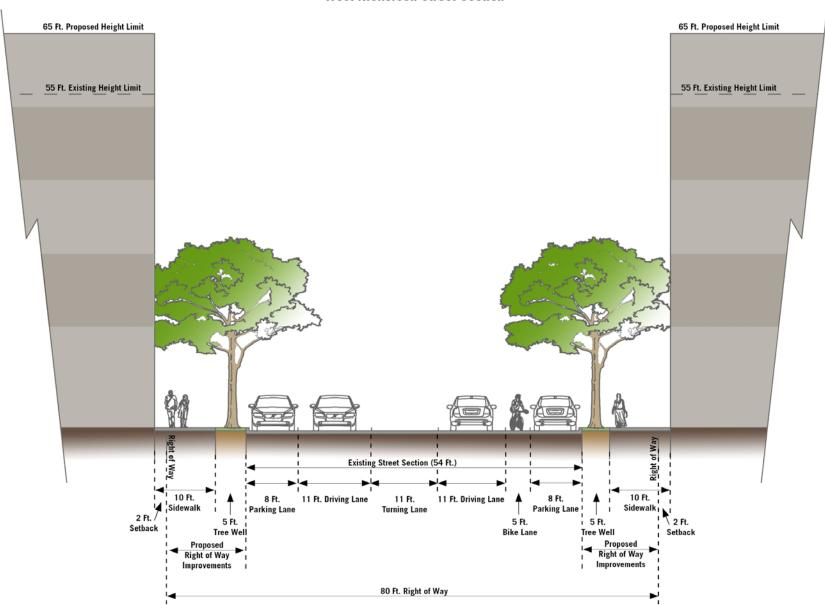




### **West Bertona Street Section**



### **West Nickerson Street Section**



# Existing Massing







