City of Seattle Draft Environmentally Critical Areas Code



Maggie Glowacki
City of Seattle
Department of Planning and Development
(206) 386-4036
Margaret.Glowacki@seattle.gov

Nick Welch
City of Seattle
Department of Planning and Development
(206) 684-8203
Nicolas.Welch@seattle.gov

Overview

- 1. What are Environmentally Critical Areas (ECA)?
- 2. Reasons for ECA update
- 3. Components of the update
- 4. Update process
- 5. Proposed changes Heron Habitat

What are Environmentally Critical Areas?



- Aquifers
- Landslide-Prone and Steep Slope Areas
- Peat bogs
- Streams
- Small lakes
- Shorelines
- Wetlands

ECA Background

- 1990 Washington State's response to rapid growth was the 1990 Growth Management Act (GMA)
- 1992 GMA-required protection of Environmentally Critical Areas
- 1995 New requirement to use Best Available Science to protect ECAs with "special consideration" for protecting anadromous fish (e.g., salmon)
- 2015 No new requirements; update ECA regulations for clarity and continued compliance with GMA

Requirements for the 2015 ECA Update

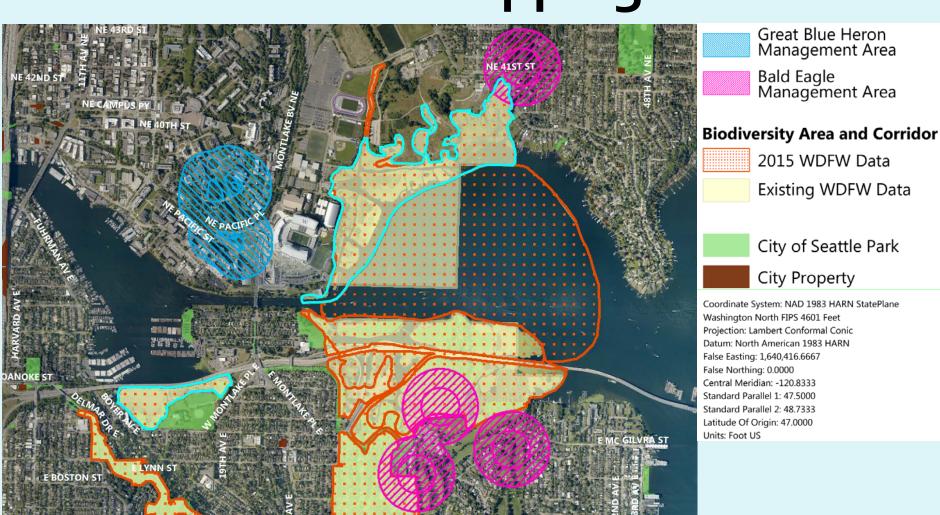
- Review regulations for compliance with GMA
- Best Available Science
- Public participation plan
- Develop policies and regulations



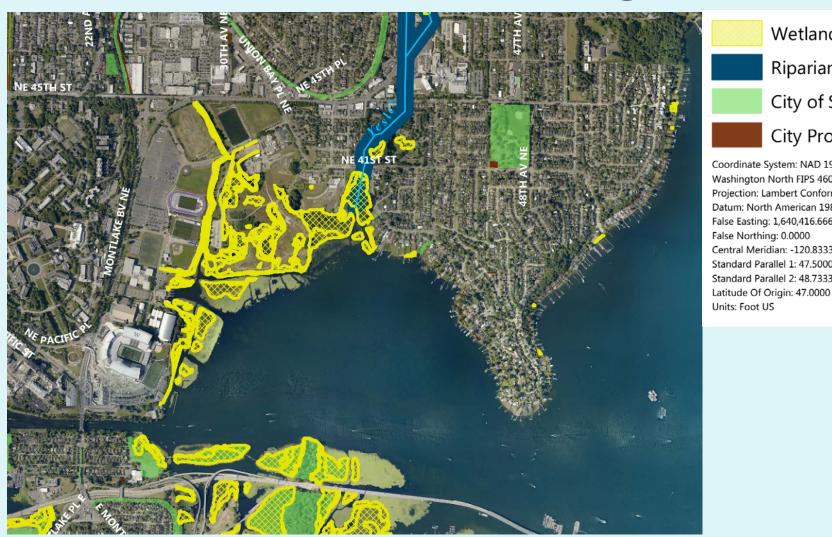
Process

- Public outreach via website and meetings
- Public Open House
- Summary of identified changes February 2015
- Proposed policy changes February 2015
- Proposed regulatory changes October 2015
- Public input throughout process.
- SEPA
- Mayor's Approval
- City Council Public Hearing and Approval

ECA Mapping



ECA Mapping



Wetland

Riparian Corridor

City of Seattle Park

City Property

Coordinate System: NAD 1983 HARN StatePlane Washington North FIPS 4601 Feet Projection: Lambert Conformal Conic Datum: North American 1983 HARN False Easting: 1,640,416.6667 False Northing: 0.0000 Central Meridian: -120.8333 Standard Parallel 1: 47.5000 Standard Parallel 2: 48.7333


Units: Foot US

Existing ECA Regulations

Section **25.09** of the Seattle Municipal Code

The current regulations:

- 1. Define ECAs
- Establish exempt development (e.g., maintenance and repair)
- 3. Specify **submittal** requirements



Existing ECA Regulations

- 4. Establish specific
 development standards
 for each ECA type
- Outline variance process for development on steep slopes
- 6. Outline **exception** process for lots predominantly ECA



Proposed Changes

- Clarification of code were needed
- Steep Slope unit lot subdivision standards
- Wetland increase setback for Type III wetlands with moderate to high habitat function 85 to 110 feet
- Heron Habitat Director's Rule



Update to Heron Habitat Protection DR 5-2007



Seven Heron Colonies







North Beach 2 & 3

NW 93 RD ST NW 92 ND ST NW 100TH ST

NE Seattle 4

Seven Heron Colonies



UW Campus 5


Duwamish Greenbelt 6 & 7



UFC Recommendations - 2010

Retain trees: 6" dbh or larger screening trees year round (decrease from 22" dbh during nesting season)

15-ft Building setback: Require a landscape planting plan approved by DPD.



Updated Great Blue Heron Director's Rule

√Retain trees: 6" dbh or larger screening trees year round

√ 15-ft Building setback:
Include additional detail that
native vegetation is required
and this plan is required to be
approved by DPD based on the
standards.



Updated Great Blue Heron Director's Rule Additional Changes

Include year round buffer: 197-ft if vegetation is removed mitigation to replace habitat loss is required using mitigation sequencing.

Great Blue Heron Nesting Colony:

-Clarify no development is allowed within the GBH nesting colony & -Protect a nesting colony for 10 years after last known nesting season.

Definitions: update and add additional terms.



Additional Information or Questions

Visit the project websites:

www.seattle.gov/dpd/codesrules/ changestocode/ecaupdate/whatwhy

- Email or call:
 - Nick Welch:
 (206) 684-8203
 nicolas.welch@seattle.gov
 - Maggie Glowacki
 (206) 386-4036
 maggie.glowacki@seattle.gov

