
Washington Park Arboretum



Multi-use Trail

February 27, 2014









Public Information Campaign

Meetings	Date	Other Outreach: Websites		
Friends of Seattle Olmsted Parks	6/6/2011	Seattle Parks and Recreation Arboretum Multi-Use Trail Project Information		
ABGC Project Presentation	6/8/2011	University of Washington Botanic Gardens 520 Updates		
		WSDOT: "SR 520 Bridge Replacement Program Updates"		
Public Meeting #1: "Multi-Use Trail"	6/8/2011	WSDOT: "SR 520 Bridge Replacement Project Mitigation Presentation"		
		Blogs 2014		
Public Meeting #2: "Multi-Use Trail"	8/31/2011	Montlaker Neighborhood Blog: "New Multi-Use Trail Coming to the Arboretum"		
Seattle Bicycle Advisory Board	4/4/2012	Montlake Community Club Blog: "Feb 27 Arboretum Multi-Use Trail Approaching Final Design"		
Seattle Pedestrian Advisory Board	5/12/2012	Madison Park Blogger: "Arboretum Rehab Plan Revealed"		
Seattle Design Commission	5/3/2012	Seattle Bike Blog: "State Will Fund New Arboretum Trail"		
Fiends of Seattle Olmsted Parks	1/6/2014	Sustainable City Network: "Arboretum & WSDOT Reach \$7.8 Million Agreement"		
Seattle Bicycle Advisory Board	1/8/2014	Seattle Parks and Recreation "Parkways" Blog (1/24)		
Madison Community Council	2/3/2014	Seattle Parks and Recreation "Parkways" Blog (2/14)		
Seattle Pedestrian Advisory Board	2/12/2014	News Sources 2014		
		King 5 News: "Arboretum Trades Empty Ramps for New Trails"		
Public Meeting #3: "Multi-Use Trail"	2/27/2014	Komo 4 News: "Arboretum Gets \$7.8 Million for New Trail, Improvements"		
Montlake Community Council	3/4/2014	Seattle Times: "State to Tear Down Highway 520 'Ramps to Nowhere'"		
ABGC Tour of Trail	3/12/2014	Curbed Seattle: "Washington Park Arboretum Getting \$7.8M Facelift"		
Seattle Design Commission	3/20/2014	Madison Valley News: "Arboretum Multi-Use Trail Public Meeting"		
		Capitol Hill Times: "Arboretum to Undergo Historical Expansion, Remove Bridges to Nowhere"		
Committee and board meetings listed		Press Releases 2014		
are open to the public		Arboretum and WSDOT Reach Ground Breaking \$7.8 Million Agreement		









Public Meeting Input

Public Comments	Planning & Design Response		
"Will you use pervious/rough material for the trail as a natural traffic calming device to passively slow speeds?"	The Multi-Use Trail surface will be a special mix of coarse asphalt for traffic calming and traction.		
"I am very concerned about bike commuters on the trail." "Bike/pedestrian conflict will ensue and pedestrians won't use it."	Toole Design Group, specializing in bicycle/pedestrian planning and design, was hired as part of the design team to analyze the corridor and recommend traffic calming measures.		
"Why are we not using Arboretum Drive for biking?"	A connection to Arboretum Drive is included as part of a counter-clockwise loop through the Arboretum providing better access to a diversity of users and to new areas.		
"Multi-use trails can be very dangerous for pedestrians because of speeding bicycles."	We interviewed members of local bicycle clubs and bicycle commuters who articulated their preferred route will remain Lk Washington Blvd or the Lk Washington Loop through Montlake.		
"Can you design better access to neighborhood." "Is it possible to connect Wilcox Bridge to bring neighborhood in?"	Neighborhood connections to the Multi-Use Trail will be provided and enhanced at five major access points.		











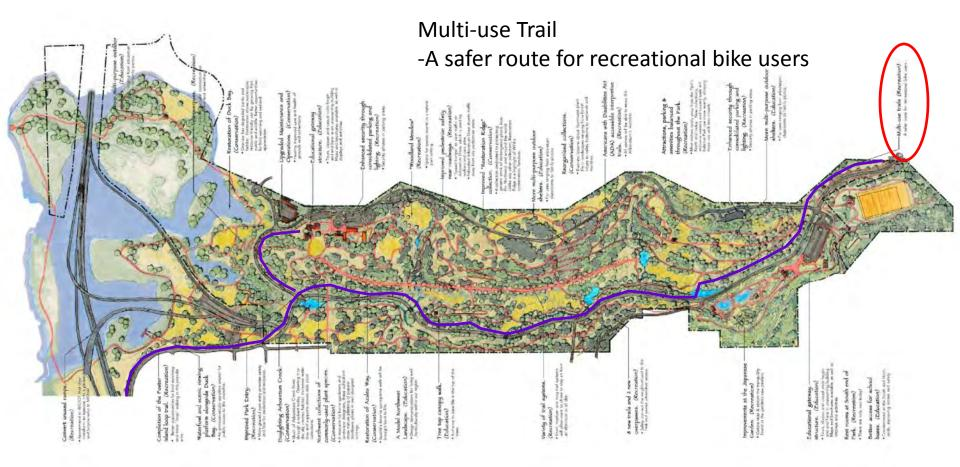








Renewing Washington Park Arboretum Master Plan – December 2000













Arboretum Master Plan Goals

- Increase awareness and visitors
- Enhance natural environment
- Arboretum Drive safety for all users
- Improve surfacing accessibility
- Improve appropriate recreational bicycle access through Washington Park Arboretum
- Improve pedestrian entrances











Arboretum Master Plan Goals

- Improve connections east and west of Lake Washington Boulevard
- Increase habitat diversity Restore the natural function of Arboretum Creek
- Promote an increase in un-structured recreation building of education, display and conservation
- Reduce crime and the magnitude of potentially unsafe locations

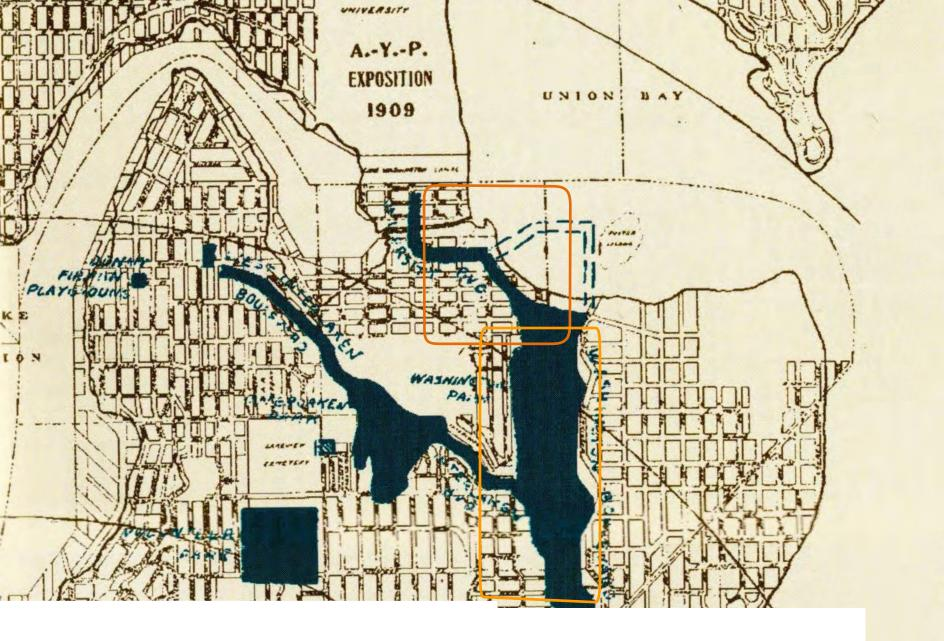






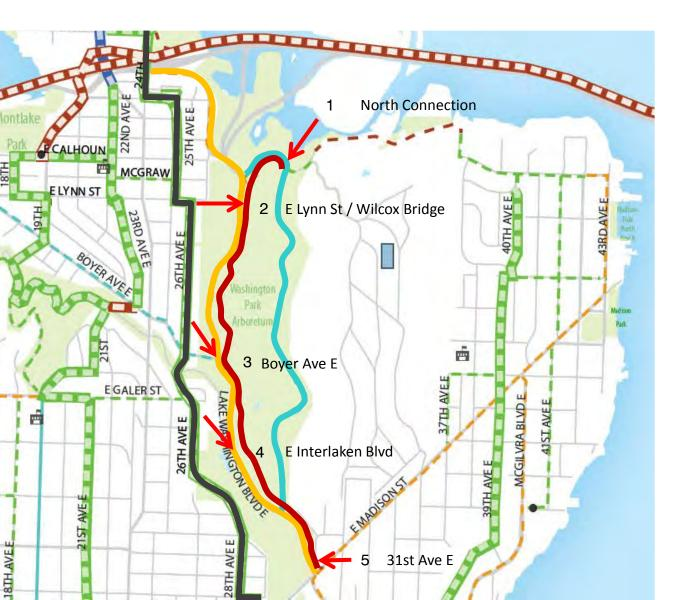






Olmsted Boulevard System

Bicycle Through-Traffic Alternatives to Multi-Use Trail



Alternatives

Lake Washington Blvd (Existing Sharrow)

Lake Washington Loop (Existing Signed Route)

Arboretum Drive
(Existing "Shared street")

Multi-Use Trail
(Future Off Street)

Citywide Network

Existing	Recommende	ed
		Off street
	*****	Cycle track (protected bicycle lanes)
		Neighborhood greenway

Local Connectors

Existing	Recommended			
		Off street		
		Cycle track (protected bicycle lanes)		
		In street, minor separation		
		Neighborhood greenway		
		Shared street		

Pedestrian Master Plan Goals

- Safety Reduce the number and severity of crashes involving pedestrians
- Vibrancy Develop a pedestrian environment that sustains healthy communities and supports a vibrant economy
- Equity Make Seattle a more walkable city for all through equity in public engagement, service delivery, accessibility, and capital investments
- Health Raise awareness of the important role of walking in promoting health and preventing disease

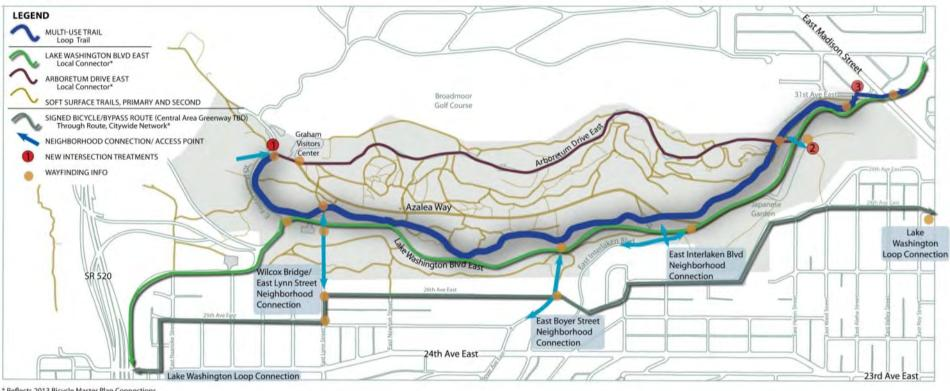








Circulation



^{*} Reflects 2013 Bicycle Master Plan Connections









Circulation Hierarchy

CIRCULATION HIERARCHY	ROUTE NAME	USER	Traffic Control and Messaging	Character/ Context
THROUGH or DIRECT ROUTES Citywide Network*	Signed Bicycle/Bypass Route (Central Area Greenway TBD)	አ⇔ ፞፠ዼ	Signed 25 mph, no centerline	Local street- wide, flat, straight
SCENIC LOOPS Local Connectors*	Lake Washington Boulevard	À ← A	Signed 25 mph, speed humps, traffic control	Collector arterial roadway - wide, flat, with gentle curves
	Arboretum Drive	\$ ₩ \$\$\$	Closed to through traffic	Access roadway - narrower, rolling terrain, gentle curves
	Multi-Use Trail	አ ቆ፠ጜ	Accessible paved path	Loop Trail - rolling terrain, curvy alignment, connected but not direct
	Azalea Way	À	None	Pastoral path - narrow, indirect, circuitous
	Soft-surface path	À	None	Pastoral path - very narrow, indirect, circuitous

^{*}Reflects 2013 Bicycle Master Plan Designations









Reducing User Conflicts

Principles

- Right route for the ride –
 Understanding audience and ride purpose
- Good design invites right use
- Use defines behavior











Reducing User Conflicts

Right Route for the Ride – Understanding Audience and Ride Purpose

- Signed by-pass route
- Lake Washington Boulevard
- Arboretum Drive East











Reducing User Conflicts

Good Design Invites Right Use

- Wayfinding, warning and Regulatory signing
- Curving alignment
- Sense of enclosure with vegetation
- Bridges and narrowed trail sections
- Rolling terrain





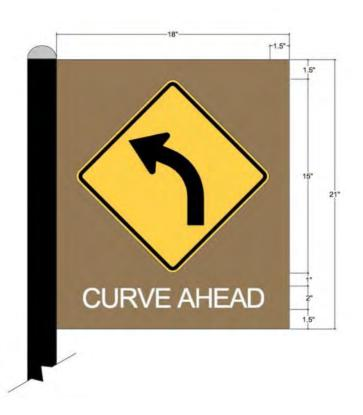






Trail Regulatory Signage



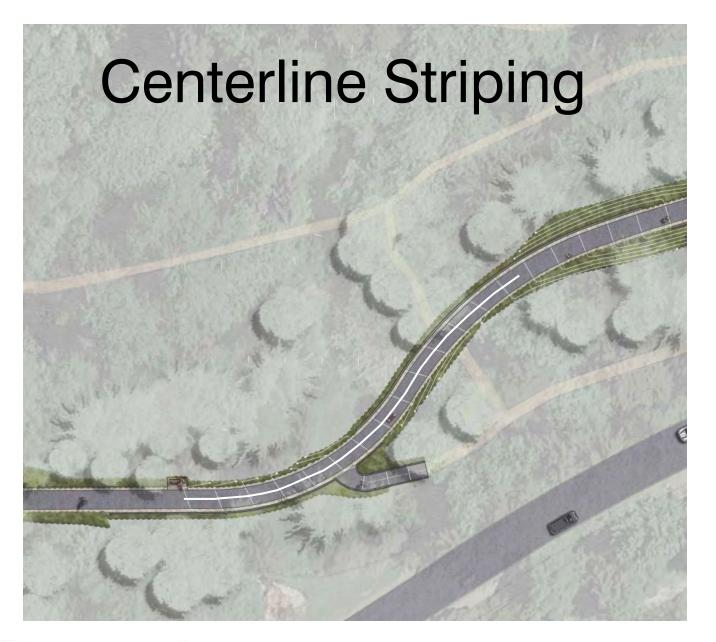




















E. Madison Street **Arboretum Loop Trail** Stone Cottage Graham **Visitors** Center **Pacific Connections** Azalea Way Japanese Garden SR 520 Wilcox Bridge **Arboretum Creek**










Trail Alignment and Tree Preservation
















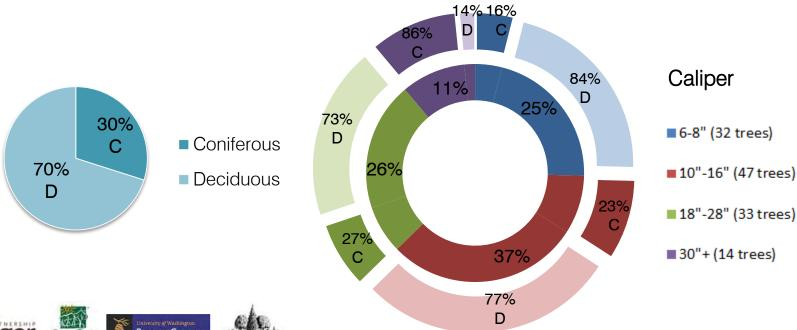






Tree Replacement

- Trail alignment adjusted to avoid many major trees
- 127 trees to be removed (all will be recycled on-site)
- 254 replacement trees to be planted in Arboretum
- Additional tree planting/restoration in southwest greenbelt





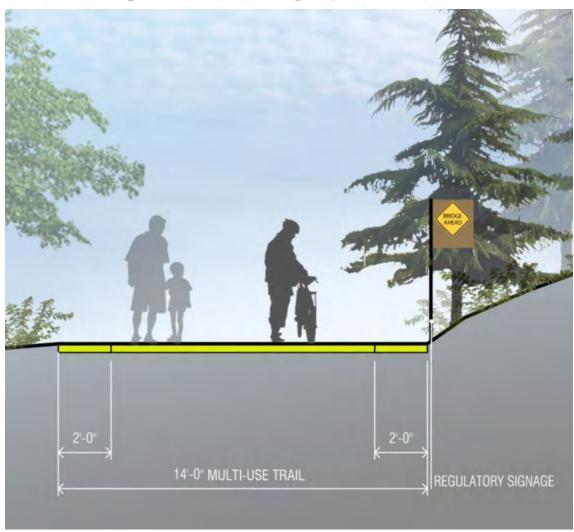






Typical Trail Cross Section

- Trail pavement –
 Asphalt.
- Shoulder –
 Crushed rock.
- Trail Restoration –
 Native plantings.













Site Furniture







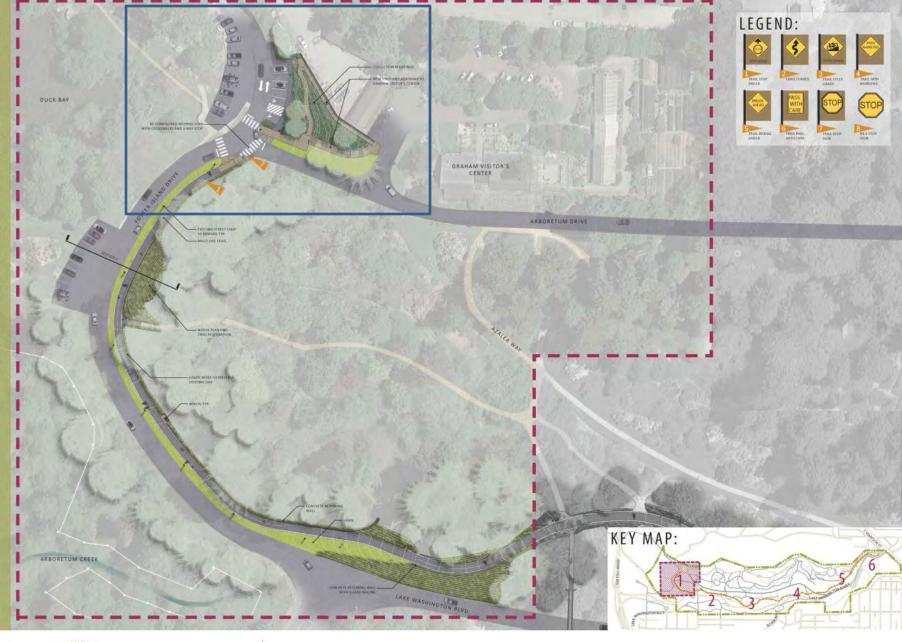


























































































































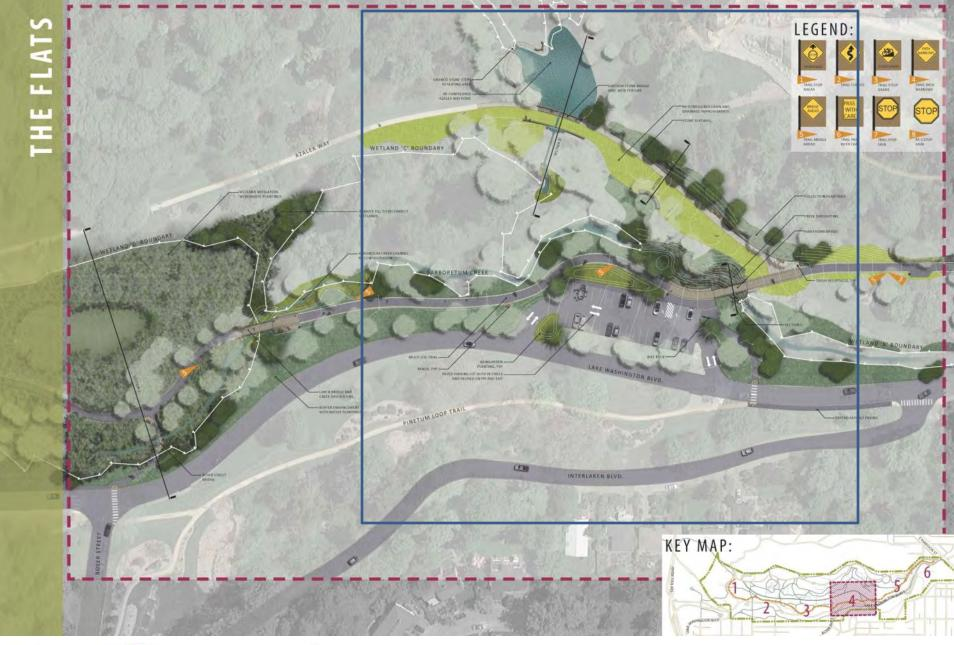














































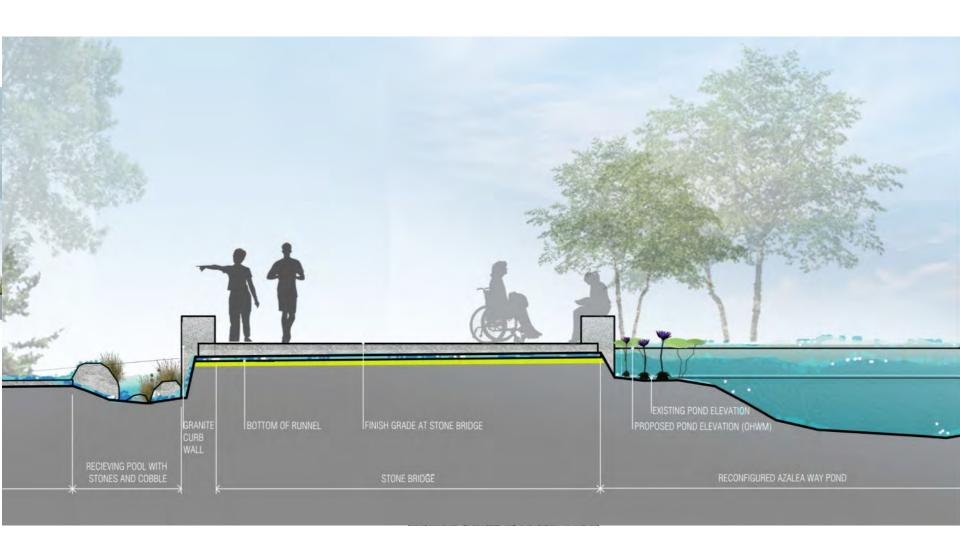
























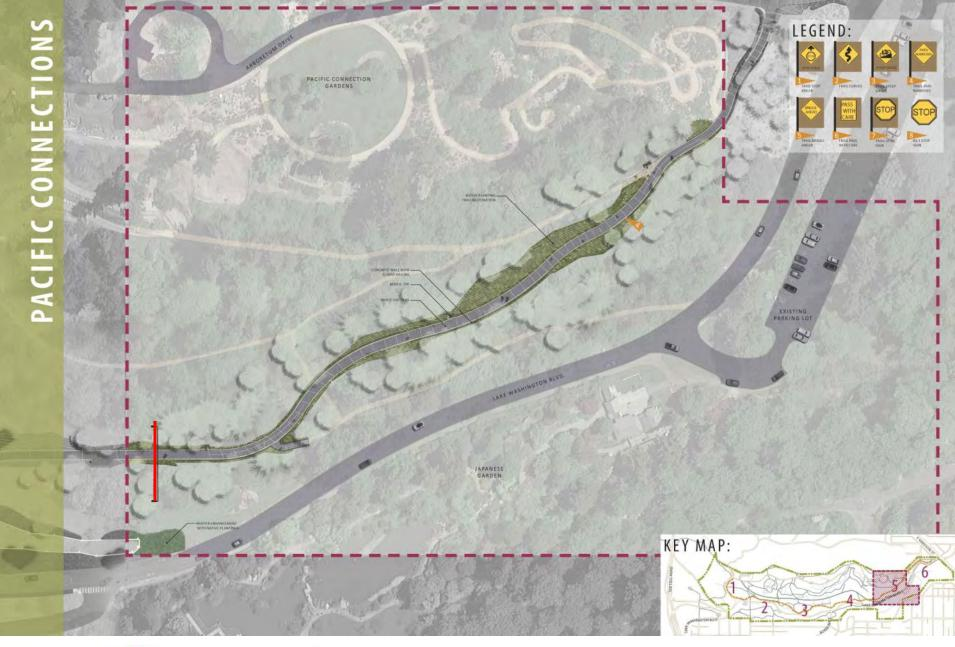








































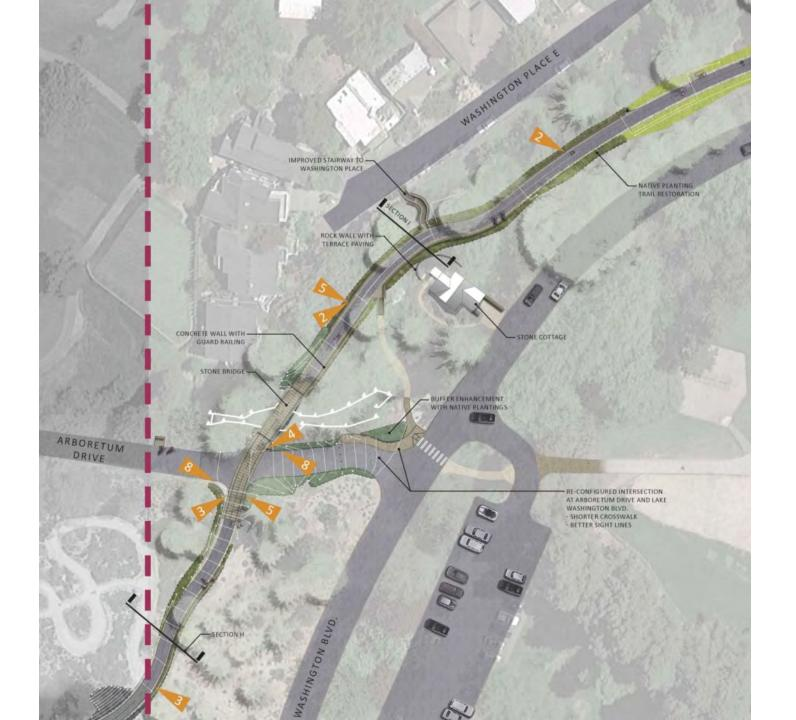






























































31st Ave E. & E. Madison St.











31st Ave E. & E. Madison St.











31st Ave E. & E. Madison St.











E. Madison Street **Arboretum Loop Trail Stone Cottage** Graham Visitors Center **Pacific Connections** Azalea Way Japanese Garden SR 520 Wilcox Bridge **Arboretum Creek**









Thank you!









