

RAINIER IMPROVEMENTS

Replacing parking with a bus lane between S Fontanelle St and just north of S Holden St

FACT SHEET

July 2019

PROJECT OVERVIEW

Rainier Ave S is the top corridor for crashes in Seattle. We're working to make it safer for everyone. In 2014, we launched a collaborative process to improve Rainier as part of Seattle's Vision Zero program to reach zero traffic fatalities and serious injuries by 2030. During Phase 1, we redesigned the street between S Alaska St and S Kenny St and successfully improved safety. This year and next year we'll complete Phase 2 between S Kenny St and S Henderson St.

WHAT'S NEXT?

In 2017, we asked for your feedback on potential changes. The top themes we heard were support for improving safety and keeping buses moving. After reviewing community feedback, working with our partners at King County Metro, and conducting traffic modeling, we're building improvements at every major intersection this year. We're also phasing in a new street layout this year in sections and throughout the whole project area next year (see below).

REPLACING PARKING WITH A BUS LANE

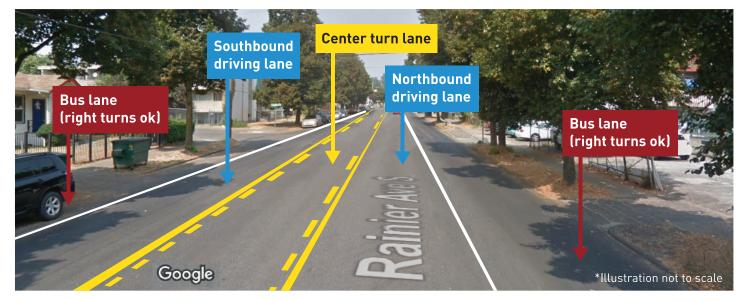
Between S Fontanelle St and just north of S Holden St, we are adding bus lanes in both directions in 2020 to make the bus more reliable. To allow space for the bus lane, we need to remove parking on the west side of the street.

We conducted a parking study showing that we'll be removing up to 25 parking spaces total in this section in 2020. (We're able to maintain about 4 spaces just north of Holden.)

We understand that parking removal is difficult, but this change will improve safety and allow for 30 seconds in bus travel time savings within these 2 blocks. Across the project area, we're maintaining approximately 70% of the parking. See map on back for location details and feel free to contact us with questions.

VISION

MOVE SEATTLE



2020 lane layout between S Fontanelle St and just north of S Holden St – includes parking removal on west side of Rainier Ave S

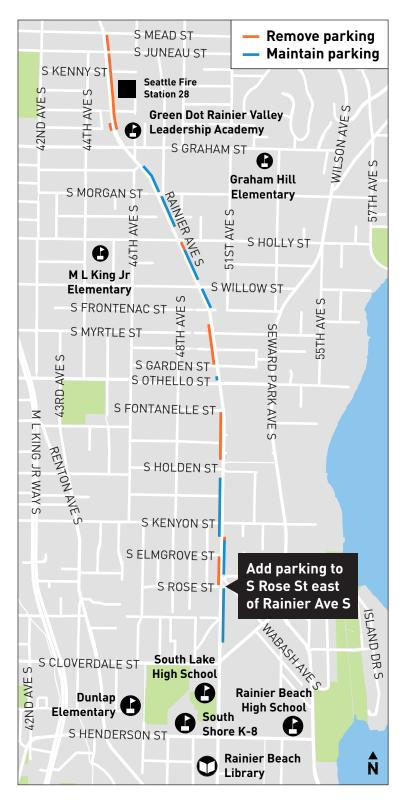
Seattle

Department of

Transportation

PROJECT INFORMATION & CONTACT Sara Colling, Outreach Lead www.seattle.gov/visionzero/projects/rainier-ave-s (206) 900-8724 | RainierAveS@seattle.gov





New safety enhancements are coming to Rainier Ave S! Please call for translation: (206) 727-8697

አዳድስ ደህንነት ማበረታቻዎች ወዴ ሬይነሪ መንገድ እየመጡ ናቸው።ለትርጉም በሚከተለው ይደውሉ፥ (206) 727-8697

我們將在RAINIER AVE 行新的安全改進。請致電要求翻譯: (206) 727-8697

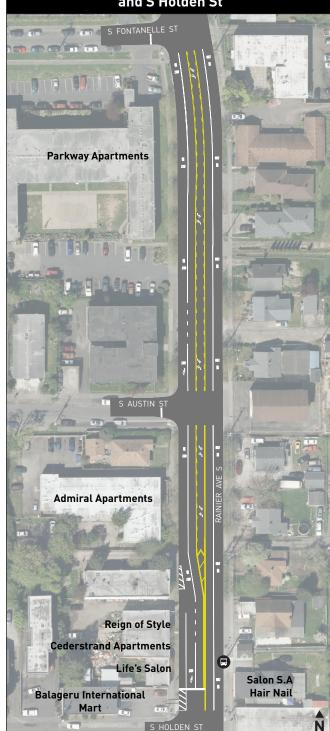
Nageenya foyyeessuun haarawaa gara Daandii Rayineer S dhufaa jira. Maaloo hiikaadhaaf bilbila: (206) 727-8697

Hagaajino ammaan cusub ayaa lagu samayn doonaa Waddada Rainier Ave S. Fadlan ka wac turjumaanida: (206) 727-8697 Próximamente: nuevas mejoras para la seguridad de la Avenida Rainier sur. Por favor, llame para servicios de traducción al: (206) 727-8697

Mga panibagong pagpabuti ukol sa inyong kaligtasan ang darating sa Rainier Ave S. Mangyaring tumawag para sa pagsasalin: (206) 727-8697

ሓደሽቲ ናይ ድሕነት መጠናኸርቲታት ናብ RAINIER AVE S ይመጽኡ ኣለው። ብኽብረትካ ኣገልግሎት ትርጉም ንምርካብ ተሌፎን ደውል։ (206) 727-8697

Các cải tiến về an toàn mới đang đến với Đại lộ Rainier Ave S. Xin gọi phiên dịch số: (206) 727-8697



2020 Street layout between S Fontenalle St and S Holden St