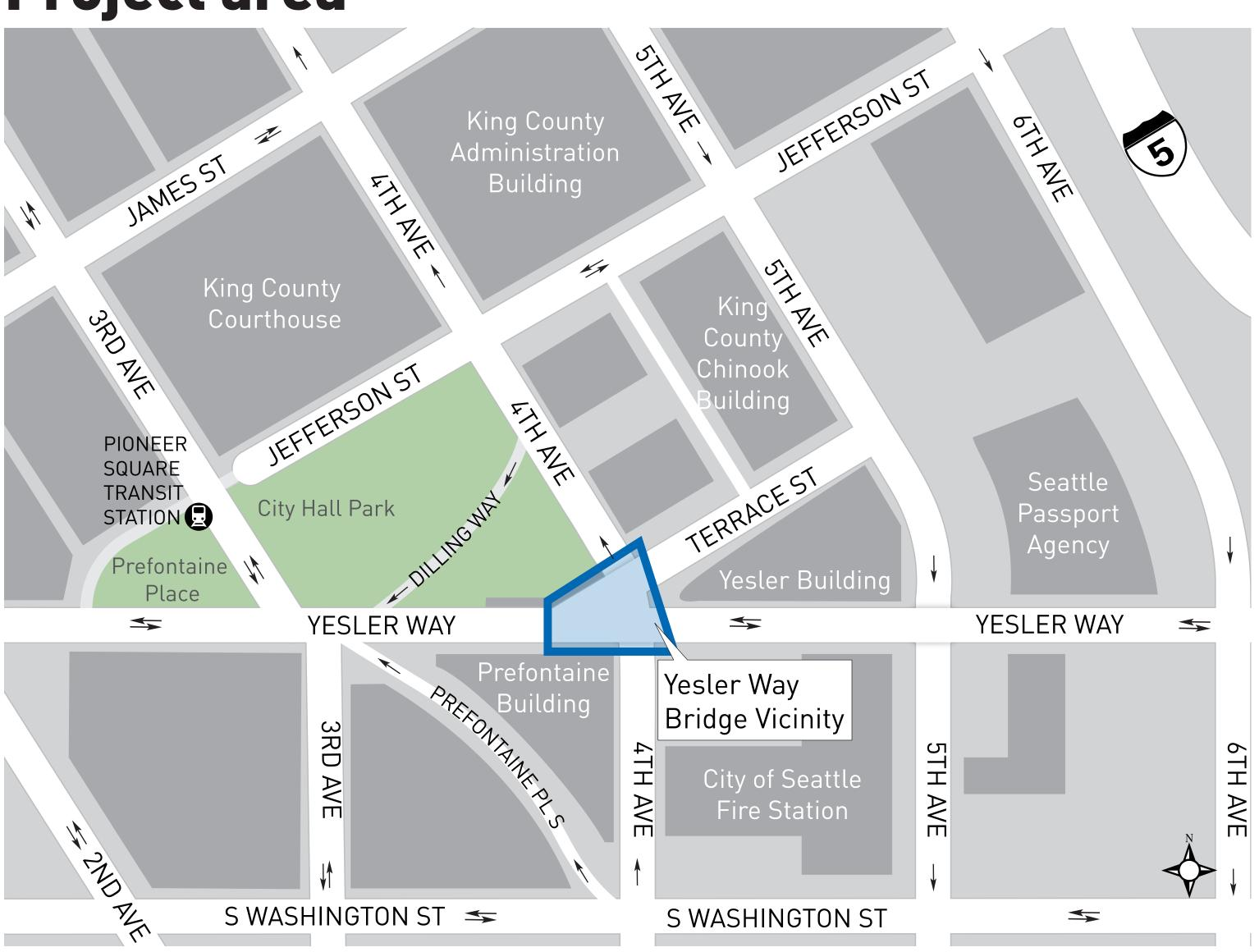
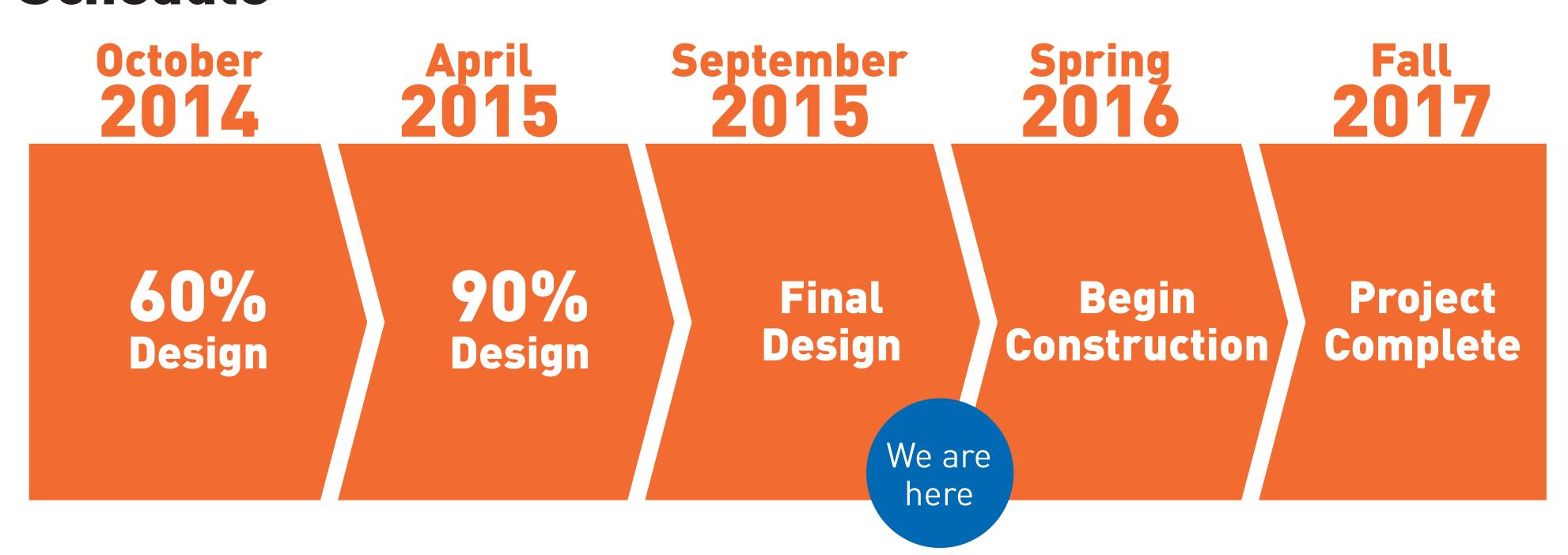
Project overview

- Built in 1910 as one of the first steel roadway bridges in the City
- Being rehabilitated to improve safety and reliability while preserving its principal historical elements
- Vital in connecting residents, commuters, workers, and businesses in the surrounding area and neighborhoods

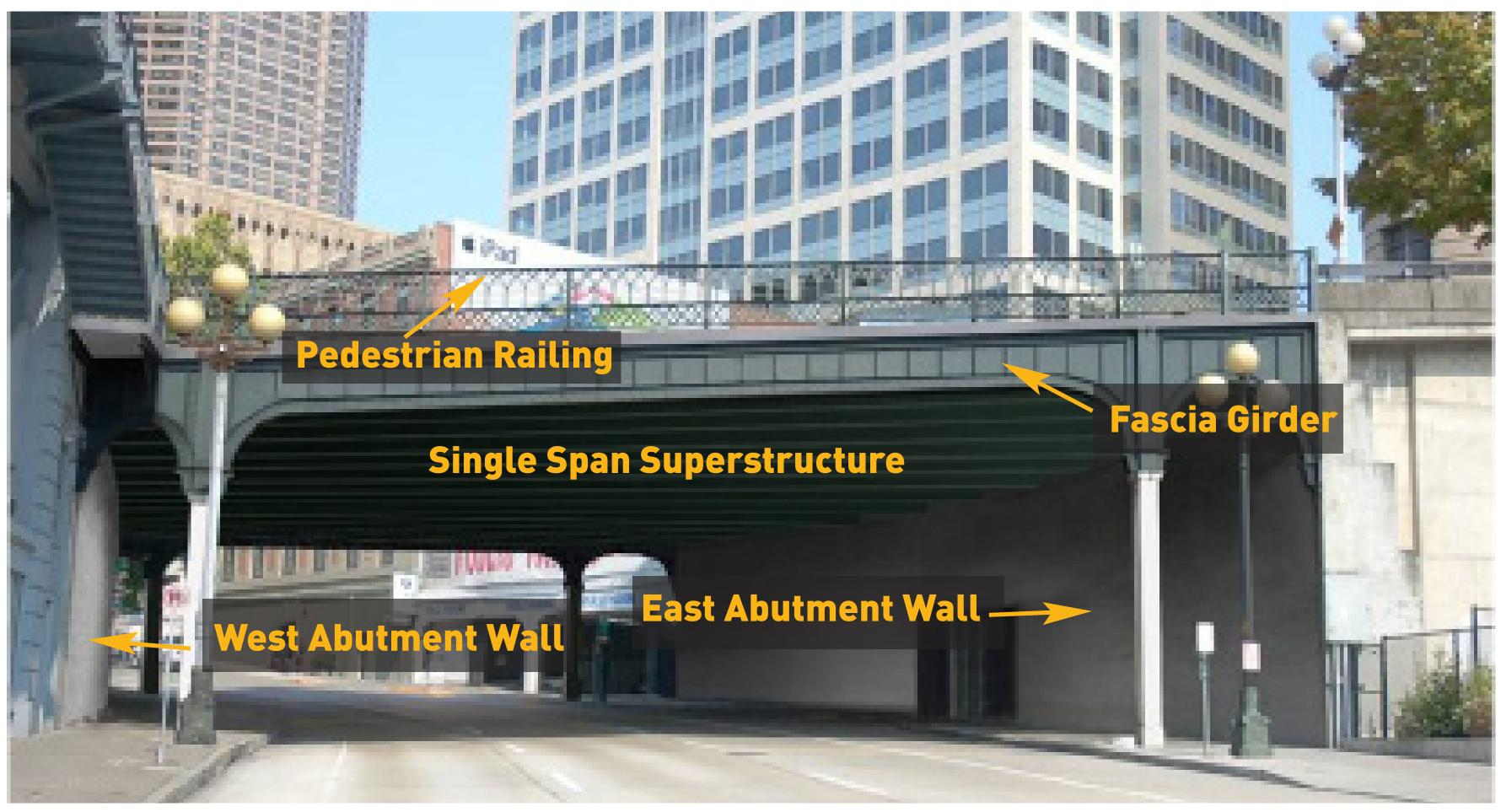
Project area



Schedule



Final bridge design



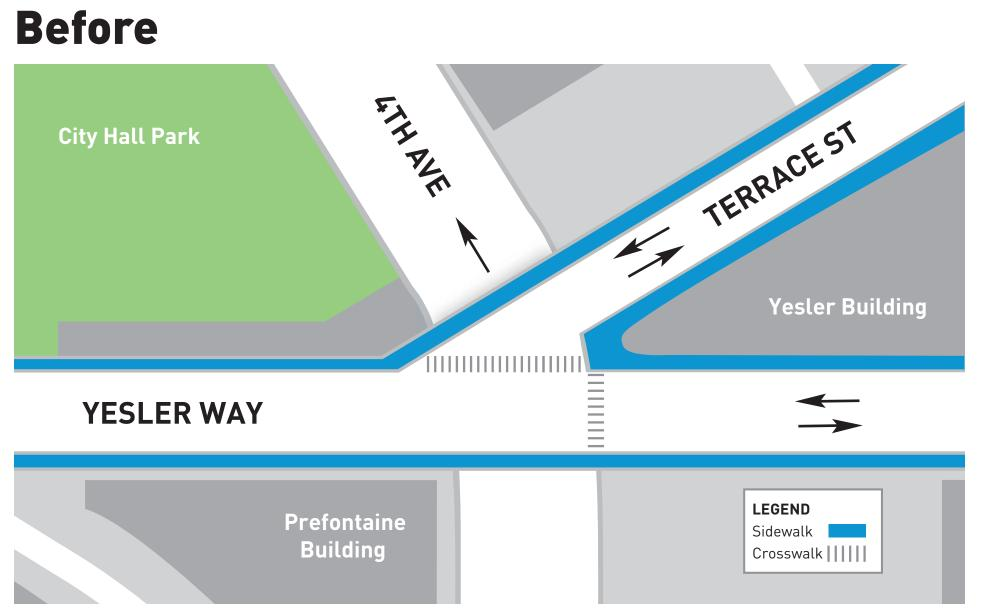
Design rendering

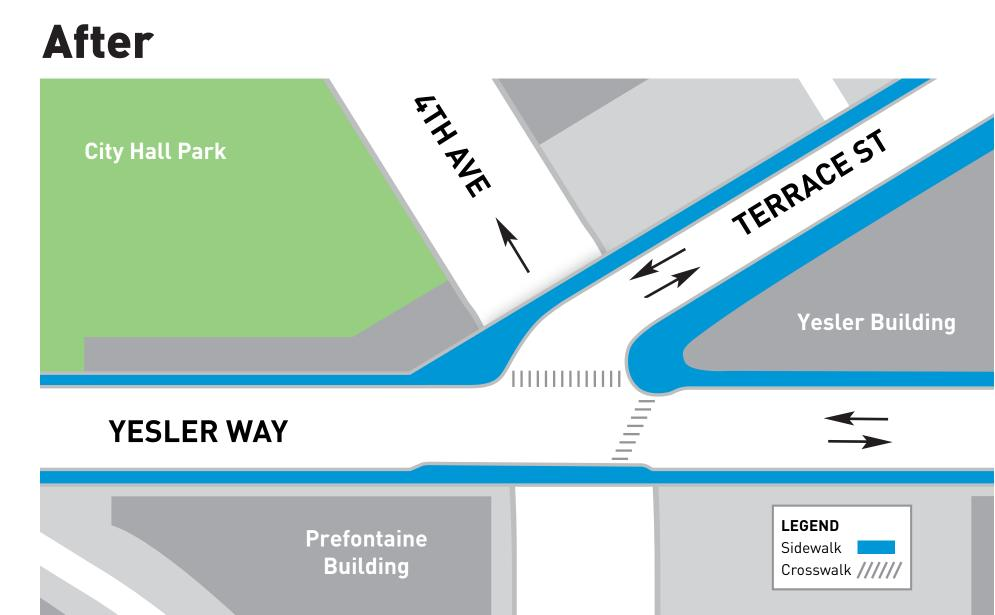
Design

- Remove interior steel columns to form a single span superstructure
- Rehabilitate east abutment wall and replace west abutment wall
- Refurbish north and south fascia girders and pedestrian railings

Pedestrian improvements

 Improve intersection design to reduce crosswalk distance, accommodate ADA, and improve pedestrian visibility





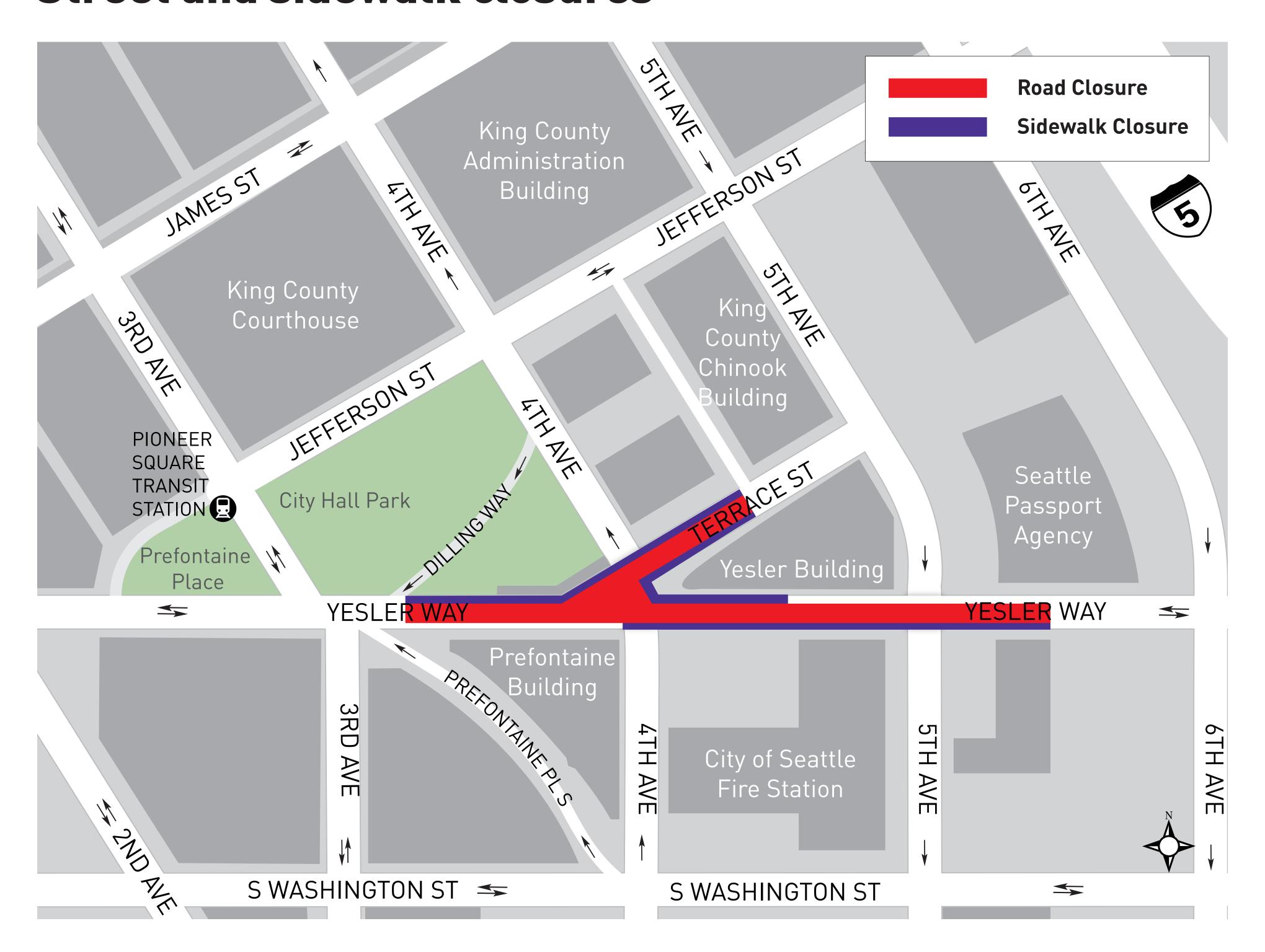


Construction impacts

Street closures

- Yesler Way will be closed in both directions between
 3rd Ave and midway between 5th Ave and 6th Ave
- Terrace St will be closed to through traffic, open to local access
- 4th Ave will have ongoing lane closures and occasional full nighttime and weekend closures
- Sidewalks on either side of 4th Ave will have alternating closures

Street and sidewalk closures

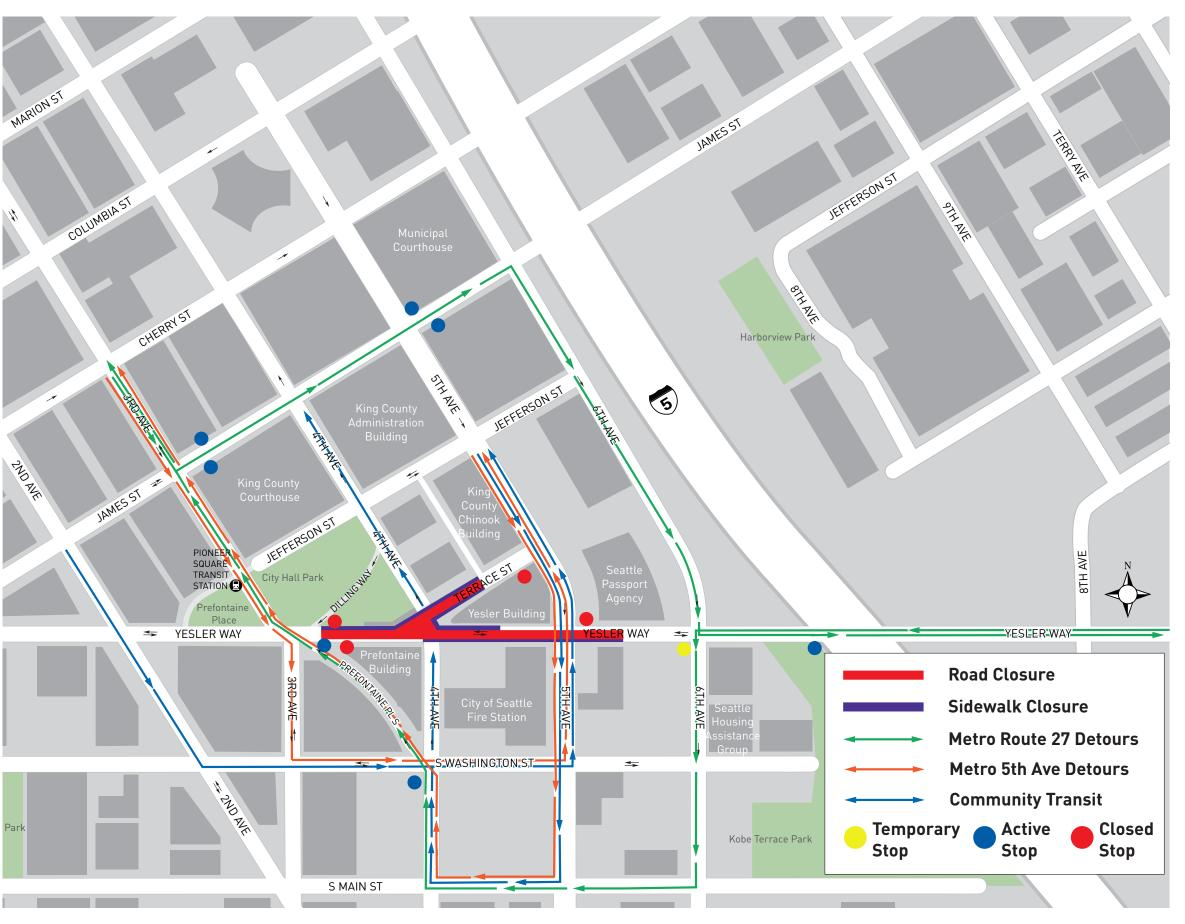


Construction impacts

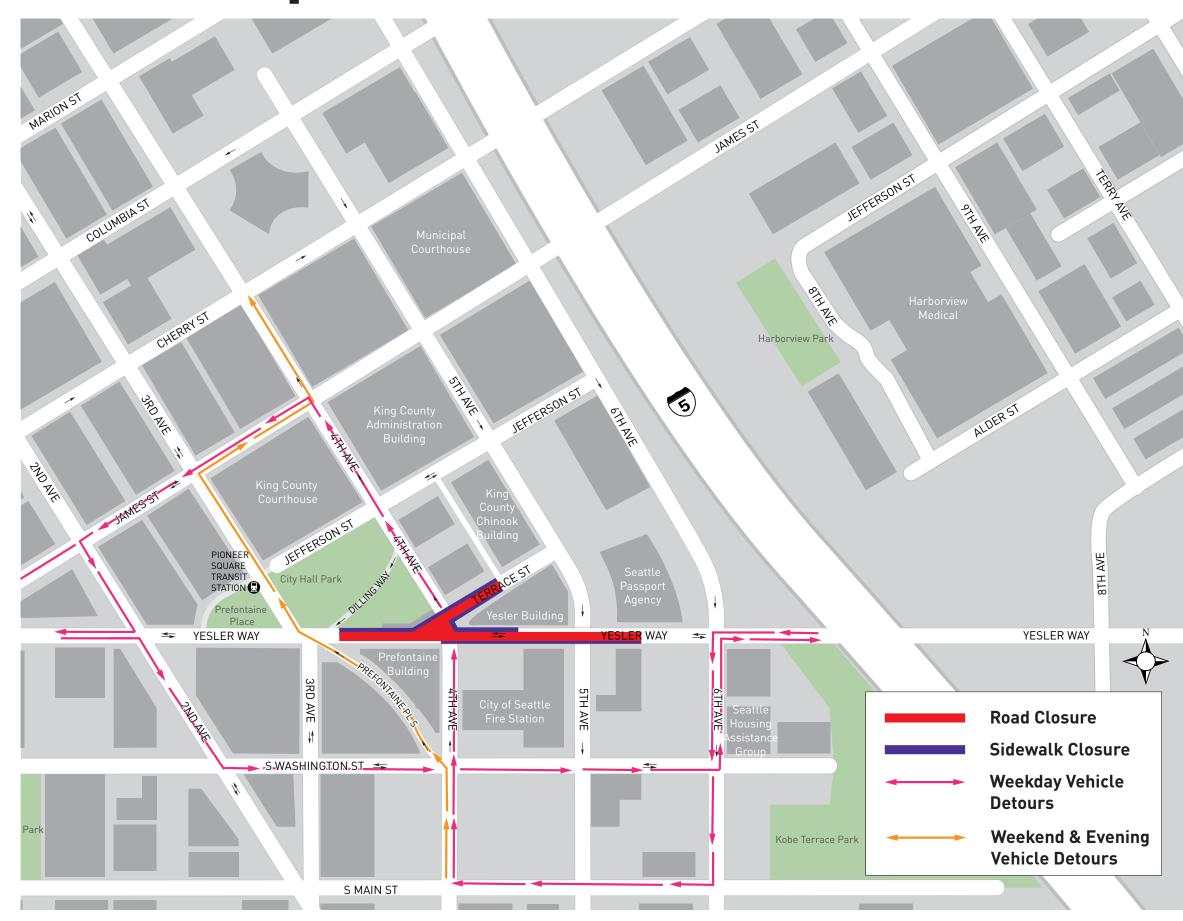
Transit impacts

- Some transit routes
 will be affected during
 construction, including:
 - King County Metro routes:
 27, 111, 114, 212, 214,
 216, 217, 218, 219, 252,
 257, 268, 304, 308, 311,
 312, 355
 - Sound Transit routes:
 510, 511, 512, 513, 554,
 590, 594, 595
 - Community Transit
 routes:
 402, 405, 410, 412, 413,
 415, 416, 417, 421, 422,
 424, 425, 435
- Some bus stops will be temporarily relocated
- Transit agencies will notify their riders as appropriate

Transit impacts and detours



Vehicle impacts and detours



Parking impacts

Parking restrictions during construction



There will be no parking:

- In the construction area along Yesler Way between 3rd Ave and midway between 5th Ave and 6th Ave
- Along Terrace St from the alley to Yesler Way
- Beneath the bridge on4th Ave
- On the east curb lane of 5th Ave between Washington and Terrace St
- On the west side of 6th Ave immediately south of Yesler Way
- ° On the north side of Main St immediately west of 6th Ave

Parking restrictions after construction (permanent)



After construction:

- Parking will no longer be allowed on the bridge
- A few parking spaces will be removed on both Yesler Way and Terrace St immediately adjacent to the bridge
- Parking will no longer be allowed on the east side of 4th Ave between S Washington and Jefferson Streets
- Parking will no longer be allowed in the east curb lane of 5th Ave between S Washington and Terrace St



Stay informed

Visit our website at:

www.seattle.gov/transportation/YeslerBridge.htm

Call us at:

206-684-8684

Email us at:

YeslerBridge@seattle.gov

Email us to receive project updates

To request translation services or accommodation for persons with disabilities, please call 206-684-8684/TTY Relay: 711.

Si necesita traducir esta información al español, llame al 206-684-8684.

如果您需要此信息翻譯成中文 請致電 206-684-8684.

Nếu quý vị cần thông tin này chuyển ngữ sang tiếng Việt xin gọi 206-684-8684.

