# N 34TH ST MOBILITY IMPROVEMENTS PROJECT

#### **PROJECT GOALS**

- Enhance safety for all modes of travel
- Maintain freight access to support Seattle's demand for goods and services
- Provide a comfortable and predictable bike connection between the Fremont Bridge and the Burke-Gilman Trail

#### **SCHEDULE**

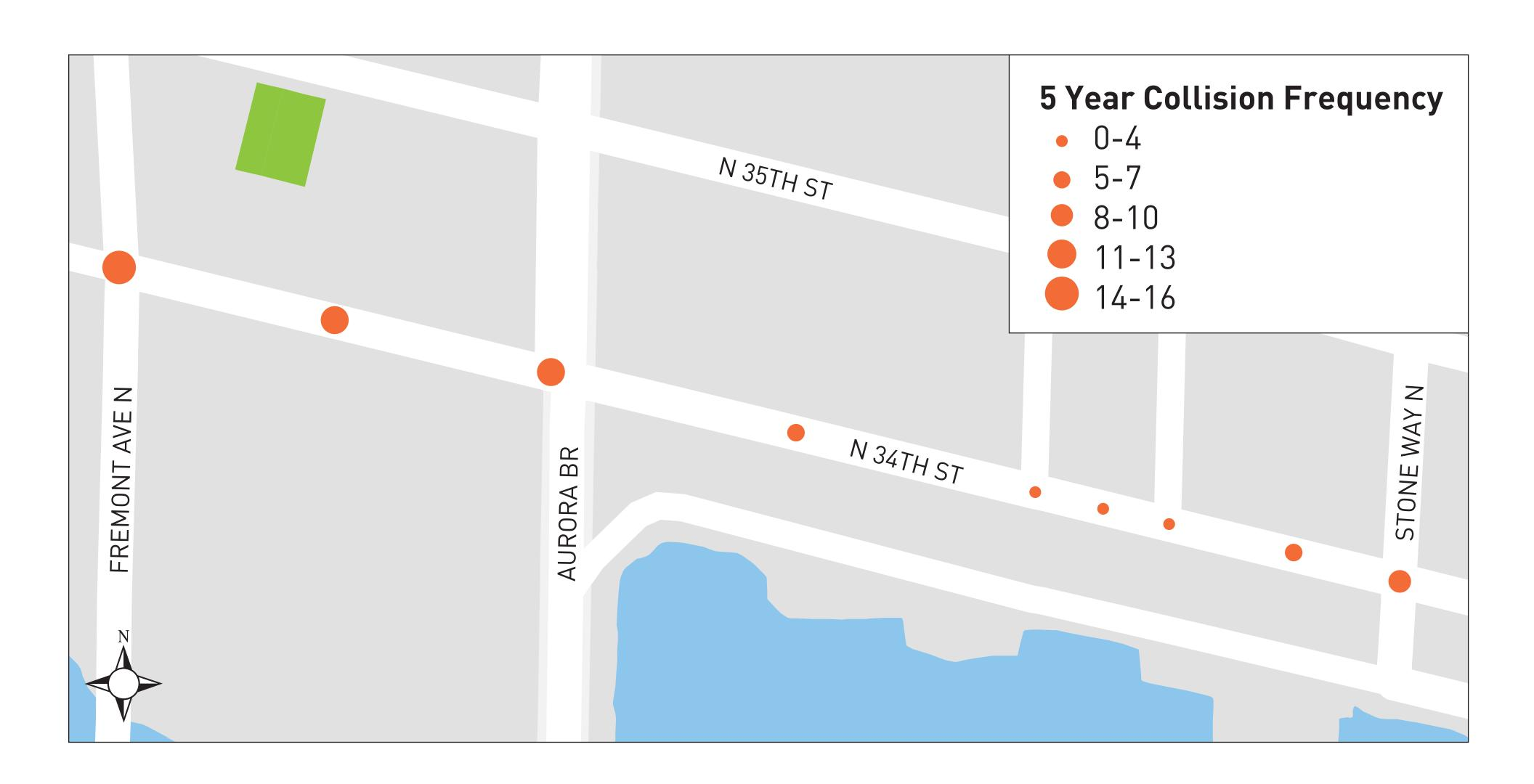
Develop a project recommendation by the summer of 2018.

Design in 2019 and construct in 2020.

## **COLLISIONS IN THE LAST 5 YEARS** (2012-2016)

For the last five years (2012-2016), there have been a total of 74 collisions along N 34th St between Fremont Ave N and Stone Way N. Within that period, there have been 2 serious injury collision.

Seattle has a goal of zero traffic deaths or serious injuries by 2030.



The Bicycle and Pedestrian Safety Analysis identifies safety hot spots at three intersections:

- 1.N 34th St and Fremont Ave N
- 2.N 34th St and Troll Ave N
- 3.N 34th St and Stone Way N







### TELL US WHAT YOU THINK

#### **ONLINE SURVEY**

Please visit our online survey to weigh in on potential street design concepts.

Survey Website: www.surveymonkey.com/r/N34Mobility

Available: Until January 31

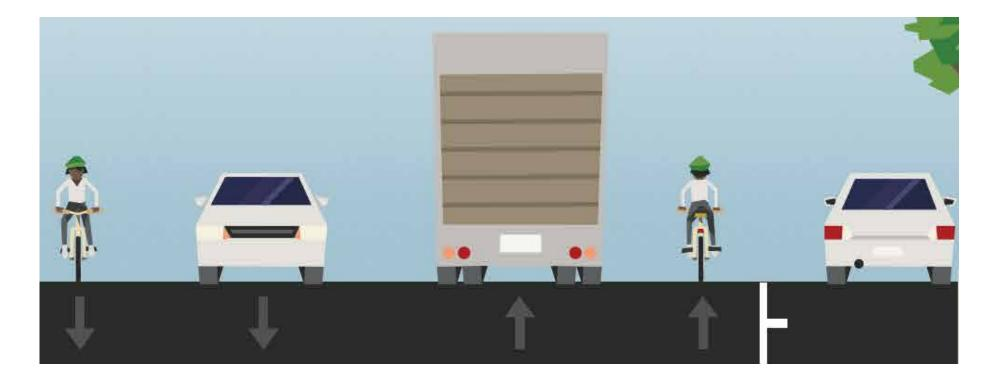
#### **STAY INFORMED**

You can sign up for the project mailing list on our project webpage:

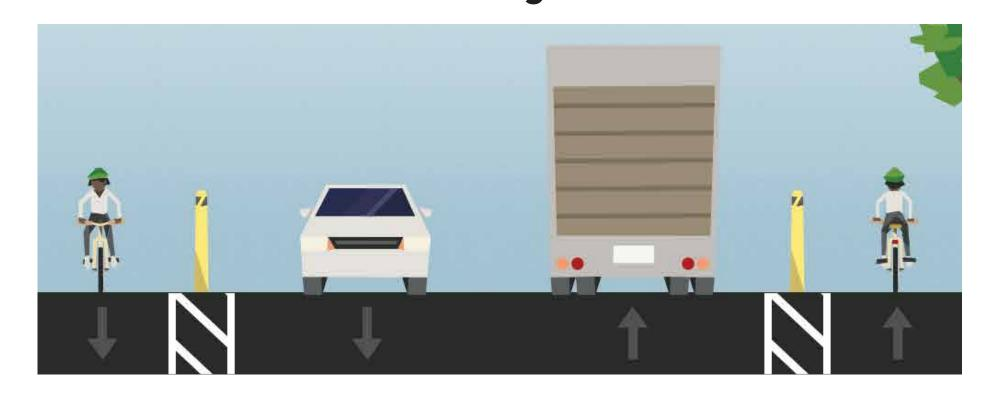
www.seattle.gov/transportation/N34Mobility.htm

#### N 34TH ST (FREMONT TO STONE) ALTERNATIVES (LOOKING WESTBOUND)

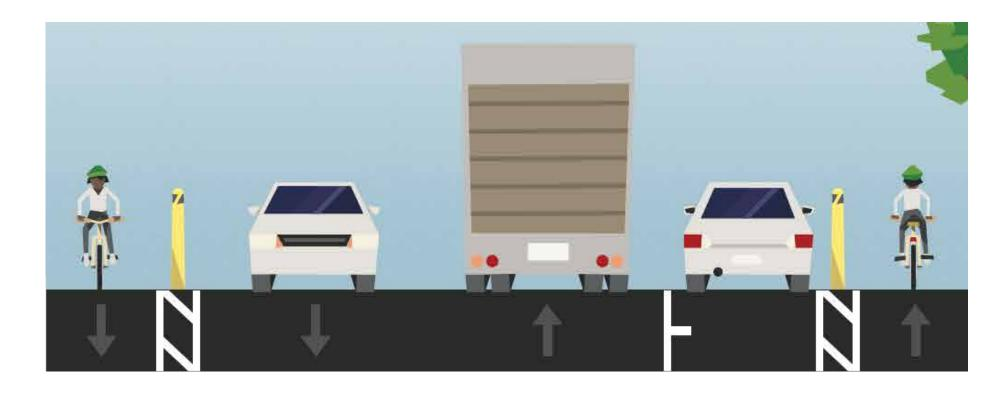
#### **Existing**



#### Alternative 1 - No Parking / Wide Lanes



Alternative 2 – Protected Bike Lanes / Preserve Parking



Alternative 3 – Protected Bike Lanes / Preserve Parking

