

Previous Site Plan



Current Site Plan



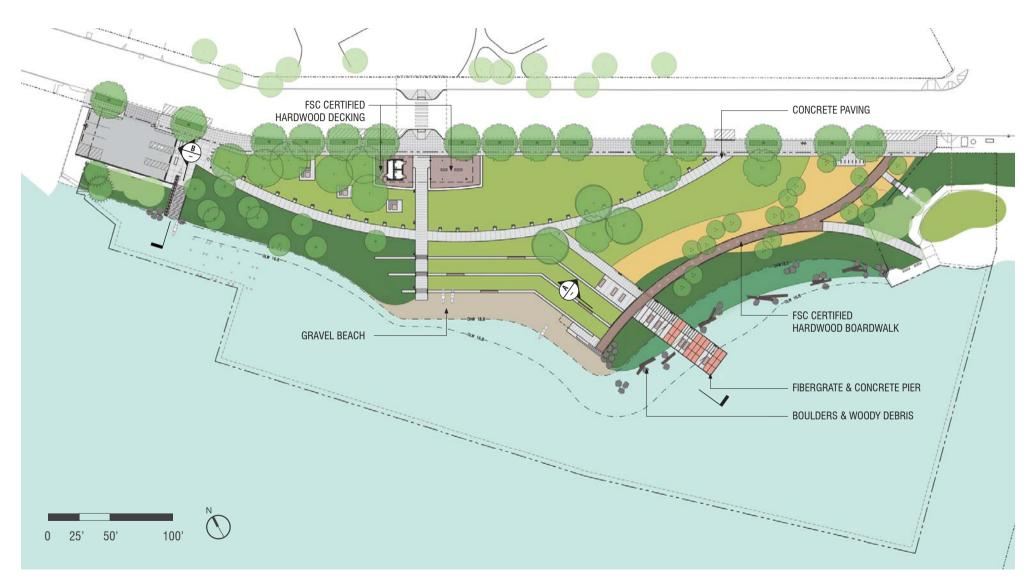
View Studies



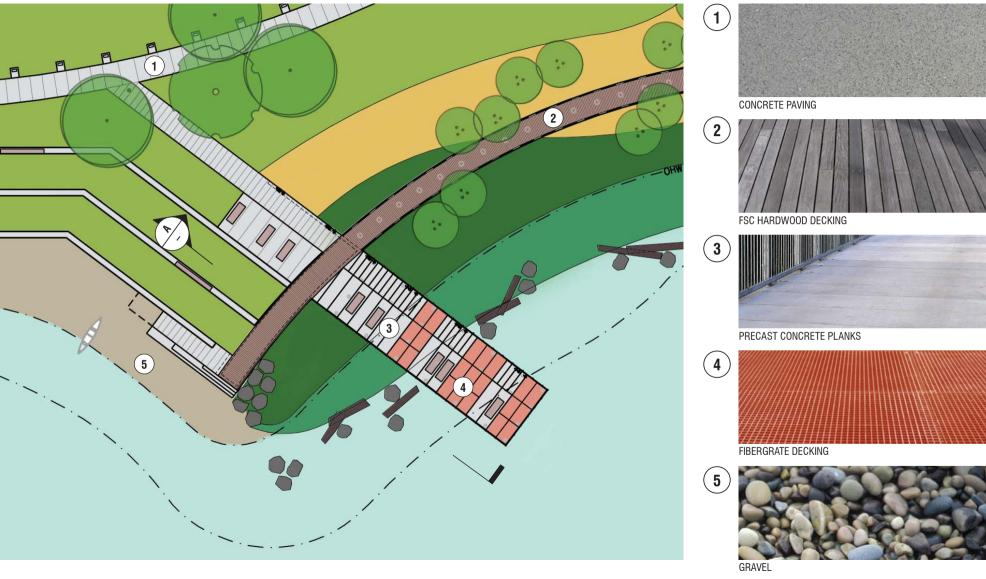
ADA Access



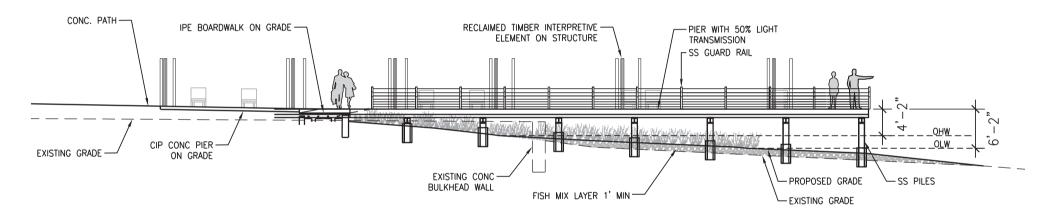
Materials



Viewing Pier

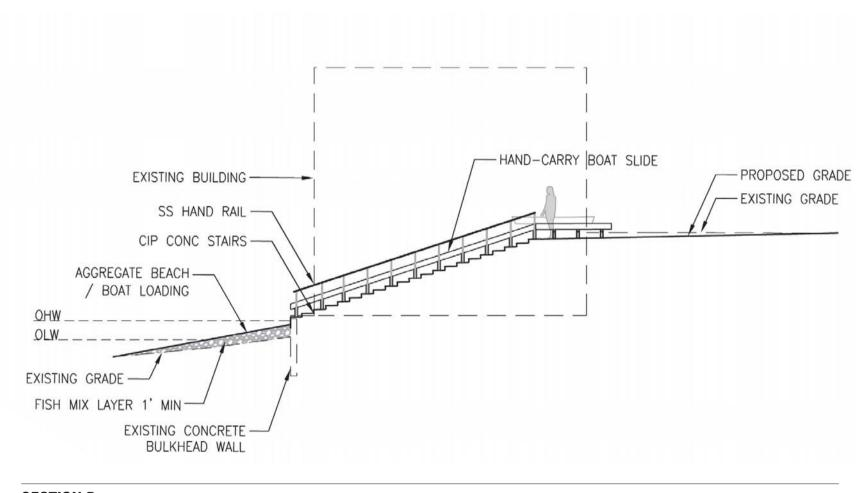


Pier Section



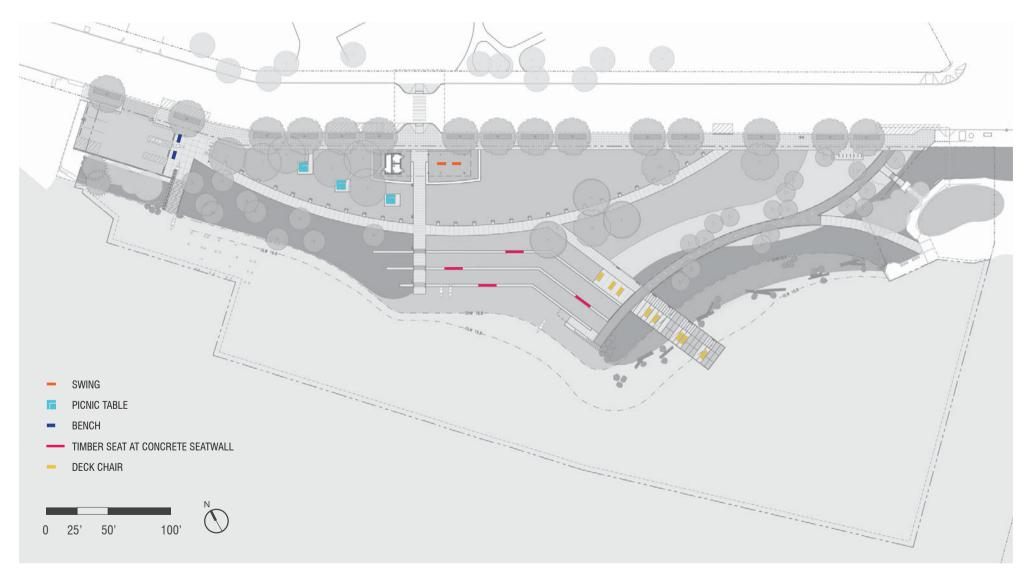
SECTION A

Kayak Ramp



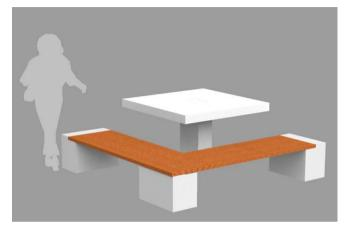
SECTION B

Furnishings



Furnishings

Picnic Tables



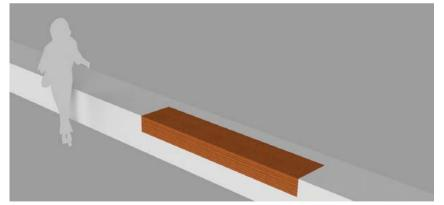
Deck Chairs



Swings

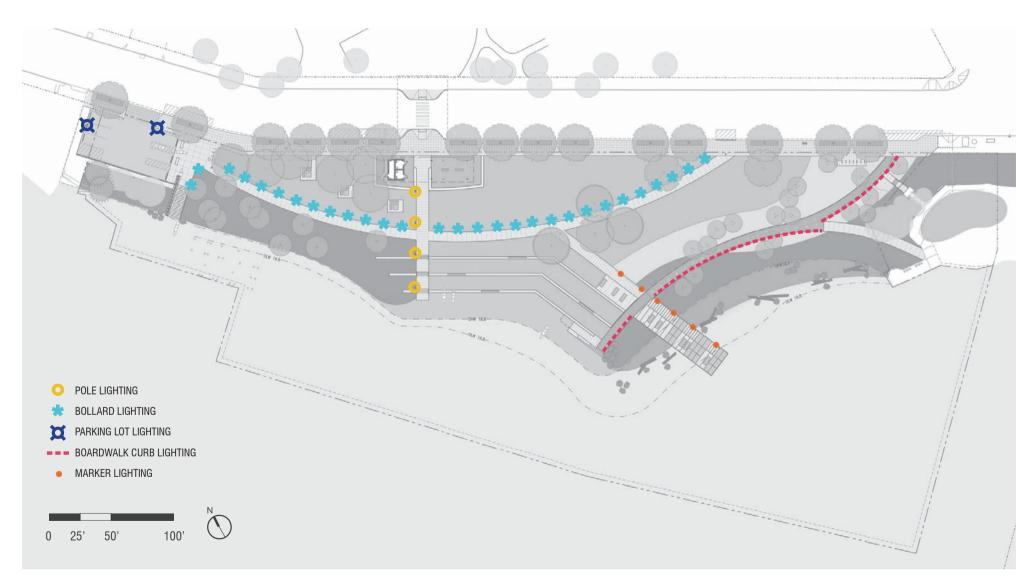


Benches



Reclaimed Timber Seats

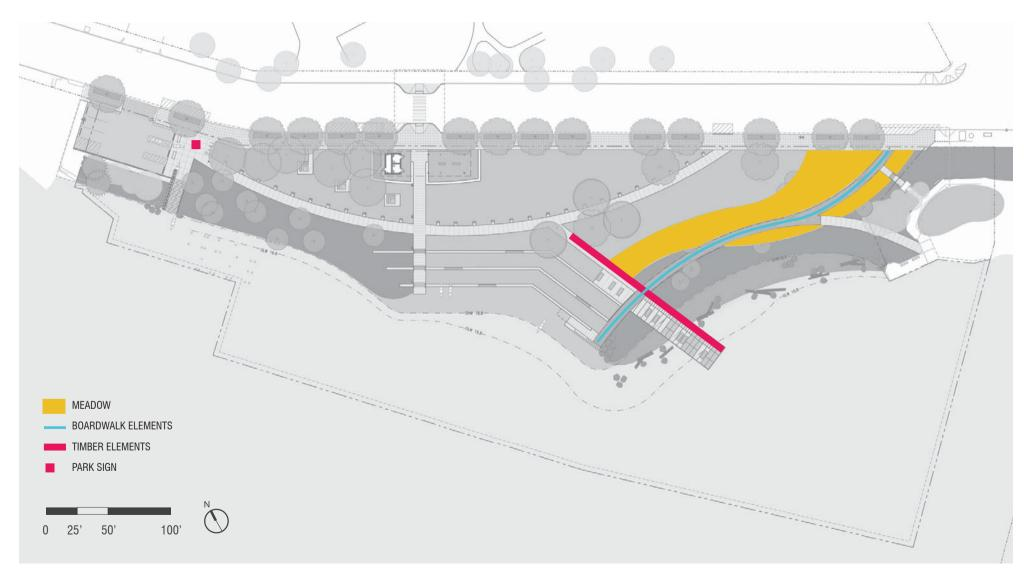
Lighting



Lighting




Interpretive



Portage (Hand-carried Boats)




Map from Aqua Terra Cultural Resources Report



Mohai Map of Native American Village Sites and Major Trails



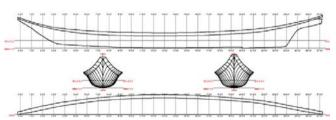
Burke Museum Waterlines Map -18. sx∗aćadwit – Carry a Canoe



Chudups John & Others



Cheshiahud carving a canoe



Salish Canoe Profiles









Maritime









Latona Bridge 1917

Lake Union Mills near Fremont, 1914

1919

1912-20 Box and Lumber Company








1932 Seattle Motor Boat Company







Ecological



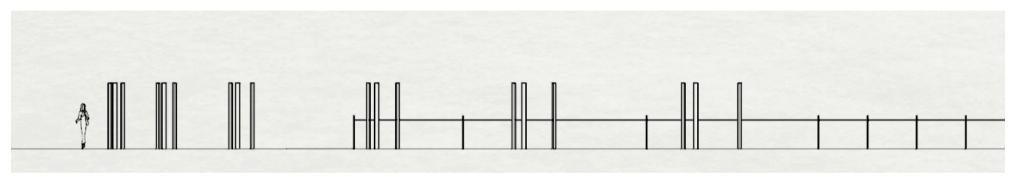






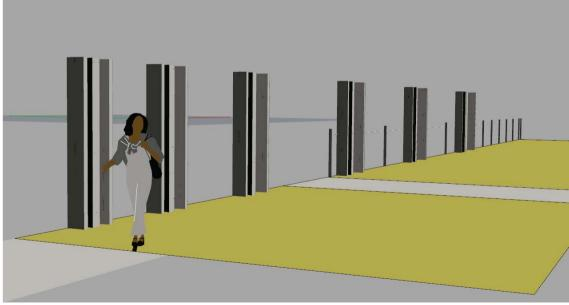
Montlake from Roanoke bike trail, c.1899

Interpretive Timber Elements



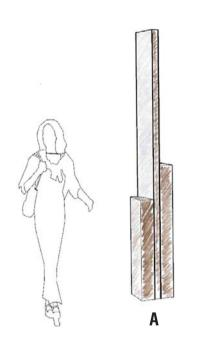
ELEVATION





PERSPECTIVE

Timber & Steel Interpretive Sign Studies



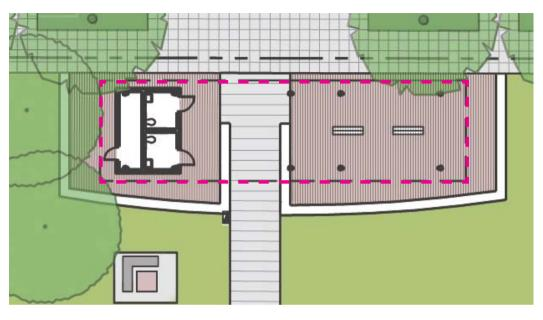


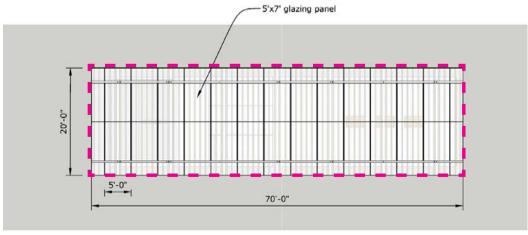


Cultivated Landscape

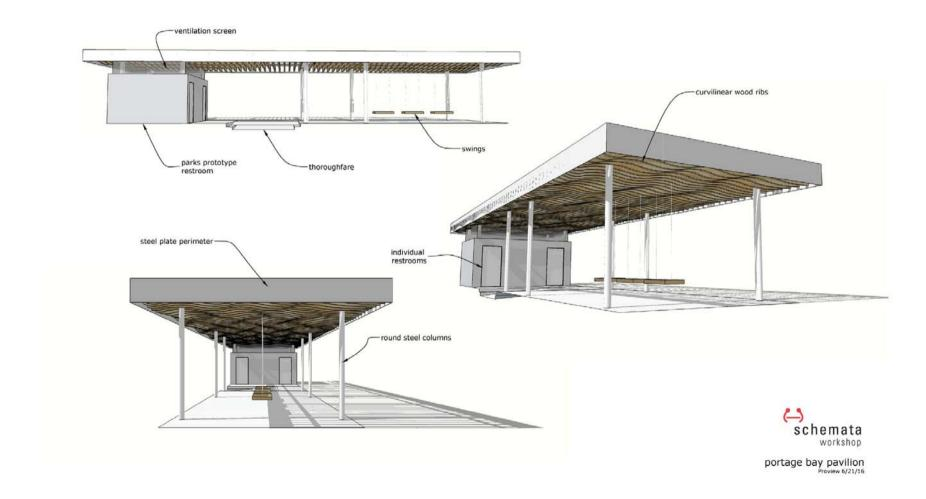


Urban Deck & Architecture / Shade Pavilion

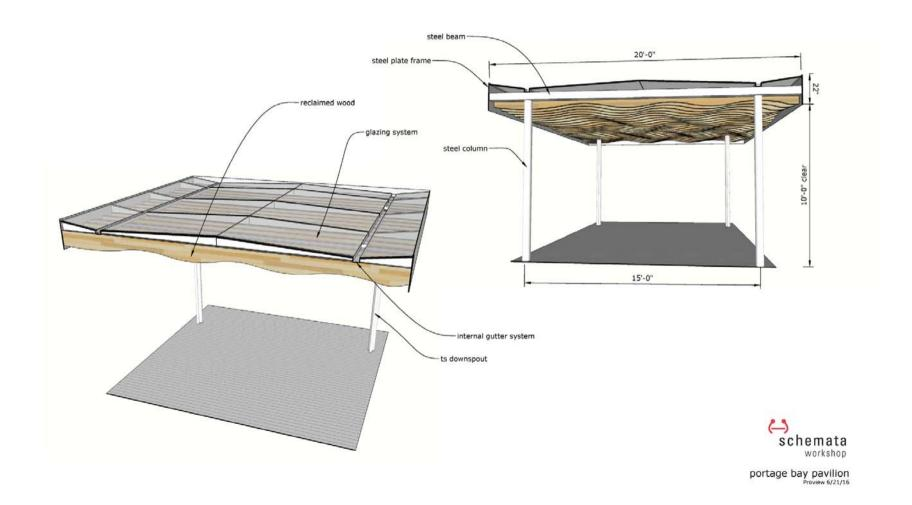




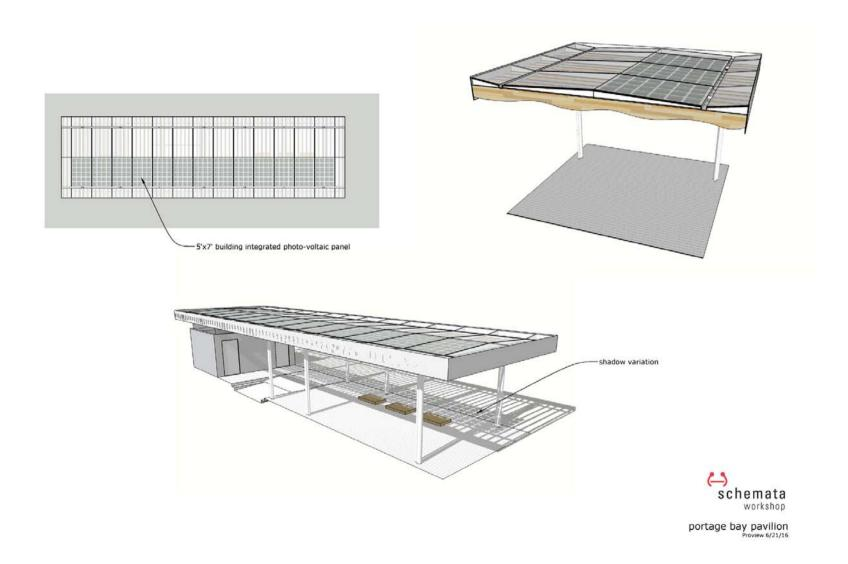
Architecture - Shade Pavilion



Architecture - Shade Pavilion



Architecture - Shade Pavilion



Native Habitat

EXISTING

- ~12% permeable
- ~75% contaminated
- 14 trees (mostly of poor quality)







PROPOSED

- ~75% permeable
- · All contaminants treated in-situ or contained
- 70 trees
- · Replacement of bulkhead with natural shoreline
- Salmon habitat restored: shallow water, overhanging vegetation, fish mix
- 11,000 SF reduction in over-water coverage
- Shoreline native plants
- · Stormwater filtered through planted areas





