## Public Realm Working Group

Chinatown International District



Susan McLaughlin Urban Design Manager January 4, 2018



#### Presentation overview

- Define Public Realm
  - Great Street Examples
  - List of elements to consider in public realm plan
- Public Life Data Protocol
- Streets Illustrated
  - Street Types
  - Street design standards
- Special Review District
- Development Activity
- Discussion about public realm elements baseline condition and opportunities.

### Define Public Realm













## **Examples of Great Streets**

- American Planning Association recognizes "great streets" based on:
- Form and Composition
- Character and Personality
- Environment and Sustainable Practices



Portland, Maine (2014)



Benjamin Franklin Parkway: Philadelphia, Pennsylvania (2013)



South Grand Boulevard: St. Louis, Missouri (2017)



South 24th Street: Omaha, Nebraska (2016)



Back Bay: Boston, Massachusetts (2010)



Duval Street: Key West, Florida (2012)



Gay Street: Knoxville, Tennessee (2012)



State Street: Santa Barbara, California (2014)

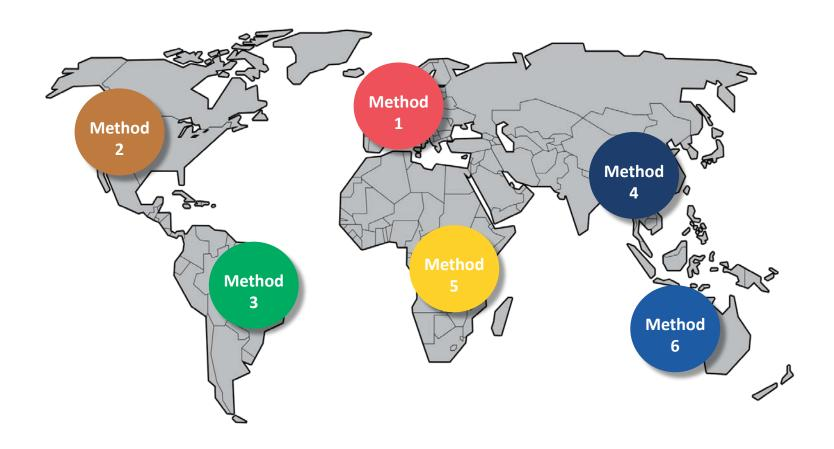


Pennsylvania Avenue: Washington, D.C.

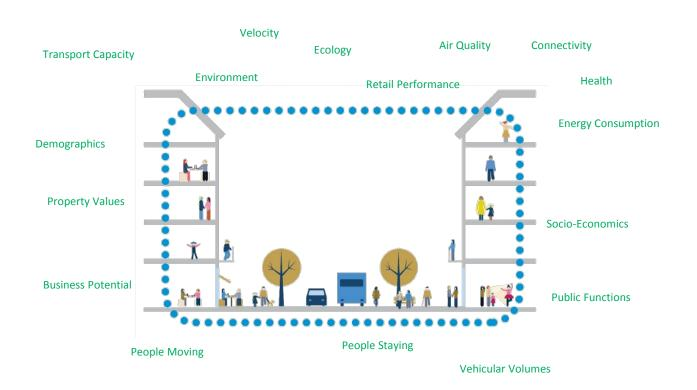
## Elements that should be considered in CID public realm plan

- Condition of sidewalk (repair, material, design, width)
- Land use/building facades (active edges)
- Landscaping/street trees
- Pedestrian lighting
- Parks assessment
- Activation (sidewalk cafes, parklets, streateries, pavement to parks, festival streets, etc)
- Public art
- Seating
- Mobility
- Performance metrics
- Special Review District guidelines

### Public Life Data Protocol



## Understanding "public life" requires the analysis of many different factors







#### The Protocol focuses on two pieces of the puzzle: people moving and people staying




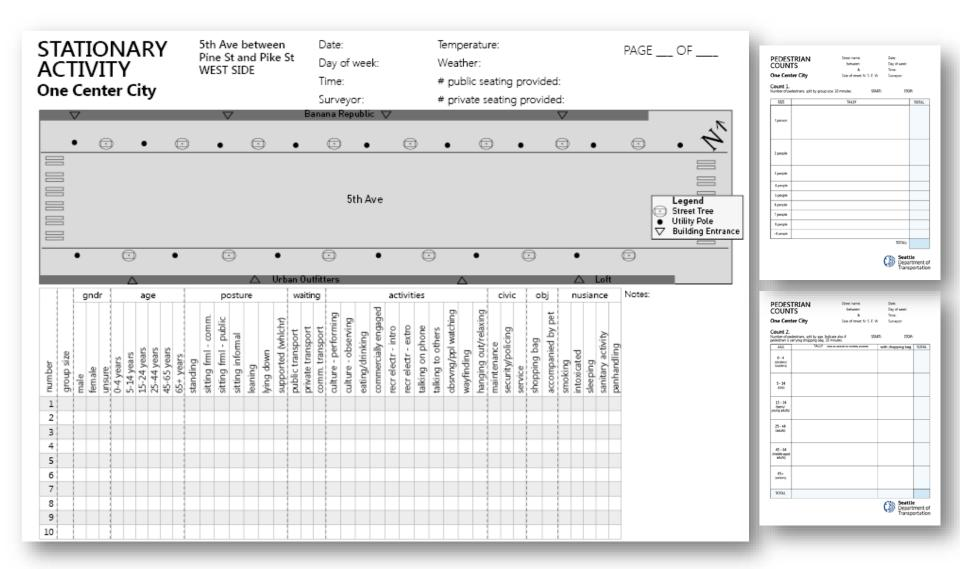










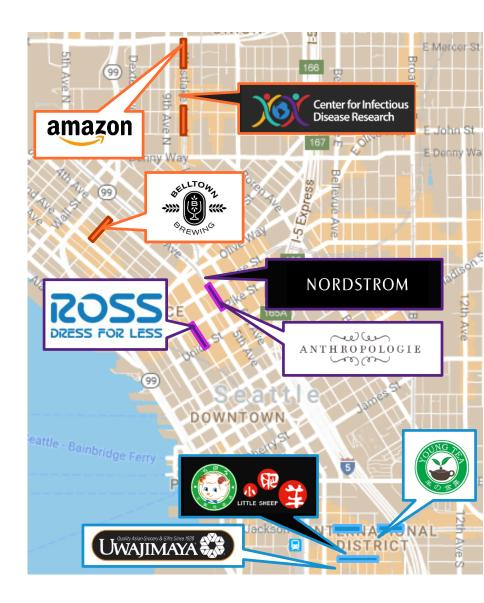


#### **Study Locations**

Westlake (Mercer & Republican)
Westlake (Thomas & John)
Bell (2<sup>nd</sup> & 3<sup>rd</sup>)
Bell (3<sup>rd</sup> & 4<sup>th</sup>)

5<sup>th</sup> Ave (Pike & Pine) 3<sup>rd</sup> Ave (Pike & Union)


S Jackson St (7<sup>th</sup> & 8<sup>th</sup>)
S Jackson st (6<sup>th</sup> & Maynard)
S Weller St (7<sup>th</sup> & 8<sup>th</sup>)
S Weller St (6<sup>th</sup> & Maynard)



#### CID Public Life Study Objectives

#### Study:

- Amount, type of activity
- How activity aligns with pedestrian infrastructure provided
- Relationship to retail activity/active uses





# **FEW PLACES FOR STAYIN**



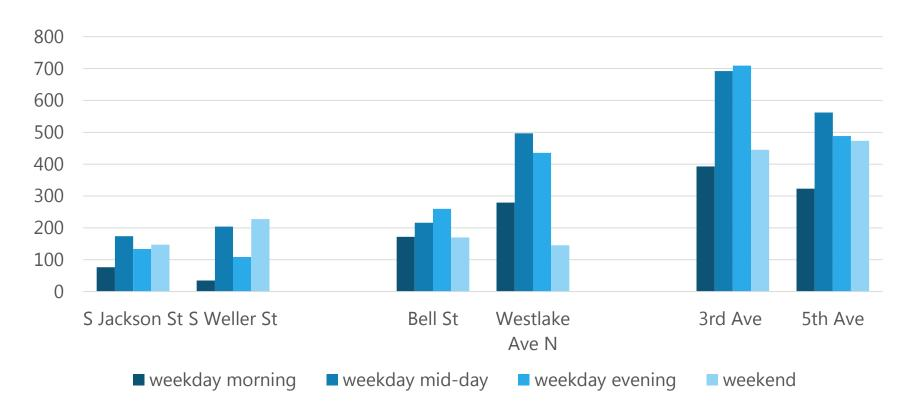
## SOCIAL ENVIRONMENT



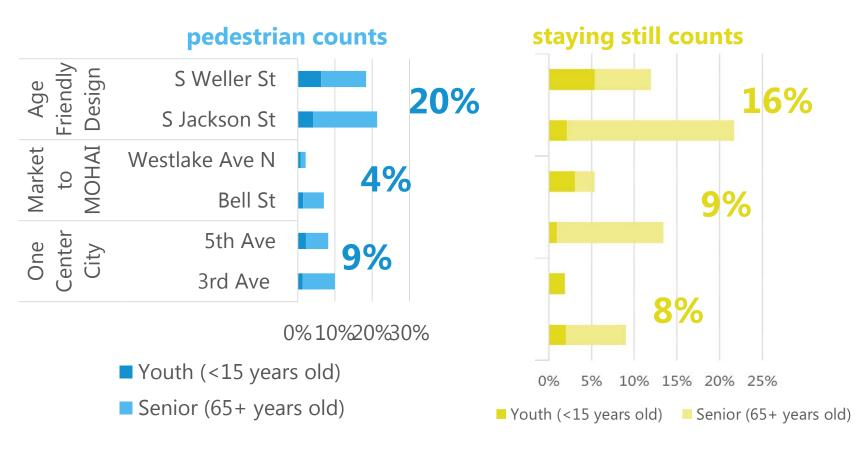
## **ENGAGEMEN**



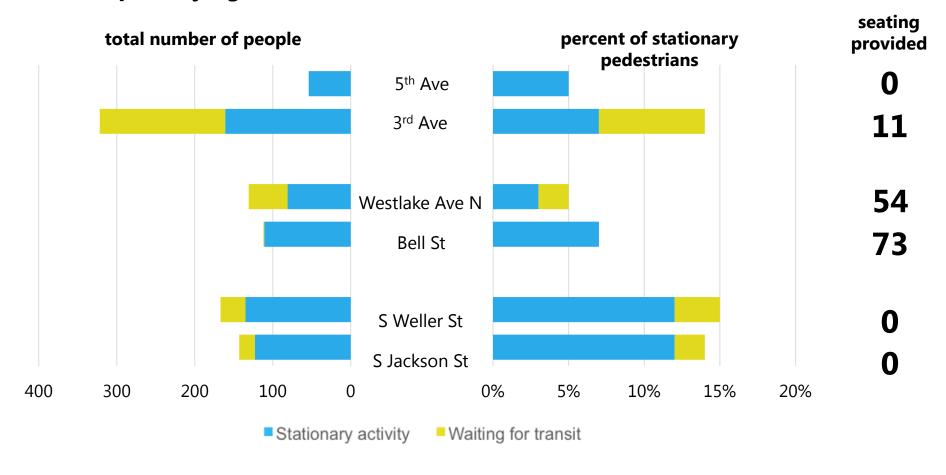
#### **Pedestrian counts at different times**



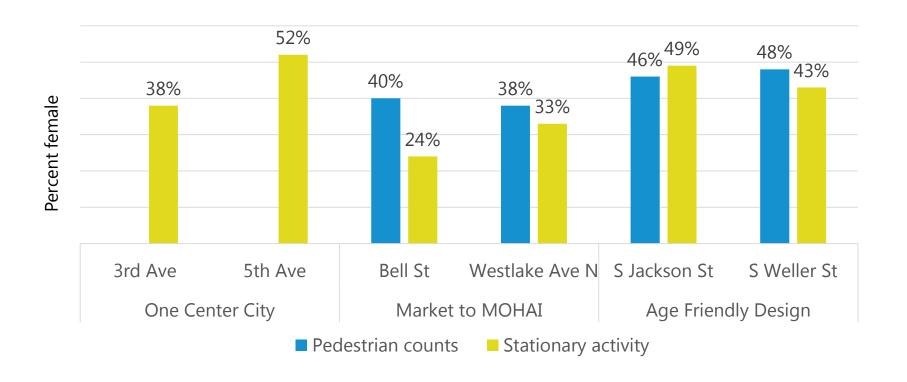
#### **Indicator: age**



#### **People staying still**



#### **Indicator:** gender

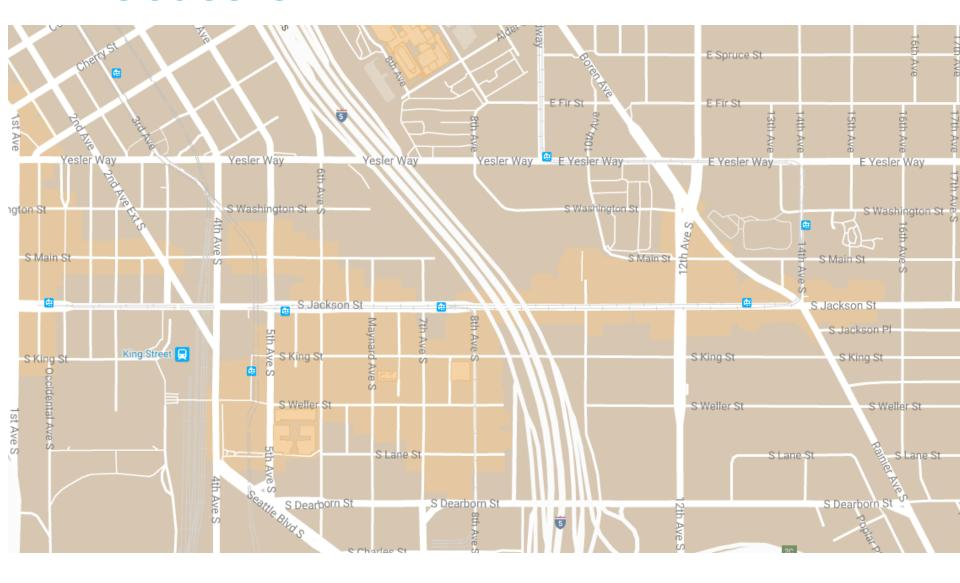




## Special Review District

- A. Reestablishing the District as a stable residential neighborhood with a mixture of housing types;
- B. Encouraging the use of street-level spaces for pedestrian-oriented retail specialty shops with colorful and interesting displays;
- C. Protecting the area and its periphery from the proliferation of parking lots and other automobile-oriented uses;
- D. Encouraging the rehabilitation of existing structures;
- E. Improving the visual and urban design relationships between existing and future buildings, parking garages, open spaces and public improvements within the International District;
- F. Exercising a reasonable degree of control over site development and the location of offstreet parking and other automobile-oriented uses; and
- G. Discouraging traffic and parking resulting from athletic stadium events and commuters working outside the District.

### Discussion



## Questions?

Susan.mclaughlin@seattle.gov | (206) 733-9649

#### www.seattle.gov/transportation









