

Presentation Outline



Project Introduction

- Purpose
- Program

South Park

Urban Design Context

Site

- Views
- History

Community

- Demographics
- Input
- Design Themes

Options

- Oxbow
- Circle
- Oval
- Oxbow

Next Steps

Questions & Comments



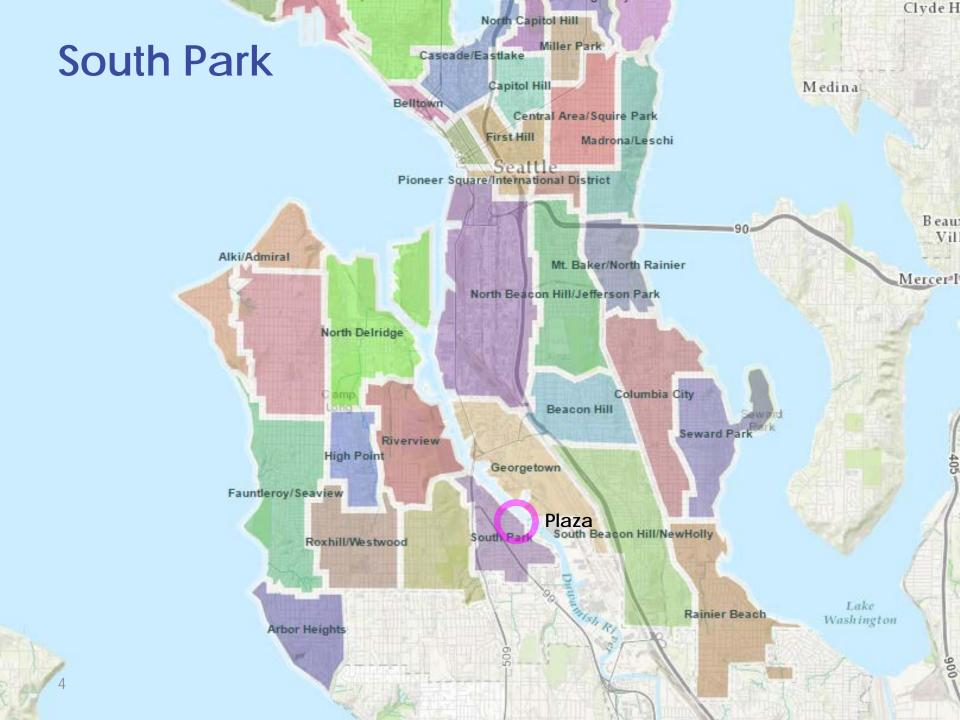
Purpose

- This is one of 14 landbanked sites acquired to provide additional access to open space in identified gaps throughout the city.
- The design will serve as an urban plaza, connection to King County improvements and will reference the South Park Green Space Vision Plan.
- As this fund is for open space, there is a 15% max. Limit on impervious surfaces within the property lines with the exception of pathways and surfaces, under canopy of trees.

Program

 There is no fixed program; program is being developed through site opportunities and constraints, and community input









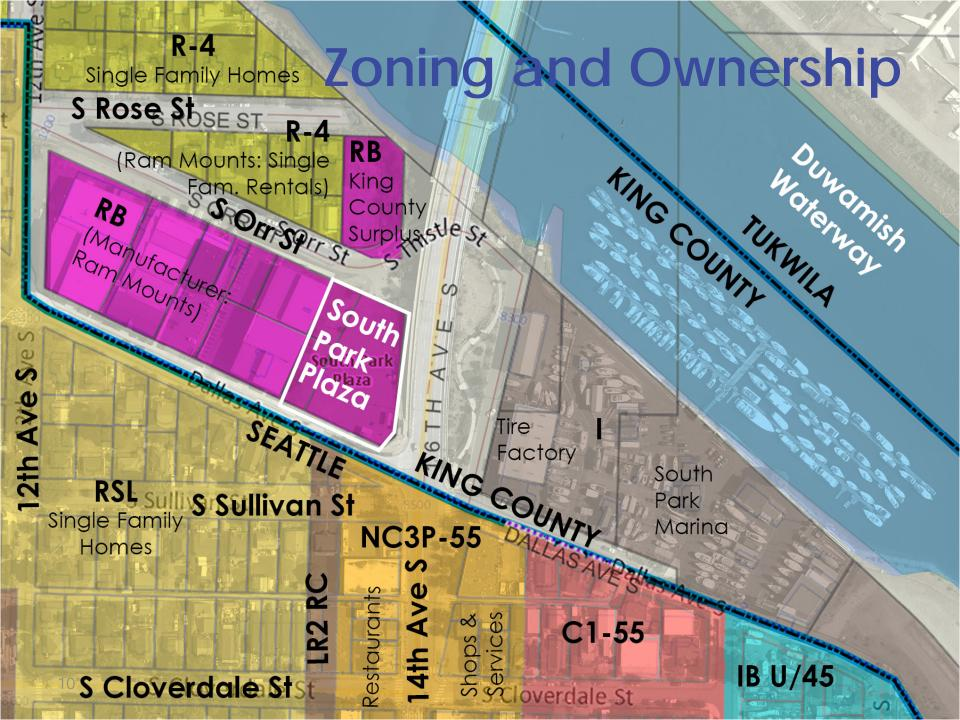
For decades, the community has dreamed of a river walk and increased open space to increase livability and overcome historic inequities.

Community Vision

























Duwamish place name:

Lwalb

"abandoned" {leGelb} for a small channel across a flat on the west side of the new river. It is an old river channel where the river has changed its course



Community Today

South Park today is vibrant and diverse but bears an inequitable share of pollution from traffic and industry and many in the community are at high risk for displacement and poor health.

Data & Photo Sources: Outside Citywide & Duwamish Valley Action Plan



South Park

All Seattle


White

Multi./Other

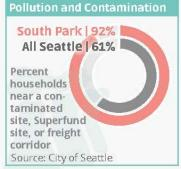
Black


People of
Color

Source: ACS 2013

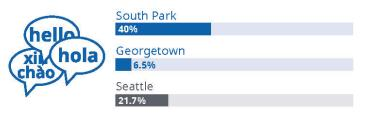








Speak Language Other Than English at Home



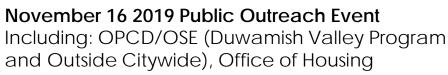


Community Input



Fall 2019 Duwamish Valley Youth Corps (DVYC)

 SPR staff supported DVYC members in preparing a presentation for their Environmental Justice Youth Forum



- Strong themes were daily activation that will keep the park safe, walking/running/biking loops (for kids within the park and connecting to the Riverwalk), play features, and river access.
- Children and adults drew 21 plans for the park, many featuring soccer, basketball, and other structured games; play equipment; and vending.

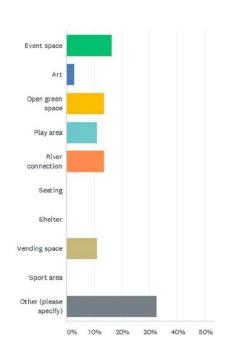


Nov 16th Presentation, South Park Plaza Team Duwamish Valley Youth Corps (DVYC)

Community Input

January-February 2020 Online Survey

49 responses



Times have changed and open space is not valuable if it does not serve community which has lived here and is now being displaced.

I'd like to see more than just one thing in the plaza. Event Space, Art, Open Green Space, River Connection, and Vending Space

Green Space that has large native conifers for all season air quality, noise buffer. A connection to the River, and Native Duwamish Artwork by local Duwamish Artists.

Vendors and small businesses attract people at different times of day and really make urban plazas vibrant.

[I remember] The County Line restaurant, the red brick street, the houses that were near there that are now gone. The future park should tell that this is a NEIGHBORHOOD not an industrial /waste zone.."

That this is sacred land that the Duwamish ought to have access to for their canoe events.

Ongoing Site Activation

SPR has assisted the community in hosting activation events at the site



2019 Lucha Libre

Nov 2018 Dia de los Muertos

Options outreach through September 30, 2020

- Boards at Plaza
- Postcards mailed this week
- Meeting with youth of Duwamish Valley Sustainability Group
- Spanish radio PSAs
- Online Survey (Spanish, Vietnamese, English)

Community Design Themes

event/flexible activity space

- · Screening movies on warehouse building/outdoor movie theater/ summer movie nights
- Outdoor music venue
- Covered & lit space
- Spaces for large families to aather/brina kids
- Meeting place for young people
- Multi-use space for events
 - o Honk Fest
 - o Lucha Libre







View from former bridge at Bridge Wake, 2010

- · Utility connections for vendors
- Access for food trucks and vendors
- · more vendors would bring activity and promotion to business district



Farmer's Market (South Park Market on Wheels, 2009)





Space for Taco Trucks & other mobile food

- celebrate cultural events from all of the segments of the community
- Show the multicultural connections with a "center" or a "statue"
- Fountain as cultural feature



Plazuela 27 Septiembre, Los Mochis, Mexico





- Multi-age play features
- Playaround
- · Zip line
- Skate park
- Play spaces
- Climbers on edge of plaza
- · Mini soccer field & turf
- Games
 - o Chess/checkers (large set or tables)
 - o Ping pong









- On warehouse
- On bridge wall
- Sculptures kids can climb on
- Incorporate kid art (tile/mosaic)

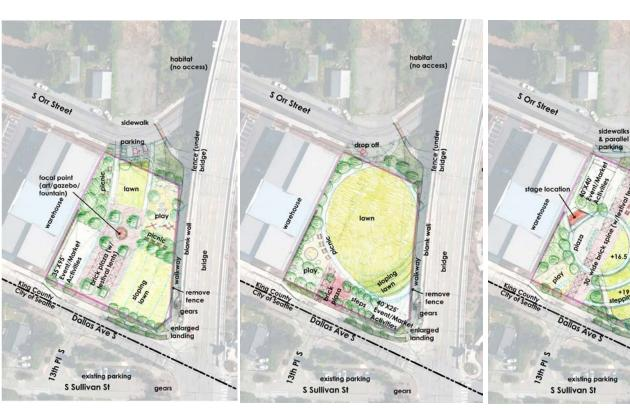


Mural painting on former South Park Bridge



Mural on the County Line Building after its closure, 2010

Options







Spine

Oval

Round

Oxbow



Spine

A formal brick plaza recalls historic road and orients movement through park and toward the river.

S

picnic picnic seating within native planting (stormwater treatment)



vending

tents in plaza can spill to 13th



Farmer's Market (South Park Market on Wheels, 2009)

event/activity space

space for events, activities



Autumn Moon Festival

lawn

small lawn off Orr for informal play play area nestled at bridge



focal point

central focal point (gazebo/ fountain) in plaza



Old Town Plaza, Alburquerque, New Mexico

plaza

brick plaza (recalling historical road) w/formal planters aligned to 13th Place



Historic 14th Ave S Brick Road (photo from 2009 Historic **Engineering Report)**



play



Spine

paths

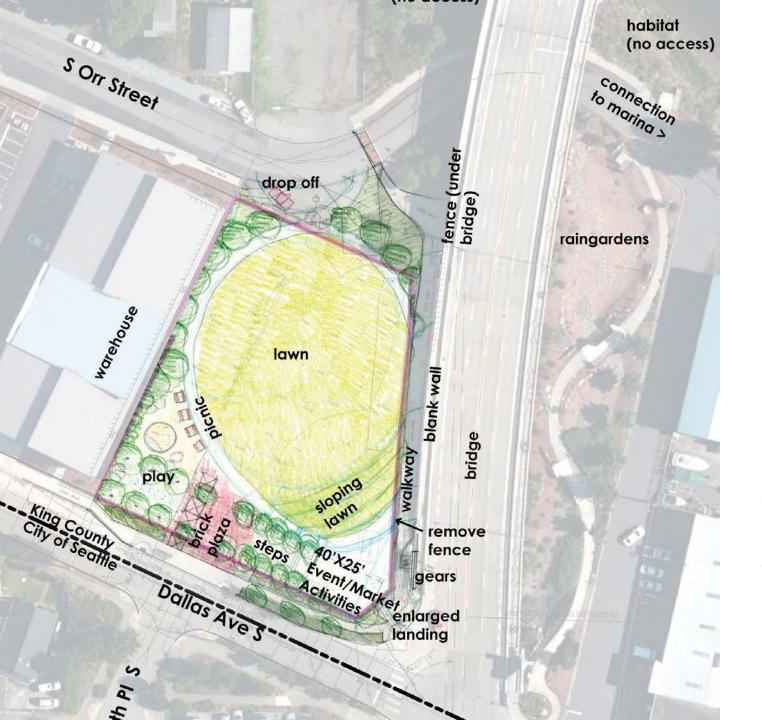
maintain existing bridge walkway



lawn amphitheater

informal sloping lawn amphitheater





Oval

A large lawn is a green community center with flexible space for large events, pick up sports, and informal gatherings.

paths curving paths meets existing path small plaza on Dallas allows for along bridge



picnic

picnic seating

planting

native planting (potential to treat stormwater)



play

play area on Dallas



plaza

festivals to spill from park and incorporate 13th



Olvera Street, Los Angeles

steps

staircase with trees leading down to brick plaza



vending

food trucks in street



lawn

large open lawn with small sloping edge to meet Dallas & 14th corner for events and pickup sports



amphitheater



steeper lawn amphitheater

event/activity space

space for events, activities



Oval

(no access) habitat (no access) S Orr Street connection to maring & sidewalks fence (under bridge) & parallel parking Frent Morket raingardens 30' Wide brick spine (W. Festival lenis) stage location Worehouse lawn walkwaysloping +18 bridge stepping and stepping at the stepping and stepping and stepping at the stepping at the stepping and stepping at the City of Seaffle remove fence gears Dallas Aves +21 enlarged landing

Round

A formal event space oriented toward a performance space and bisected by a wide brick walk for vending.

s orr st

event/activity space

space for events, activities



Day of the Dead, 2018

stage

location for stage at central plaza



Panhandle Bandshell (currently on site, deconstructed)

play

play area on Dallas



plaza

paved brick plaza stretches from Dallas to Orr to create spine for festivals



Historic 14th Ave S Brick Road (2009)

planting

planting areas are opportunity for treating stormwater



vending

oriented on brick 'road'



Olvera Street, Los Angeles

awn

curving path peels off existing bridge walkway, framing small open lawn

Round



paths

maintain existing bridge walkway



amphitheater

wide curving amphitheater - lawn with seatwalls - steps up to a bigger landing at 14th corner



Niles Town Plaza, Fremont, California



Oxbow

A site sculpted to recall the old oxbow, with soft natural forms meeting architectural hardscapes for events and vending.

s orr st

play small play area off Orr



vending

tents in plaza can spill to 13th



Farmer's Market (South Park Market on Wheels, 2009)

event/activity space

space for events, activities

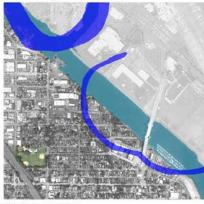


lawn

central lawn is sunken to suggest the oxbow that once made up the space - plaza and building edges are elevated to feel like decks at water edge



Madison Valley Stormwater Facility



Historic river & oxbow

plaza

brick plaza on Dallas aligns with 13th for easy street closure for events



paths

curving paths meeting existing paths along bridge w/ planting areas (potential to treat stormwater)

Oxbow



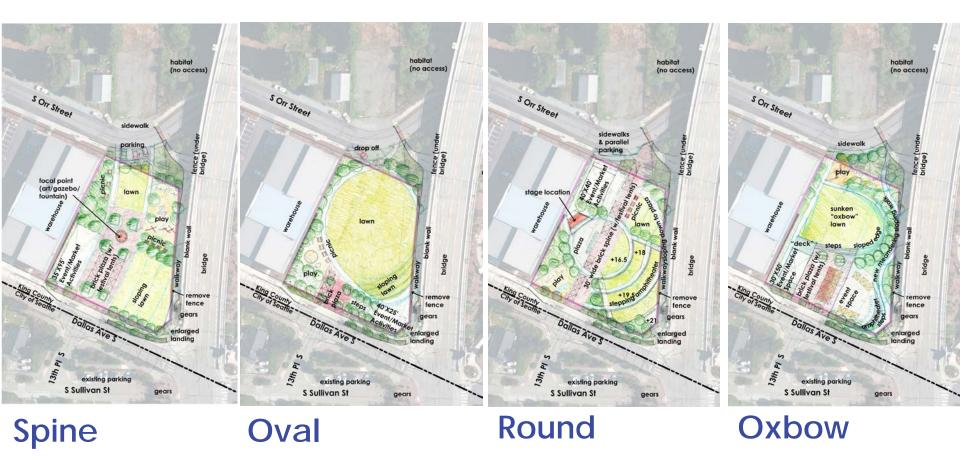
amphitheater

steep amphitheater seating in plaza meets upper corner at 14th



Wallingford Playfield/Hamilton M.S.

Next Steps



Questions & Comments

King County Parcel Concepts

