

Seattle Design Commission Project Overview and Update







Presentation Overview

PART 1:

- Team Introduction
- Background/Purpose
- Update: Pedestrian Land Bridge and Approach Areas
- Comments/ Discussion

BREAK


PART 2:

- Montlake Lid to 24th Avenue E
- Comments/ Discussion

FOLLOW UP/SUMMARY

- Proposed Timeline for SDC Formal Review
- Next







SR 520 Montlake to Lake Washington Project Overview

- WSDOT / City of Seattle
 - Community Engagement (2012 2018)
 - City Departments and SDC engagement with RFP
 - Section 106 Concurring Parties
- RFP Design Build
 - Process
 - Graham Awarded Design/Build Contract December 2018
- Status
 - Implementation Design In Progress
 - Task Force Meetings
 - Construction start
 - Sequencing





Building the "Rest of the West" in Seattle



SR 520/I-5 Express Lanes Connection Project

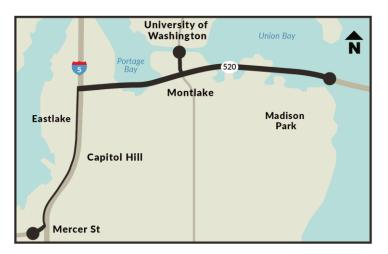
Construction estimated start: 2020 Estimated duration: 3 years Portage Bay Bridge and Roanoke Lid Project

Construction estimated start: 2023 Estimated duration: 6 years Montlake Cut Bascule Bridge Project

WSDOT will begin additional coordination in 2020 with community stakeholders and agency partners regarding project scope

Montlake Project

Construction start: 2019 Estimated duration: 4-5 years



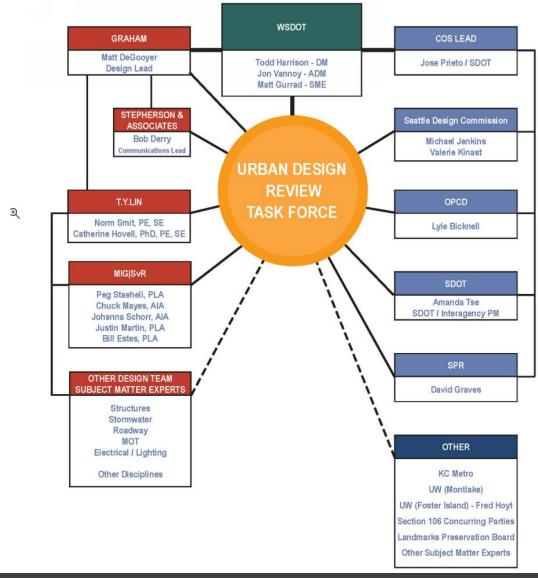
Note: project dates are estimated and subject to change







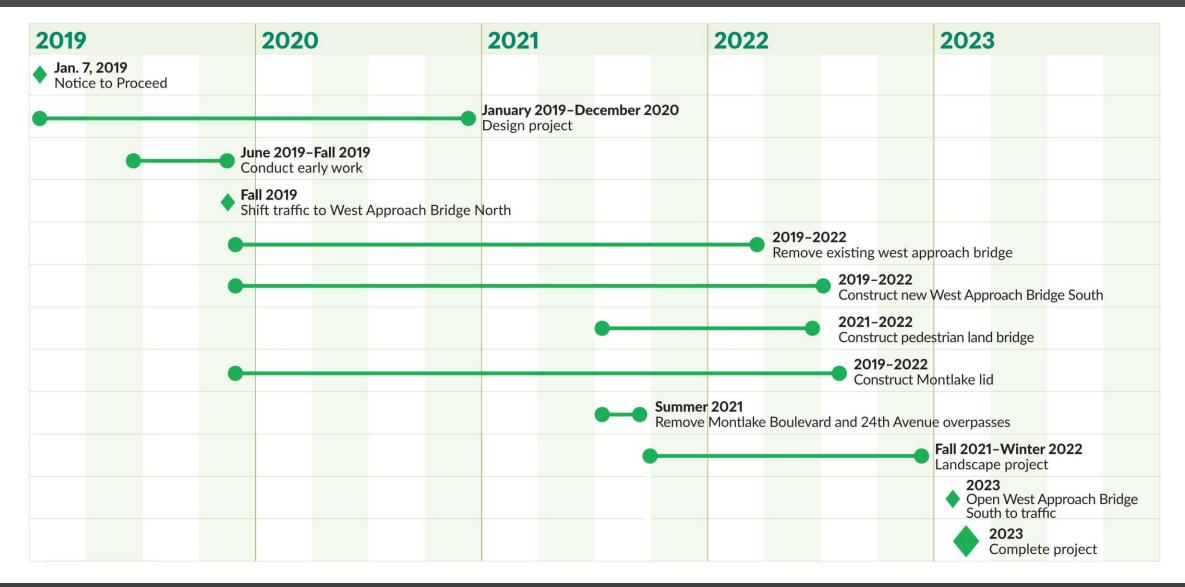
Team Introduction







SR 520 Montlake to Lake Washington Schedule





Background/Purpose

Seattle Design Commission Engagement

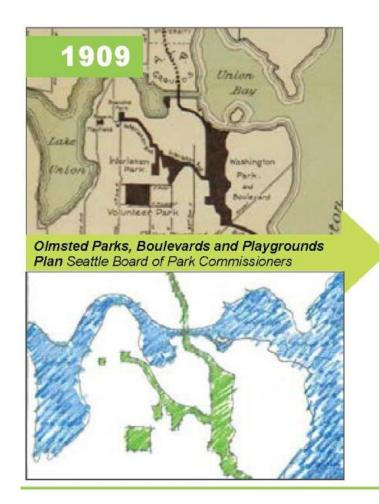
- SDC 2010 2018
- SDC Design/Build Review #1 February 21, 2019
 - Contract Overview and Comparisons of Design
 - Prescriptive Requirements: Materials and Elements
- SDC Design/Build Review #2 July 18, 2019
 - Design/Build Overview
 - Pedestrian Land Bridge Update
 - Lid and Neighborhood Open Space
- SDC Design/Build Review #3 Fall, 2019
 - Eastern Area including Foster Island
 - Pedestrian Land Bridge and Mobility Connections
 - East Montlake Park

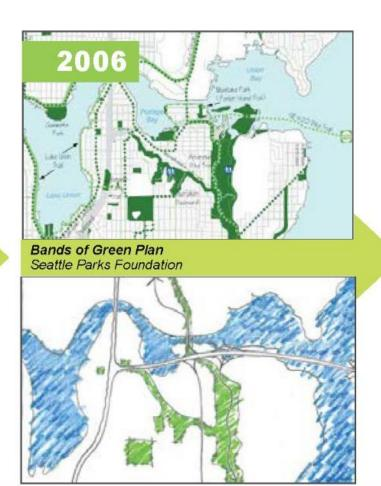







Nature Meets the City (Seattle Segment Community Vision)








Nature Meets the City (2012 Montlake Community Concept)





Project Site – Montlake Area






SR 520 Montlake to Lake Washington Project Overview

Major Urban Design Elements

- Neighborhood Open Space
- Pedestrian Land Bridge
- Transit Plaza
- Outlooks and Views
- Nodes
- Pedestrian/Bicycle Paths
- Neighborhood Route of Travel
- Tree Canopy and Planting







2018 WSDOT RFP Plan



Response to RFP Plan (11/2018)





Refined Plan (07/2019)



SR 520 Montlake to Lake Washington Project Overview

- Fall 2019: Lid including the area from 24th Ave. E to Montlake Boulevard
- Winter 2020: Eastern Area including the Pedestrian Land Bridge



*Urban design construction document packages (not construction phasing)







Update: Pedestrian Land Bridge and Approach Areas





Pedestrian Land Bridge and Approaches Update Pedestrian Land Bridge Layout, Context, Planting **Structure and Form Architectural Elements** (E) Outlook





Project Site – Montlake Area





Land Bridge Precedent Images











Landbridge Trailhead, Ocala





Vancouver, WA Land Bridge



Response to RFP Plan (11/2018)





SDC #1 Feedback During Design-Build Phase

SDC's action recommendations / summary comments regarding PLB from 2/21/2019 full SDC meeting for SR 520 Montlake phase update:


- Achieve the **gracefulness** envisioned in the original concept design for the pedestrian land bridge.
- Consider realigning the pathway or relocating the view point if it can result in a better design.
- Continue to seek opportunities to improve upon the RFP design.
- Provide elevation drawings and perspective renderings that show the pedestrian land bridge as a gateway.

SDC Subcommittee feedback on updated PLB design, June 2019:

- Appreciated progress since RFP response, supported the effective use of layout, detailing to work towards the
 vision of a graceful structure that ties into landform, within the precast structural approach.
- Suggested changes to reinforce appearance of landform floating above highway, including coloring bent caps in addition to girders; emphasize shadow line of nosing as it continues off of bridge into approach areas.

Today's goals for Pedestrian Land Bridge:

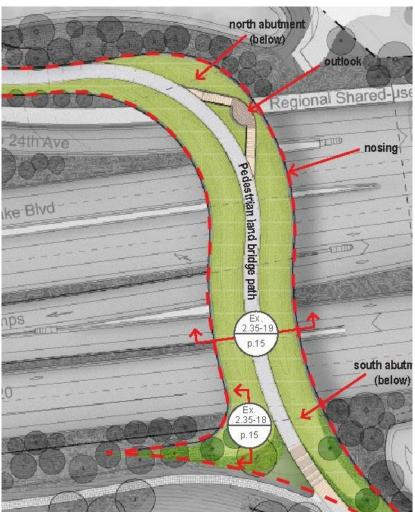
- Provide updates on Pedestrian Land Bridge design
- Gather feedback for final design updates and SDC review in Fall 2019





Concept Evolution

2018 WSDOT RFP Plan



Response to RFP Plan (11/2018)



Key Plan

Current Plan (7/2019)





Working Model View – Connections, Landform







Plan - Layout and Context







Column Precedent Images





Girder Precedent Images









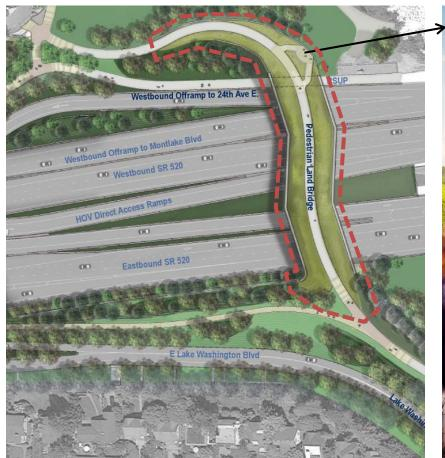






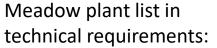


Plantings - Meadow





Pedestrian Land Bridge **planting** – meadow, per RFP

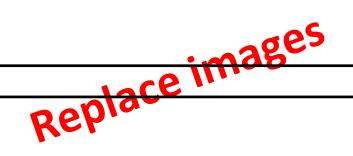


Yarrow	
Achillea spp.	
Bluebunch Wheatgrass	
Agropyron spicatum	
Nodding Onion	
Allium cernuum	
Godetia	
Clarkia amoena	
Lance-leaf Coreopsis	
Coreopsis lanceolata	
Tufted Hairgrass	
Deschampsia caespitosa	
Idaho Fescue	
Festuca roemeri var. idahoensis	
Fed Fescue	
Festuca rubra	
Prairie Strawberry	
Fragaria vesca	
Broadleaf Lupine	
Lupinus latifolius	
Wild Bergamont	
Monarda fistulosa	
Hall's Aster	
Symphyotrichum hallii	
Douglas Aster	
Symphyotrichum subspicatum	





Elevation







Pedestrian Land Bridge Elevation

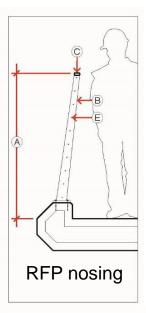


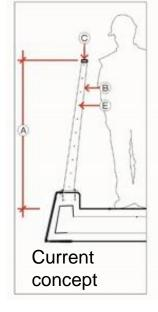




Architectural Elements







Architectural Elements




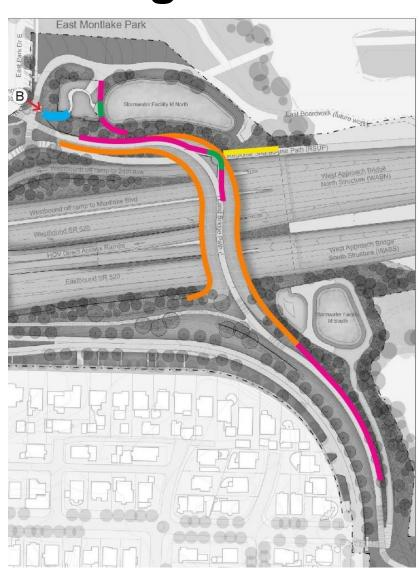




Railings









Architectural Elements

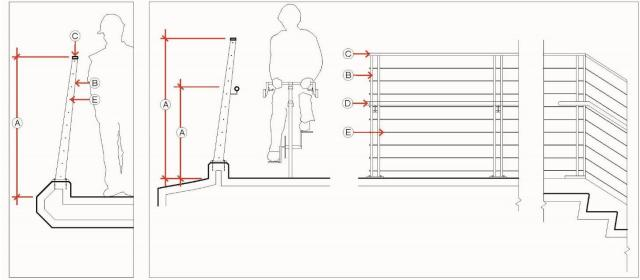


Exhibit 2.35-101: Pedestrian railing type 2 typical section and elevations

F Wood lean rail

SST hand rail, typSST cables, typ

SECTION AND ELEVATION CALLOUTS

Galvanized steel bar stanchions, typ
 Galvanized steel top member, typ

(A) Pedestrian railing and hand rail heights per WSDOT Design Manual, typ

Lean Rail top to be Forest Stewardship Council certified weather resistant hardwood

- Ipe
- Cumaru
- Teak

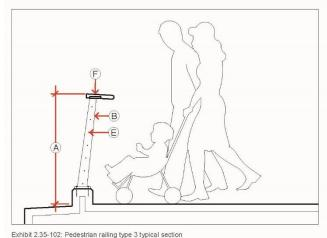


Exhibit 2.35-100: Pedestrian railing type 1

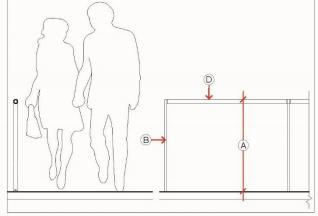
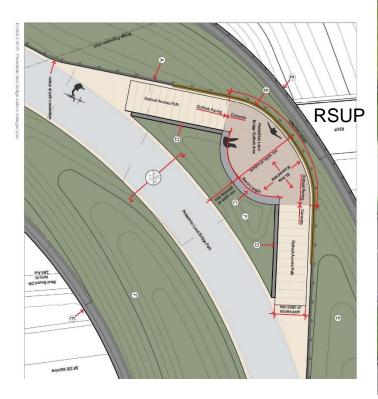




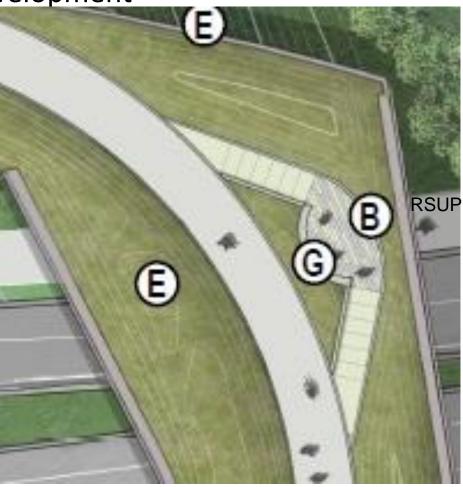
Exhibit 2.35-103: Pedestrian railing type 4 typical section and elevation



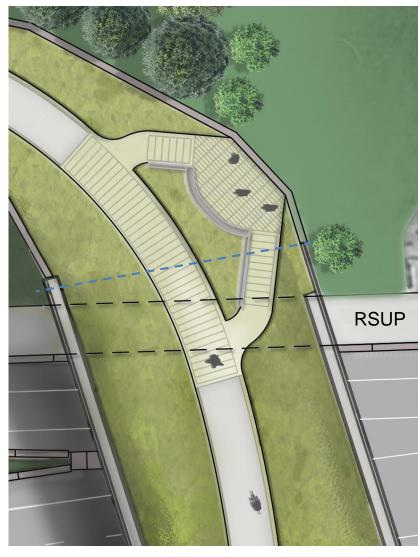
Pedestrian Land Bridge Outlook – Geometry Development



PLB Outlook - RFP



Response to RFP Plan (11/2018)



Current Plan via team design & UDTF feedback

Pedestrian Land Bridge Outlook - Views



Outlook example from floating bridge

Approximate view angle from PLB Outlook as currently located (further north, off of PLB)



SR 520 Montlake to Lake Washington


Walls Precedent Images













Pedestrian Land Bridge Outlook








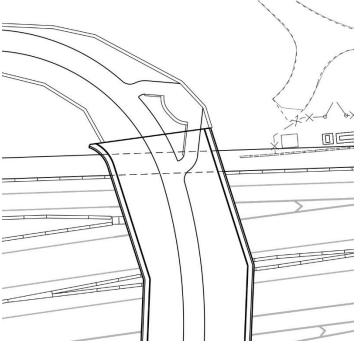
Pedestrian Land Bridge Outlook





Pedestrian Land Bridge Outlook









Discussion – Part 1 (15 minutes)

Pedestrian Land Bridge

- Abutment ends Cheek wall or not
- Dark girder or standard gray coating
- Dark bent caps or column extending ribbon



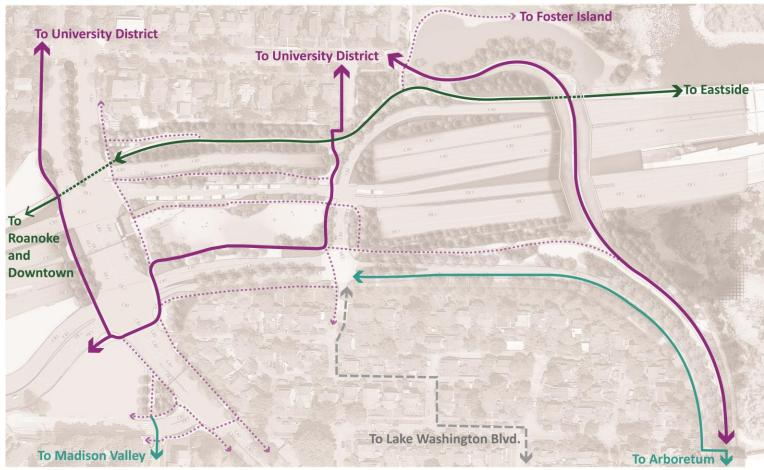




Lid: Montlake Boulevard to 24th Avenue E

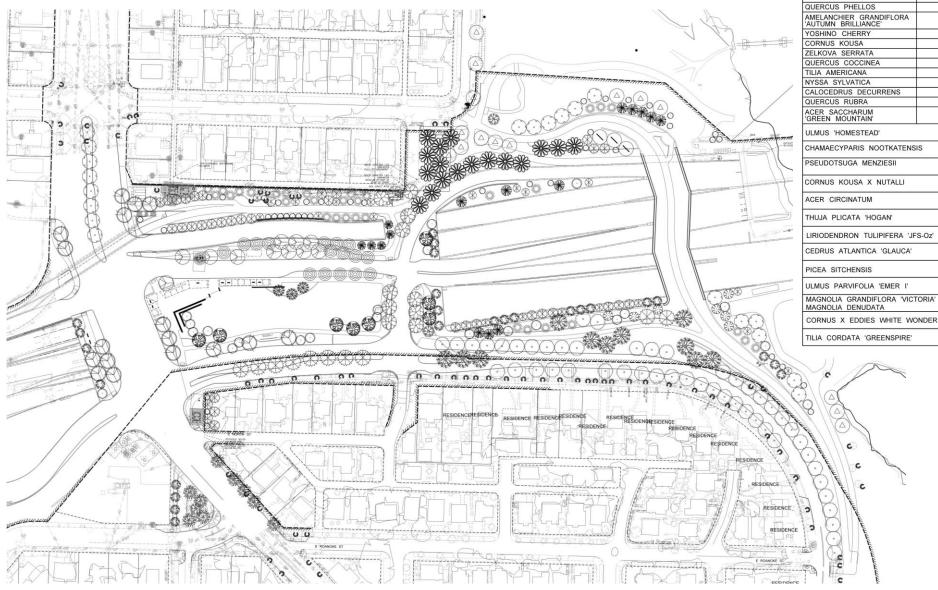
Pedestrian and Bicycle Connectivity







Tree Plan





TREE WIDTHS AND CELL NUMBER

MATURE WIDTH | WSDOT CELL

20-40

15-25

50-75

40-50

30-60

TREE 19

TREE 7

TREE 13

TREE 18

TREE 3

TREE 1

TREE 10

TREE 12

TREE 20

TREE 2

TREE 10

TREE 15

63

THE STATE OF THE S (8)

0

(\B)

(A)

(1)

BOTANICAL NAME

PINUS THUNBERGII

Seating

- Benches (6 feet)
- Transit Benches
- Seatwalls (●+/- 5 long)
- Landscape Walls under 3 feet
- ▲ Cut stone marker with integrated bench





Lid Overview

Current Plan





Lid Overview



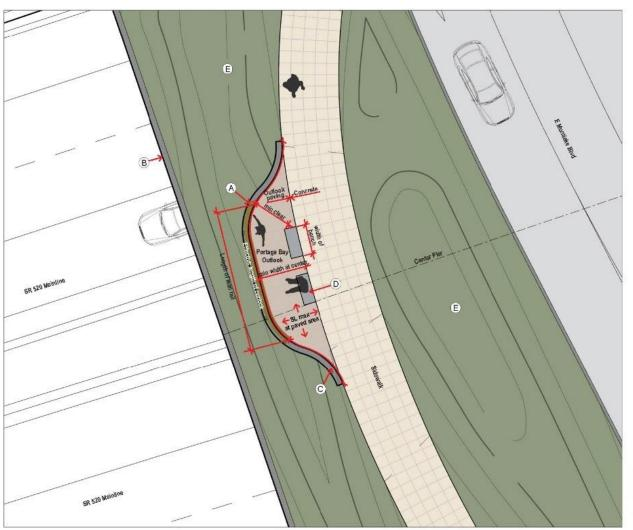
Neighborhood Open Space





Montlake Boulevard

Portage Bay Outlook (2018 RFP)



PLAN CALLOUTS

- (A) Pedestrian railing type 3, see Exhibit 2.35-102
- (B) Portal wall, see Exhibits 2.35-7, 2.35-8, 2.35-9, 2.35-10, 2.35-11, 2.35-12, 2.35-13
- C Landscape wall type 1, 2' height max, see Exhibit 2.35-24
- D Seat wall type 1, see Exhibits 2.35-26, 2.35-28
- (E) Planting and Grading, see Exhibits 2.35-58, 2.35-59, 2.35-82, 2.35-83







Montlake Boulevard

Portage Bay Outlook





Transit Shelters and Canopies

Current Plan





Transit Shelters

Metro Standards





Transit Shelters and Canopies (2018 RFP)

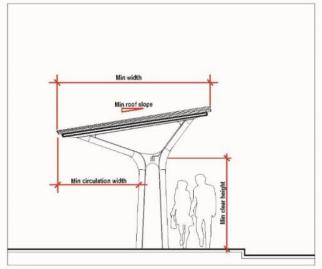


Exhibit 2.35-96: South transit canopy narrowest section

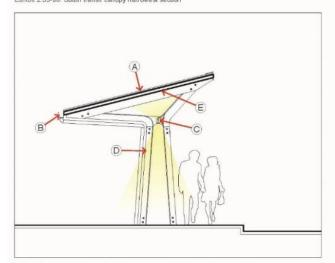


Exhibit 2.35-98: Transit canopies typical section and North Transit Canopy section

Exhibit 2.35-97: South transit canopy widest section

SECTION CALLOUTS

- (A) Standing seam metal roof with neutral light gray finish, fascia to match, typ
- (B) SST gutter and downspout where occurs, typ
- C Up/down light fixture at each column, typ
- Columns composed of built up steel members with "Montlake Black" finish,
- (E) Structural wood decking with clear finish, typ

Transit canopy materials per RFP Technical Requirements:


- Canopy decking & framing, structural decking - wood
- Roof standing seam metal, light gray finish
- Columns steel with black finish

Transit Shelters and Canopies





Transit Shelters and Canopies






Lid and Neighborhood Open Space







Proposed Timeline for SDC Formal Review

- SDC Review #1 February 21
- Topical Meetings/OTS Reviews with Subject Matter Experts
- SDC Review #2 July 2019
 - Pedestrian Land Bridge Update
 - Neighborhood Open Space (Lid) Design Package 1
- SDC Review #3 Fall 2019
 - Pedestrian Land Bridge Design Package 2
 - Open Space Restoration
 - Trails
 - Interpretive and Wayfinding

Next...

- Topical Meetings/Over-the-shoulder Reviews with Subject Matter Experts
- Nature Meets City Refinement
 - Pedestrian Land Bridge
 - Neighborhood Open Space (Lid)
 - Regional Shared Use Path (RSUP)
 - Freeway Corridor Landscape and Wall Treatments
 - Neighborhood Connections
- Stormwater Facilities and their Relationship to Shoreline and Open Space
- Seattle Design Commission Meeting in Fall