I Census Data

Creative Conversations Series about Data in Seattle

I Census Data is a collaborative effort between the Seattle Department of Neighborhoods, the City Demographer in the Office of Planning & Community Development, and the Seattle Office for Civil Rights.



Our First Look at the 2020 Census Results August 31, 2021 12-1:30 pm





Providence Kamana Song writer/producer/ interpreter

Youth Program Manager of the Congolese Integration Network. A Trusted Community Messenger for the 2020 Census Member of the former Washington Census Alliance now <u>Washington Community Alliance</u>





I Census Data

TOGETHER


 This series brings together community members, city agencies and staff, data professionals, and community artists for interactive presentations and conversation about Data.

SEATTLE DATA

 You will learn about city facts and statistics and, most importantly, talk about what all this Census data tells you about our city.

Seattle is in Duwamish territory.

We recognize that we are on Indigenous land, the traditional and current territories of the Duwamish people.



I Census Data

Today's Agenda

- **12:00**
- Today's People Introductions
- Where does today's data come from?
- Community's Census 2020 Outreach efforts
- King County and Seattle first look at results
- Q&A
- 1:30 Adjourn

RESEARCHERS, CITY AGENCIES, ARTISTS, COMMUNITY

I Census Data


Today's People from the City of Seattle

- Elsa Batres-Boni, Civic Engagement Advisor, Department of Neighborhoods
- Cherry Cayabyab, MPA. 2020 Census Seattle Task Force member, owner/principal at KAYA Strategik
- **Rebeccah Maskin**, King County Demographer
- **Diana Canzoneri**, City of Seattle Demographer

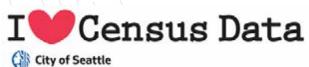


Cherry Cayabyab

Cherry is an immigrant and owner/principal of KAYA strategik, an equitable strategies WMBE consulting firm. KAYA means "capacity" in her native Tagalog. She has twenty plus years' experience in BIPOC community and civic engagement; and equitable policy and systems change with the public, private and philanthropic sectors. Cherry cofounded the statewide 100+ BIPOC coalition WA Census Alliance (now WA Community Alliance) that deployed hundreds of trusted messengers in Census 2020. She has received the Seattle's Smartest Global Woman and Champions of Justice awards for her race and social justice work.




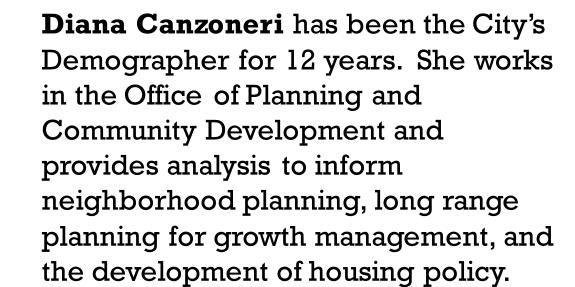





Rebeccah Maskin is a


Demographic Planner in the King County Office of Performance, Strategy, and Budget. She works in regional planning and has served as the county demographer since 2018. Before coming to King County, Rebeccah worked for a decade at the Puget Sound **Regional Council as a Principal** Planner, focusing on land use forecasting and growth management planning. She loves maps, spotting trends in all facets of life, and her dog, Olga





She also provides information on population characteristics and community conditions to officials and colleagues throughout the City organization, with a particular focus on advancing racial and social equity.





Oct 2020

Census 2020

April 2020

April 2021

August 2021

Community Organizing, Advocacy and Get Out the Count! (GOTC)

Census Data

City of Seattle

Barriers to Census Participation and Count (examples)

- Distrust, safety and data security
- Citizenship question
- Federal Census Bureau organization
- Community erasure (e.g., unhoused and sexual orientation and gender identities)
- COVID pandemic and more

Communities organized to support capacity to work on Census participation


- Advocacy of government and philanthropy local count committees – Seattle Census Task Force
- \$20 million WA state budget for first time & 4th in the nation
- WA Census Alliance 100+ BIPOC orgs and Trusted Messengers model
- Increased philanthropy/resources >> increased Census capacity



Community questions

Community Questions

1	What are the numbers of African American Blacks, (descendants of slaves) as opposed to Ethiopians and Eritreans in Seattle?		
2	How have we included unhoused communities? What are the actions being taken to collect census information on the unhoused communities for equity in representation?		
3	I was wondering if you could address differential privacy and its effect on smaller racial groups in Seattle.		
4	Interested in seeing data related to 60+, and also people with disabilities, by age, by race, if possible. Thanks.		
5	I'd like to learn about population and housing type, in particular how many residents live in apartments vs single-family.		
	• What was the number of housing units added in Seattle in the last decade versus the growth in population? (and what was the total number of "sleeping rooms" that were added by those units)?		
	• How many units of housing (and sleeping rooms) were lost to new development? (roughly trying to determine net gain of housing for the population)		
	Can you describe changes in household size, household makeup, and children over the last decade?		
	• Can you share information about household income and correlate that to housing price/cost (own vs rent)?		
6	How will this impact EEO Availability?		
7	How, when and by whom is Seattle being redistricted?		
8	Where can I access past session recordings/slide decks?		
9	Hoping for tips on searching up data for suburban cities, and hearing regional data results		
10	Interested in looking at demographic data with as much disaggregation as possible (Asian and Pacific Islander separated, Asian data also disaggregated if possible).		




Decennial Census

- Designed to provide an **official count** of population
- Conducted once a decade
- 2020 Census had 10 questions
- Basic topics: sex, age, race, ethnicity, household size and type, owner or renter housing occupancy, group quarters

The American Community Survey

- Continuous survey
- Each household has roughly a 1-in-500 chance of being selected within a month.
- Provides estimates of population, social, economic and housing characteristics; not an official count.
- Describes characteristics over a period of time: 1 or 5 years of data.



Topics in the Decennial Census and ACS Data

Key:	Demographic:	Socia
кс у .	Total Population	Ances
American	Age—under 18, 18+; detailed age groups	Disabi
Community Survey	<mark>Sex</mark>	Educa
(ACS):	Hispanic or Latino ethnicity—basic; detailed	Langu Reside
includes <i>all</i> topics	Race—basic; detailed	Place
listed (<u>and more</u>)	Household Population	Year o
	Ave. Household Size; Household and Family types, detailed	Schoo
Decennial Census : includes all topics	Group Quarters Pop—in basic GQ types ; detailed	Econ
highlighted in vellow	Housing:	Incom
and green)	Number of Units—Occupied, Vacant; detailed	FoodS
	Tenure (Owner/Renter)	Health
Decennial Census	Monthly Housing Costs	Emplo
Redistricting Data:	Year Moved into Unit	Wages Indust
includes <mark>only topics</mark>	Occupants per Room	Occup
highlighted in green.	Value of Home	Comm
	Year Structure Built	Work
	Units in Structure	
	Number of Bedrooms	
	Plumbing, Kitchen, Utilities, Internet	
	Vehicles Available	

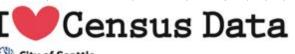
al:

stry oility ational Attainment uage ence 1 Year Ago of Birth of Entry into U.S. ol Enrollment

nomic:

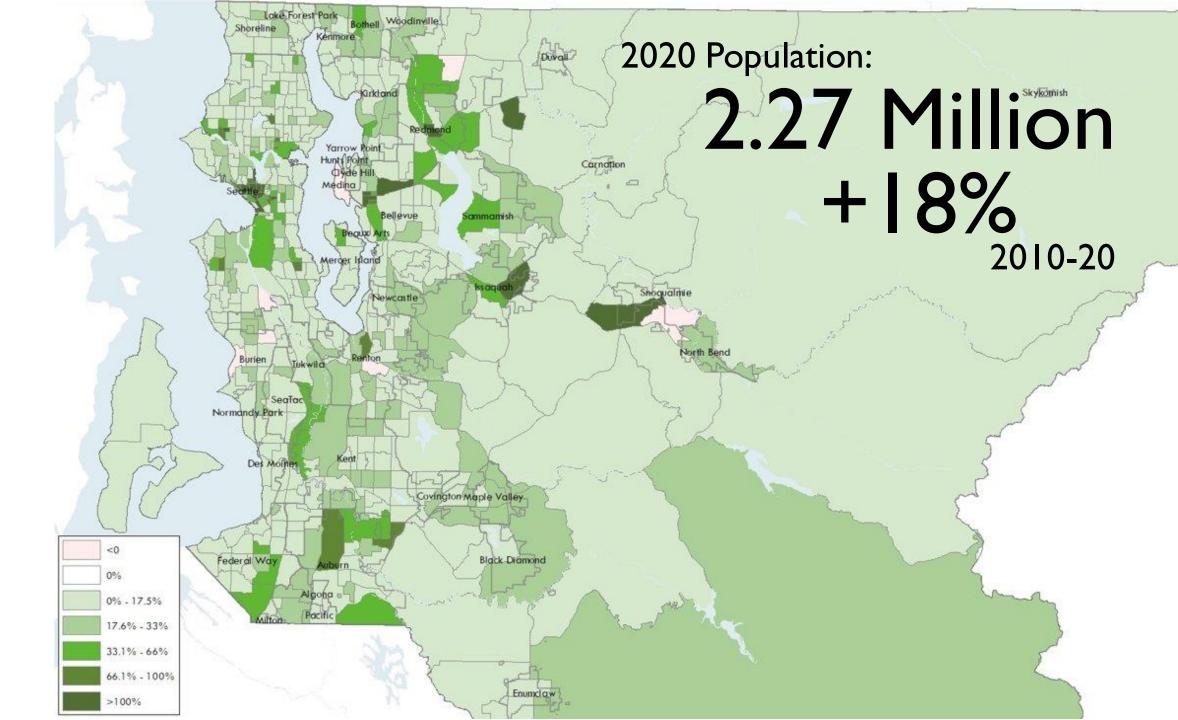
ne and Poverty Status Stamps/SNAP h Insurance Coverage oyment S try pation nuting and Place of

King County and Seattle Trends

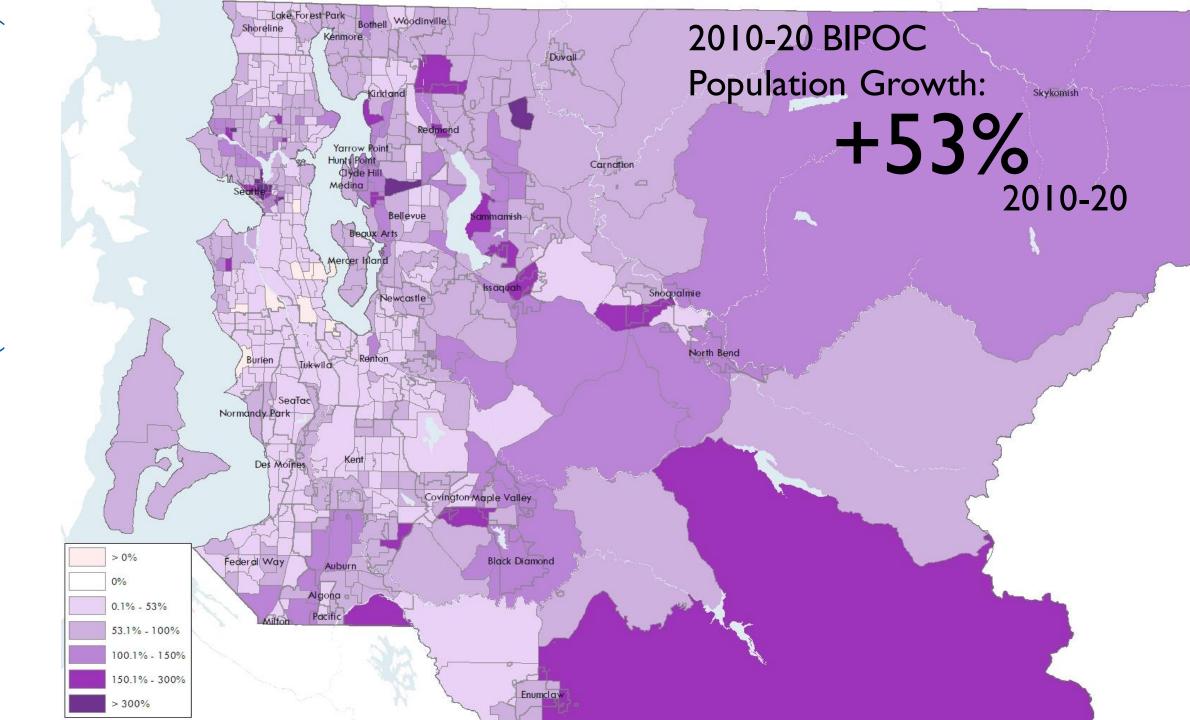


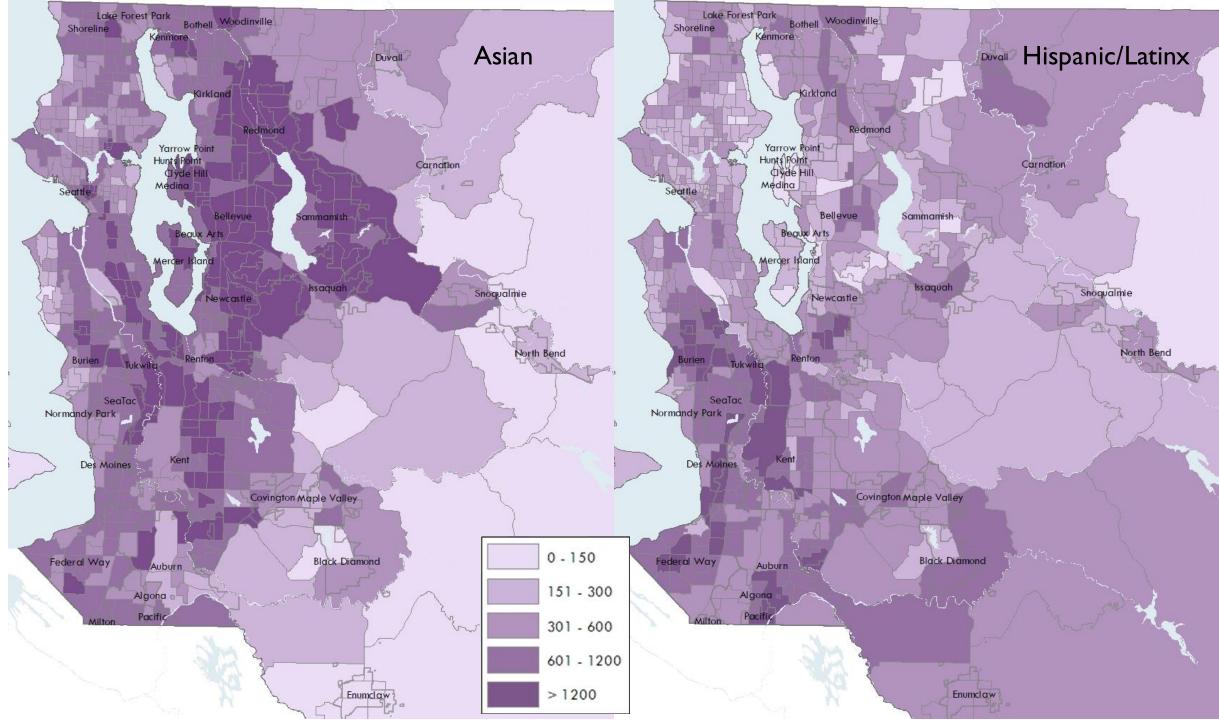
City of Seattle

Growth over 2010) Population (% increase (

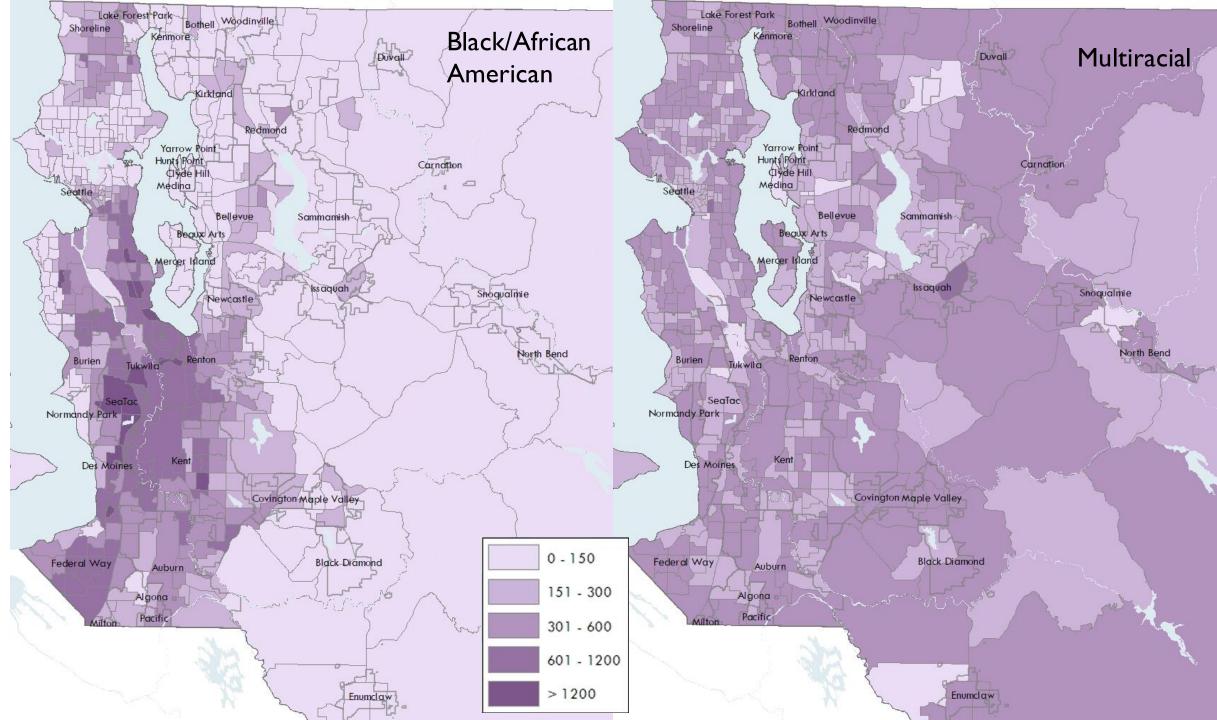


Growth over 2010) Population (% increase ()BIPO(

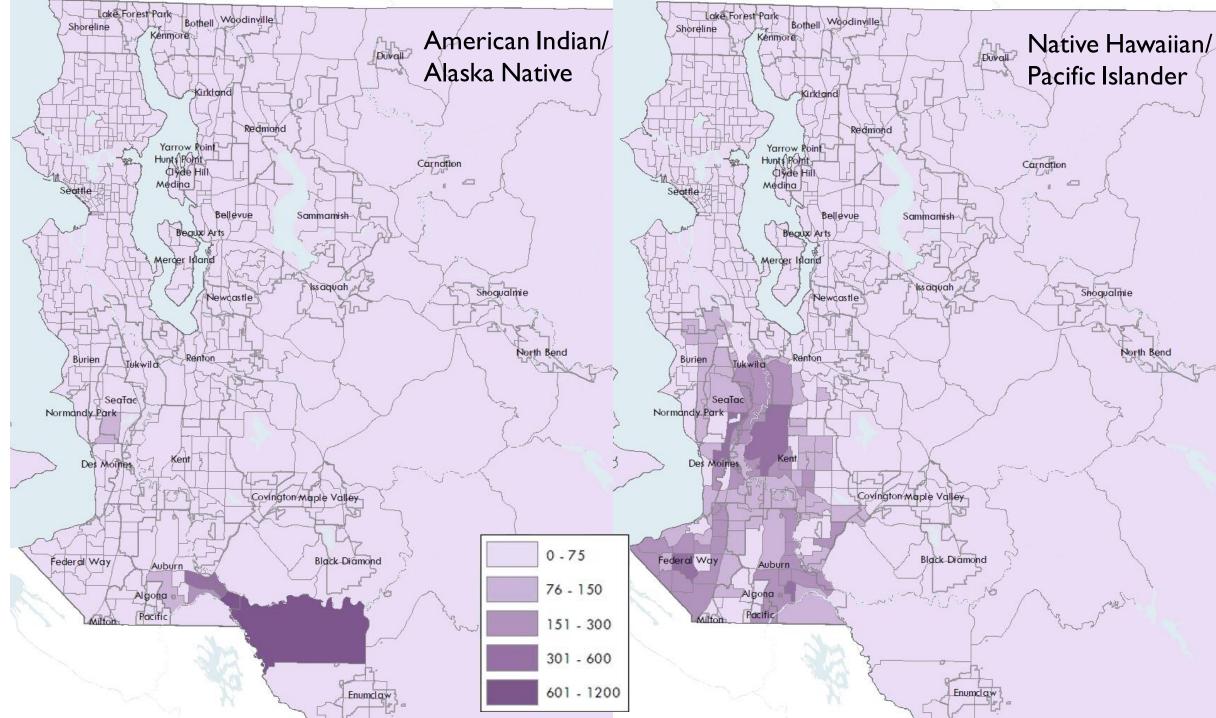




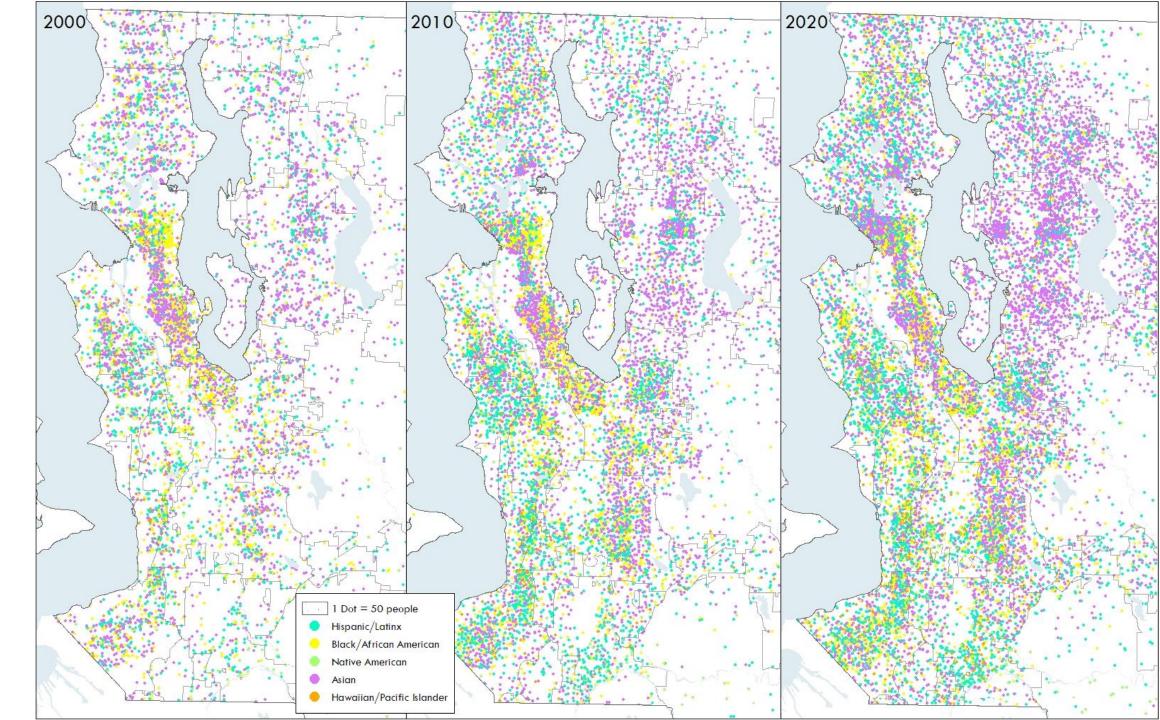




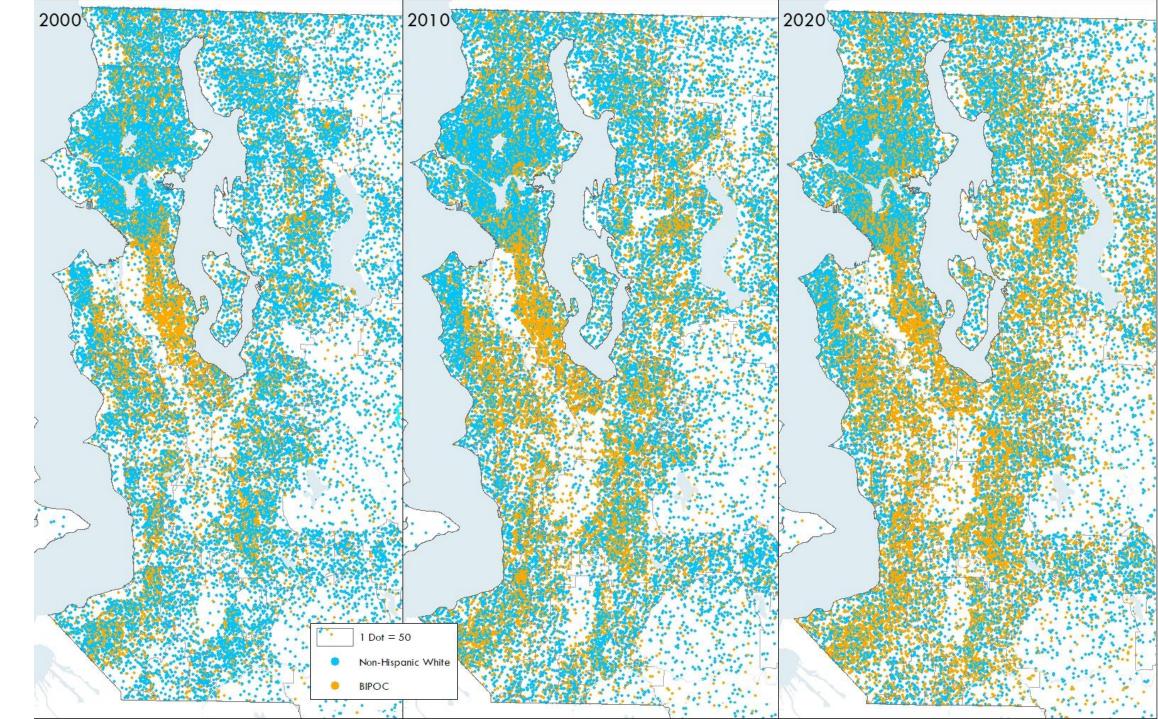




Concentration e and Ethnicity Race by



Concentratior by Race and Ethnicity



King County Countywide Trends

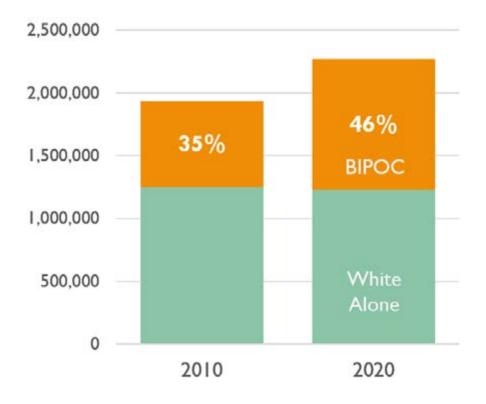
- 94% of population growth happened in cities
- 41% growth concentrated in central King Co.
 - 28% South County
 - 31% East County
- Fastest growing cities:
 - Redmond 34%
 - Milton 34%
 - Snoqualmie 32%
 - Issaquah 32%
 - North Bend 29%
 - Newcastle 25%

- Most Growth*:
 - Seattle 128,300
 - Bellevue 24,000
 - Redmond 18,700
 - Kent 18,100
 - Renton 14,700
 - Auburn 14,500

* holds 2020 city boundaries constant

King County Countywide Trends

• Asian, Hispanic, Multiracial, and other communities of color accounted for 100% of the County's growth 2010-20

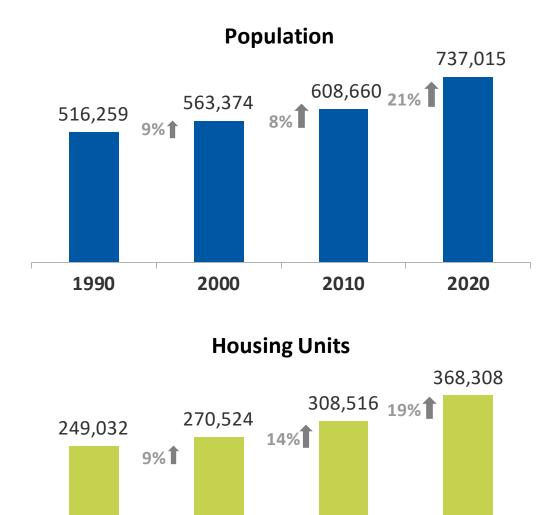


- Every city and Census Place saw increased diversity
- Places with highest concentrations of BIPOC communities in 2020:
 - Skyway-West Hill: 76% BIPOC
 - Tukwila: 72%
 - SeaTac: 71%
 - White Center: 67%
 - Kent: 63%

Seattle in the 2020 Census : By the Numbers

- The **2020 Census count for Seattle** is **737,015**.
- **Seattle** is the **18th** most populous city in the U.S.
- The **Seattle-Tacoma-Bellevue Metro Area** is the **14th** most populous metro in the U.S.

Seattle's Population & Housing Trends:



2000

2010

2020

1990

Seattle's 21% **population growth** from 2010 to 2020 was:

- more than double the growth experienced in previous two decades
- faster than King County's 18%
 population growth from 2010 to 2020

Seattle's 19% **housing growth** rate from 2010 to 2020 was also

- higher than Seattle's housing growth in previous two decades
- higher than the county's 14% housing growth from 2010 to 2020

Seattle's Growth Rate in Context (continued)

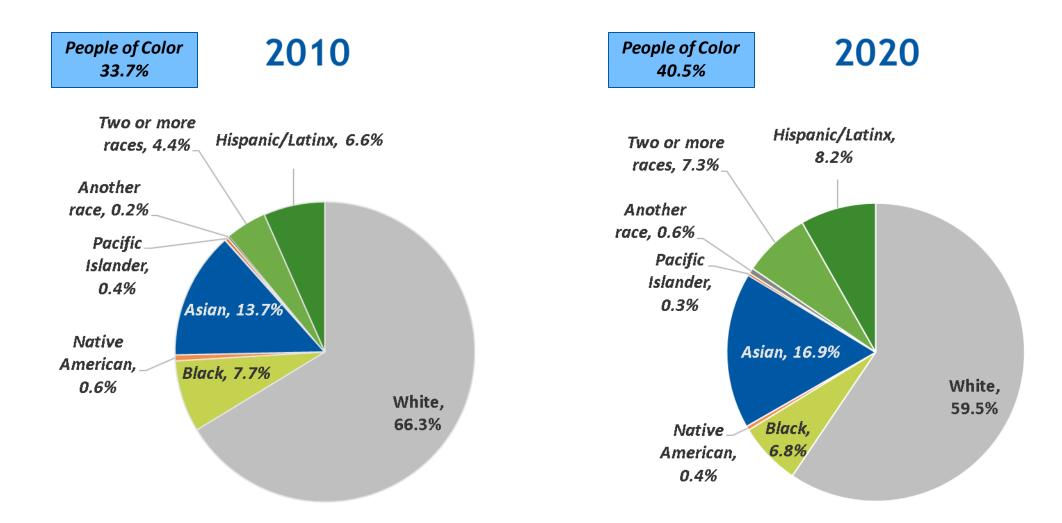
Seattle was one of 14 cities in the U.S. that grew by more than 100,000 people from 2010 to 2020.

Screenshot from Census Bureau <u>News</u> <u>Conference on 2020 Census</u> <u>Redistricting Data</u>

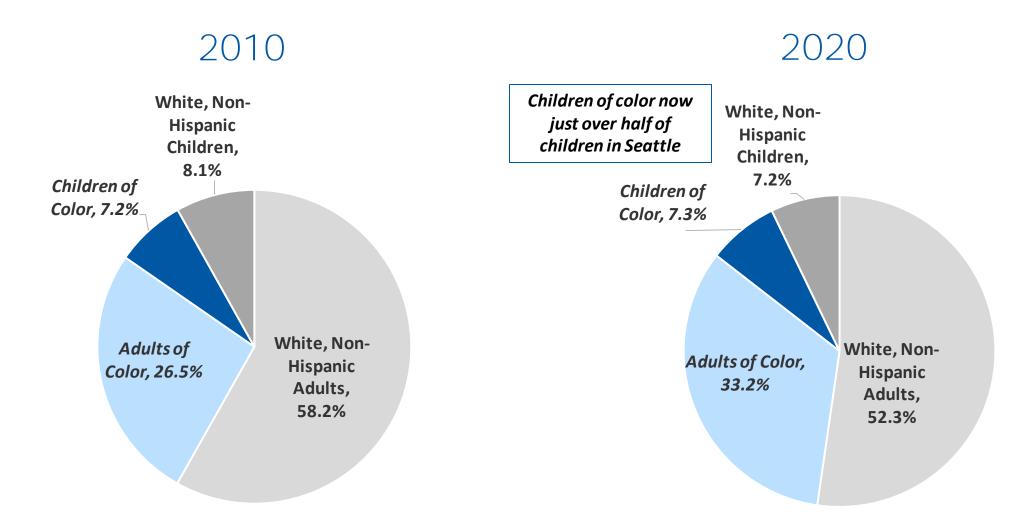
Marc Perry's presentation "Population Distribution and Change: 2010 to 2020"



Seattle's Racial and Ethnic Composition

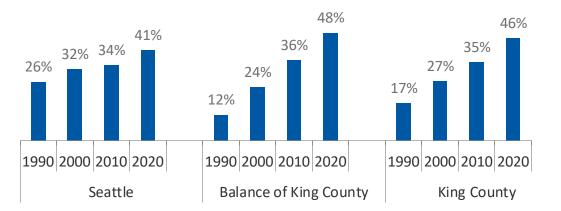


Seattle's Age and Racial/Ethnic Composition

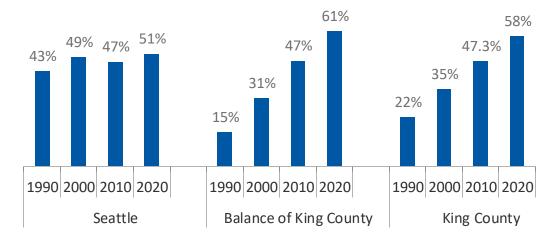


Comparisons: Seattle, balance of King County, King County overall

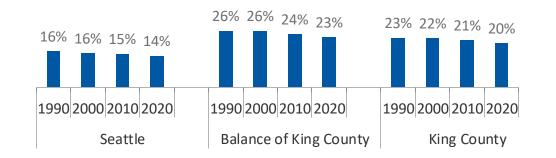
Persons of Color (As Share of Total Population)



Children of Color (As Share of Total Child Population)



Children (As Share of Total Population)



2010 to 2020 Growth Rates for Seattle's Overall Population and Basic Racial/Ethnic Groups

		2010 to 2020 Growth	2020 Population
	Total population	21.1%	737,015
	Non-Hispanic:		
	White	8.6%	438,168
	Black	6.6%	50,234
	Native American	-15.8%	3,268
People of Color	Asian	49.3%	124,696
01 C0101	Pacific Islander	-13.6%	1,941
	Two or more races	102.4%	53,672
	Hispanic/Latinx	50.2%	60,563
	People of Color	45.7%	298,847

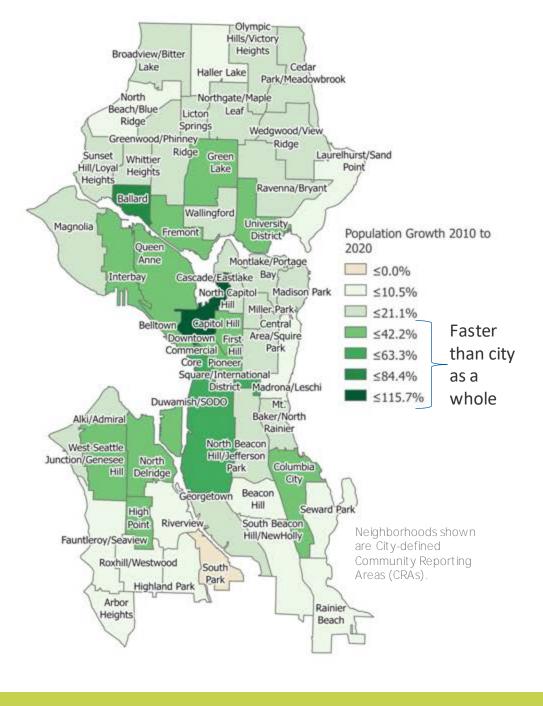
Rates of Population Growth from 2010 to 2020: Age Groups and broad Race/Ethnicity Groups

	2010 to 2020 Growth	2020 Population
Total population:	21.1%	737,015
Adult population:	22.3%	630,174
White, Non-Hispanic	8.8%	385,395
Adults of Color	52.0%	244,779
Child population:	14.3%	106,841
White, Non-Hispanic	6.7%	52,773
Children of Color	22.8%	54,068


Population Growth from 2010 to 2020 Fastest—Downtown and nearby; Slowest—

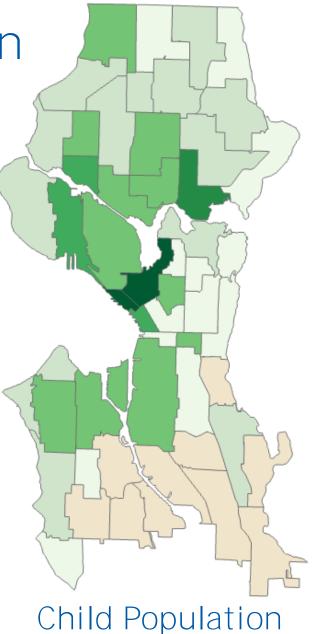
farther from the city's center

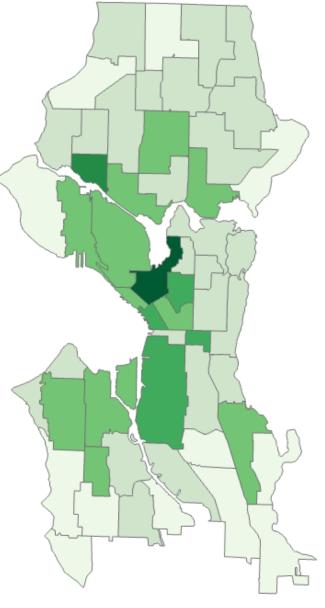
	2010 to 2020 Growth	2020 Population
Fastest:		
Cascade/Eastlake	116%	29,182
Ballard	66%	11,191
Duwamish/SODO	53%	3,611
Judkins Park	46%	4,284
Downtown Core	43%	5,813
Slowest (or negative):		
Arbor Heights	5%	6,353
Seward Park	5%	9,687
Roxhill/Westwood	4%	12,877
South Beacon Hill/NewHolly	3%	15,037
South Park	-4%	3,707



Rate of Population Growth by Age from 2010 to 2020




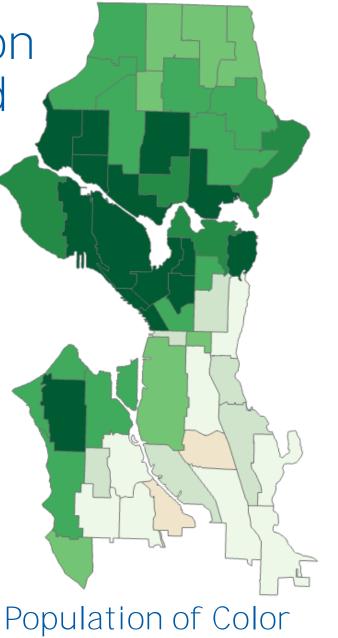


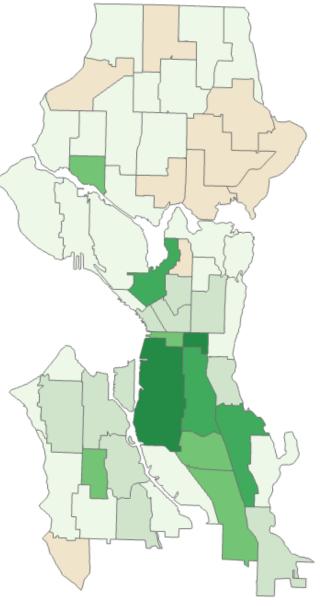


Adult Population

Rate of Population Growth, POC and White, from 2010 to 2020



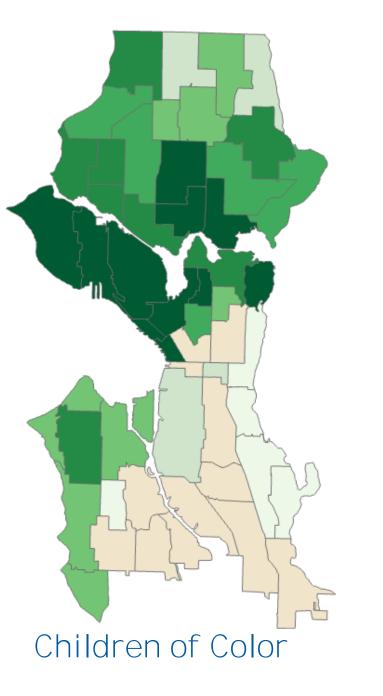


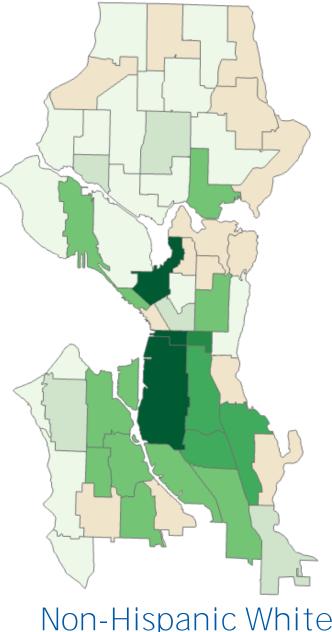


Non-Hispanic White

Rate of Child Population Growth from 2010 to 2020

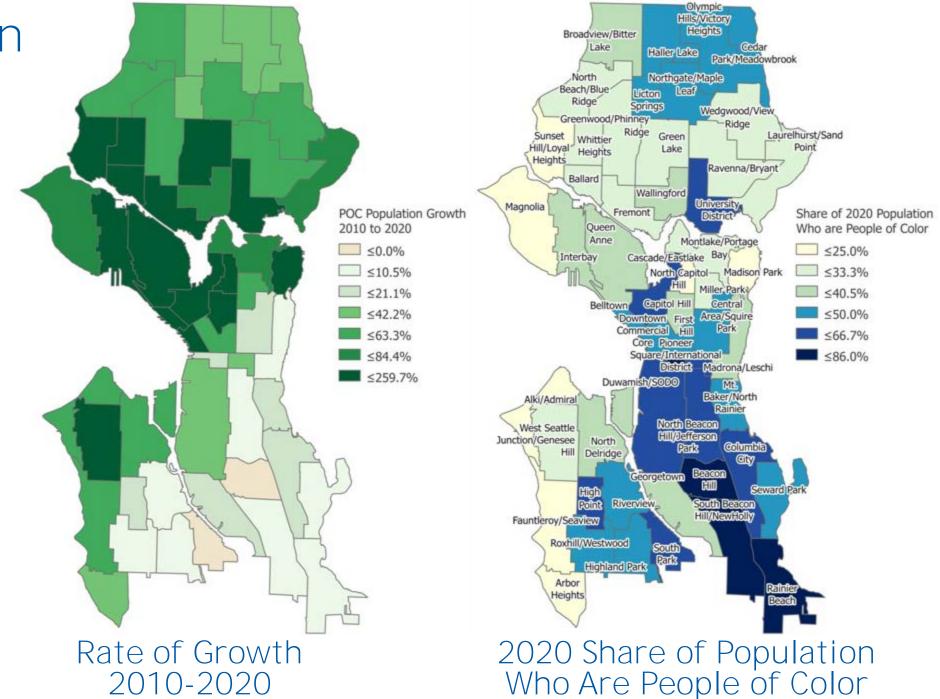






Non-Hispanic White Children

Population of Color



Challenges with interpreting data



- Non-response and skipped questions
- Limited follow-up and outreach to special populations
- COVID-related movement
- Differential privacy



Validating the Data


- Limited data to validate specific causes
- Working and sharing with partners
 - Office of Financial Management
 - State Data Centers
 - Community-based Organizations

Group Quarters Population Counted in 2020 Census

	Seattle	King County
Total group quarters population:	29,918	44,337
Institutional:	4,913	11,035
Correctional	1,013	2,734
Juvenile	191	468
Nursing	3,476	7,548
Other Institutional	233	285
Noninstitutional:	25,005	33,302
College	16,318	17,679
Military	204	204
Other Noninstitutional	<mark>8,483</mark>	<mark>15,419</mark>

Other non-Census Bureau sources of estimates of the population experiencing homelessness: per the King County Regional Homelessness Authority, <u>2020 Point in Time Count</u> for King County was <u>11,751</u>.

In the Census tabulations, the "noninstitutional group quarters" is where people experiencing homelessness are included (includes emergency and transitional shelters for people experiencing homelessness, soup kitchens, and targeted non-sheltered outdoor locations). However, this category also includes people in residential treatment centers, group homes, etc.



Links to Census Resources

Population & Demographics - OPCD | City of Seattle

- <u>2020 Decennial Census</u>: includes links to neighborhood and city-level data
- About Seattle Population & Households

Resources based on previous data, will be updating:

- <u>About Seattle: Race & Ethnicity</u> and <u>in-depth guide</u> for accessing disaggregated data for detailed race/ethnic groups
- <u>About Seattle: Housing</u> (will be updating with 2020 data).
 See also reports under <u>Housing Choices</u>
- Equitable Development Monitoring Program: Housing, Transportation, Education & Economy, and Neighborhood Change based on previous decennial Census and ACS data.

Demographics - King County

Open Data (enter "2020 Census" in search box on upper right to get most recent data):

- <u>SeattleGeoData</u>
- King County Open GIS

2020 Census - Office of Financial Management (wa.gov): includes

- <u>Redistricting Data in Excel and csv</u> for many geographies in WA
- Info about 2020 Census data quality and accuracy

U.S. Census Bureau:

- <u>2020 Census main page</u>
- <u>Decennial Census and American Community Survey data on</u> <u>data.census.gov</u>—<u>Video tutorials</u> (2020 Census Redistricting Data will be posted to this portal by 9/30/2021)



- I Love Census Data
 - Presentation, recording, and post-session info
 - We'll email you materials from today
 - Previous sessions—webpage under development (can also request from <u>elsa.batres-</u> <u>boni@seattle.gov</u>)
 - Find info and register for upcoming sessions

Contacts

Today's host and presenters

- Elsa Batres-Boni, Civic Engagement Strategic Advisor, City of Seattle Department of Neighborhoods (DON) <u>elsa.batres-</u> <u>boni@seattle.gov</u>
- Logan Drummond, Administrative Specialist, City of Seattle DON <u>logan.drummond@seattle.gov</u>
- Cherry Cayabyab, KAYA strategik <u>cherry@kayastrategik.com</u>

- Diana Canzoneri, Demographer & Strategic Advisor, City of Seattle Office of Planning & Community Development <u>diana.canzoneri@seattle.gov</u>
- Rebeccah Maskin, Demographic Planner, King County Office of Performance, Strategy and Budget <u>rmaskin@kingcounty.gov</u>

Additional contacts and collaboration:

 Shuxuan Zhou, Senior Researcher, City of Seattle Office for Civil Rights <u>shuxuan.zhou@seattle.gov</u>

What else? How did we do?







Thank you

See you next time



Providence Kamana Song writer/ producer/interpreter

Youth Program Manager of the Congolese Integration Network. A Trusted Community Messenger for the 2020 Census Member of the former Washington Census Alliance now <u>Washington Community Alliance</u>