
### **EXISTING SITE PLAN**



#### KEY

**1** GREEN LAKE PARK

2 SHELLHOUSE

**3** SMALL CRAFT CENTER**4** AQUATHEATER

5 GOLF COURSE

6 PARKING

7 WEST GREEN LAKE WAY N
8 GREEN LAKE TRAIL

## **PROJECT GOALS**

#### STEWARDSHIP

• Provide a safe and secure place for rowing and paddling programs through improved accessibility, building upgrades & seismic compliance

#### PROGRAMS


 Meet increased demand for public rowing and paddling programs through boat storage and program support spaces

#### ACCESS

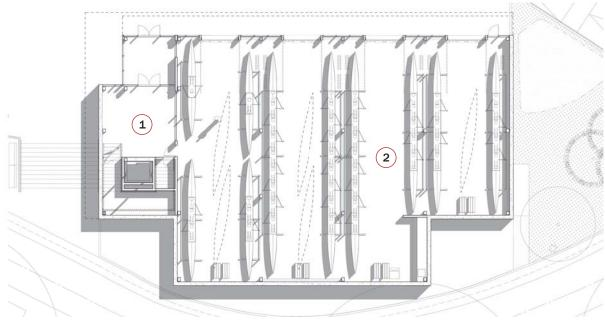
• Expand facilities to reach underserved populations and continue the legacy for "access for all" through accessible facilities

#### COMMUNITY

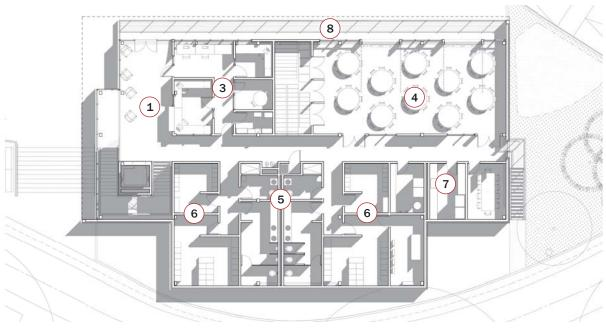
• Foster youth activities that promote teamwork, health and bonding and create more opportunities for the public to enjoy Green Lake



### **FLOOR PLANS**



LEVEL 1



LEVEL 2



- 1 LOBBY
- 2 BOAT STORAGE
- 3 OFFICE
- 4 MULTIPURPOSE
  - 5 LOCKER ROOMS
  - 6 RESTROOMS

- 7 KITCHEN/LAUNDRY/CONF
- 8 EXTERIOR DECK
- 9 BOAT STORAGE/FLEX SPACE
- 10 CANOE/KAYAK
- 11 NEW PIER

### LANDSCAPE



#### KEY

- 1 CIP CONCRETE RAMP WITH HANDRAILS 1:12 MAX SLOPE
- 2 CIP CONCRETE RAMP WITH HANDRAILS 1:12 MAX SLOPE
- 3 CIP CONCRETE PLANT-ING CURB
- 4 PEDESTRIAN-SCALE LIGHT FIXTURE
- 6 EXISTING TREES TO REMAIN
- 5 CRUSHED GRAVEL PATH 7 DROUGHT-TOLERANT GRASSES

8 BIORETENTION POND

- NT 9 BENCH
  - 10 OVERLOOK WITH GUARDRAIL





BIORETENTION

## **EXTERIOR ELEVATIONS**



**NORTH ELEVATION** 



**EAST ELEVATION** 



**SOUTH ELEVATION** 



**WEST ELEVATION** 



#### **3D VIEWS**

#### **NORTH ENTRY PLAZA**





#### WATERS EDGE





### **3D VIEWS**

#### PATH SIDE





#### FROM W GREEN LAKE WAY N



