

Smith Cove Park Public Meeting

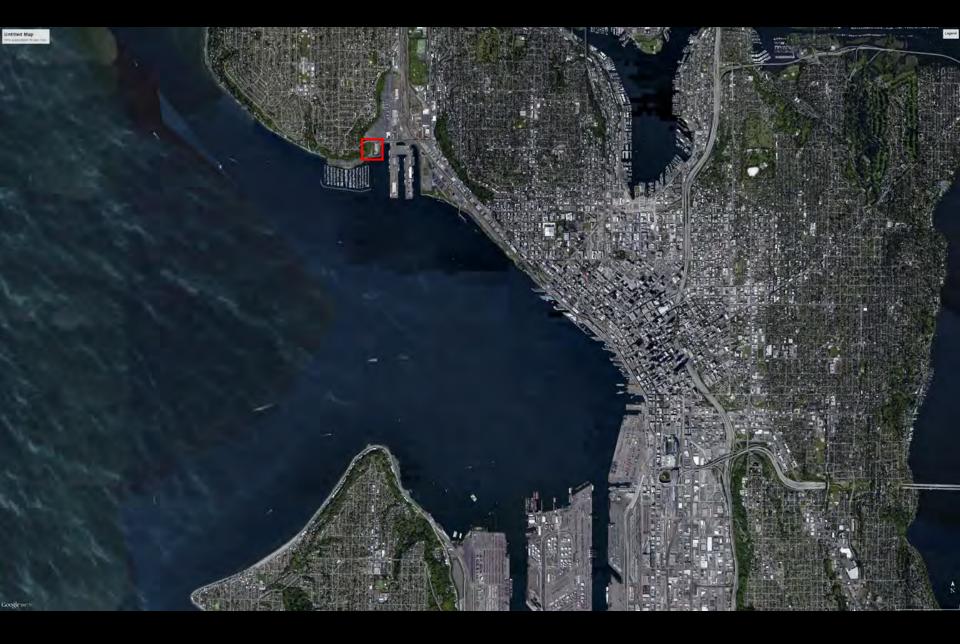
GGN

Project Schedule


Design: Fall 2016 to Winter 2017

Construction: 2018

Completion: Spring 2019









Site Connectivity




Current Project Construction Budget = \$3.9 million

Project Size = 9.5 acres

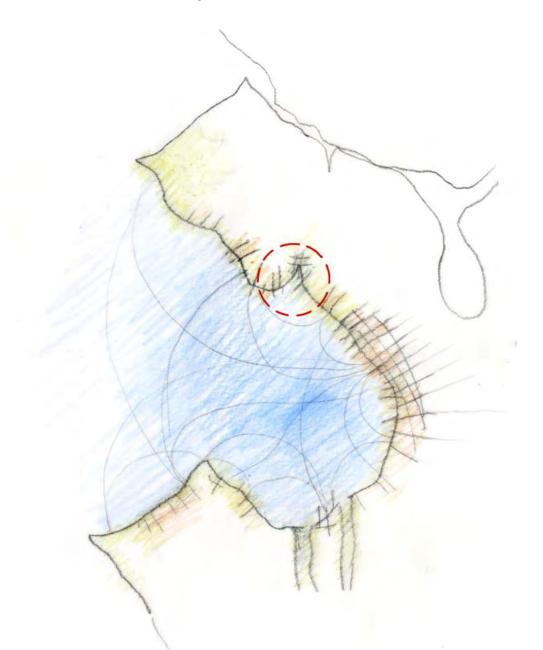
Park District Investment Initiatives: 4.6 Develop Smith Cove Park

Improvements funded through this initiative

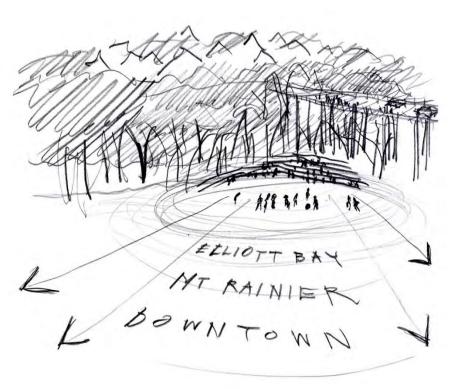
- Initiative 4.6 funding is expected to provide for improvements to sports field drainage and irrigation, some amount of shoreline work, infrastructure, and very basic park development.
- Initiative 4.7 funds maintenance of the new park beginning in 2017



Elliott Bay as our Central Park

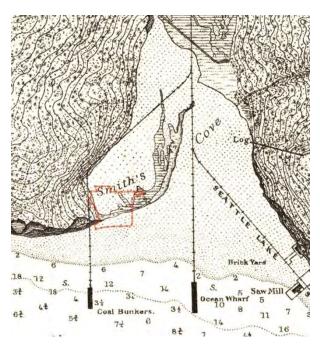


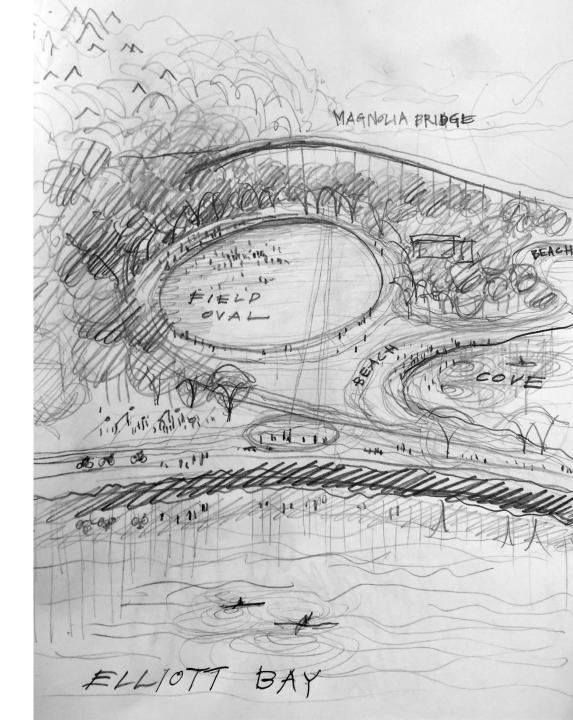












Estimated Construction Costs: Total Vision = \$29 to \$15 million

The Shell Cove

The Meadow Hill





Public Feedback

- Increase program on the east parcel
- Distribute costs (land shaping is not a priority)
- Increase program on the east parcel
- Off leash area location and size
- Restroom is not a priority; restroom is a priority
- Baseball, volleyball, and youth soccer are key
- Shoreline access is key
- Landscape and shoreline should not be jeopardized for a program-filled park

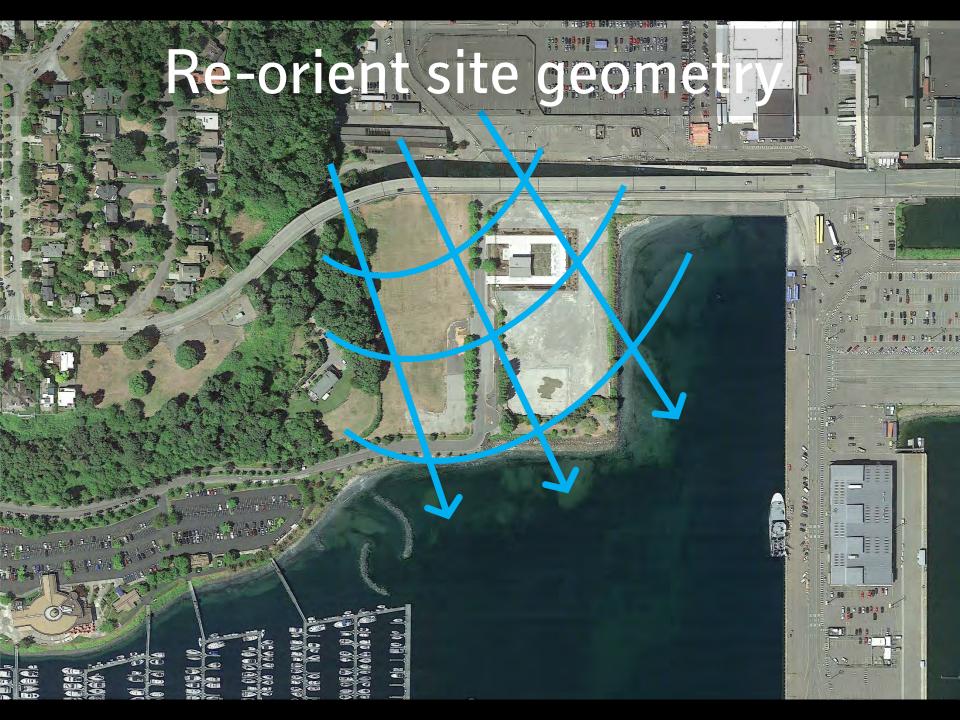
Seattle Design Commission Feedback

- Prioritize shoreline restoration in first phase
- Prioritize access and connectivity throughout the park and particularly to the shoreline
- Prioritize phasing and programming based on city-wide needs

Issue: Site has 2 halves

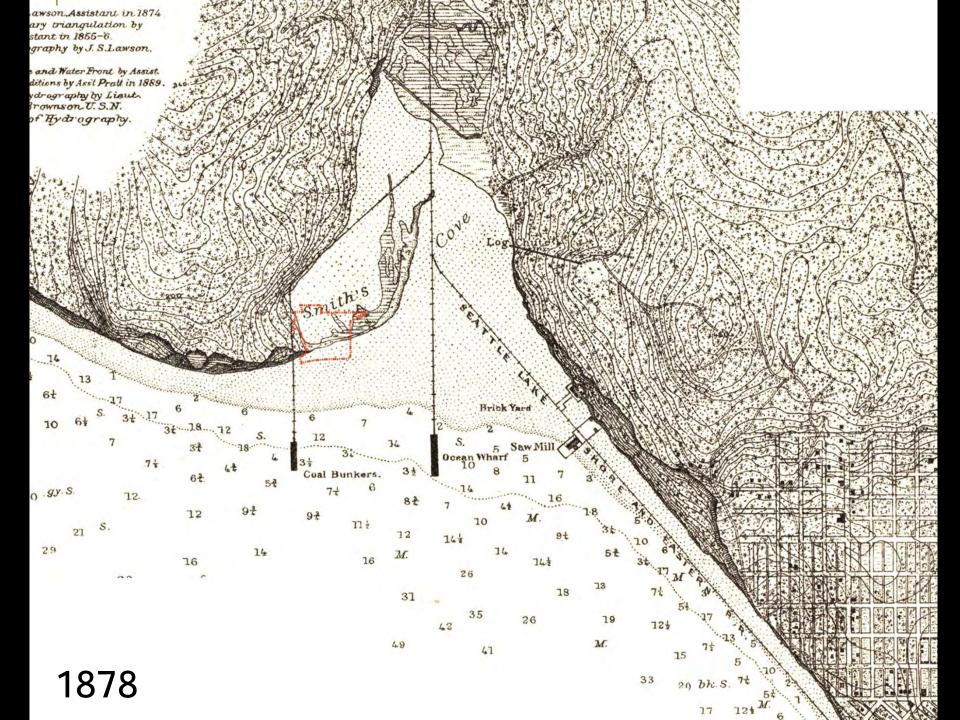















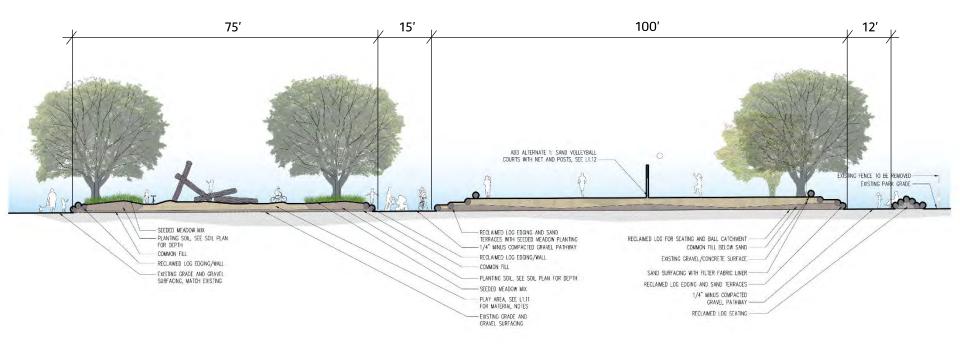








ELMAH. + FLO ON THE LOG - DAD POINTING











\$3.9 Million Plan-Sand Bar Kayak/Beach Access (ramp) Playground* (8,500 SF) Beach stair* Sand Beach (17,000 SF) * Either playground or beach stair can be built within \$3.9 M budget.

\$3.9 Million Plan-Sand Bar Kayak/Beach Access (ramp) Playground* (8,500 SF) Beach stair* Sand Beach (17,000 SF) * Either playground or beach stair can be built within \$3.9 M budget.





Elliott Bay Beach











Improved Shoreline Access










Improved Shoreline Access















\$3.9 M Plan for Sand Bar includes:

- Parking and ADA improvements to provide access to shoreline
- Ramp to shoreline
- Either 8,000 SF play area with log play structure or stair access to beach
- 17,000 SF sand beach for volleyball, picnicking, seating and play
- Walking/jogging trails
- Painted crosswalks




















\$3.9 M Plan for Grove includes:

- Shade tree canopy
- Native meadow planting
- 10,000 SF youth pump track
- 10,000 SF bioretention to meet Seattle Stormwater Code
- Walking/jogging trails













photos by Coach Roy

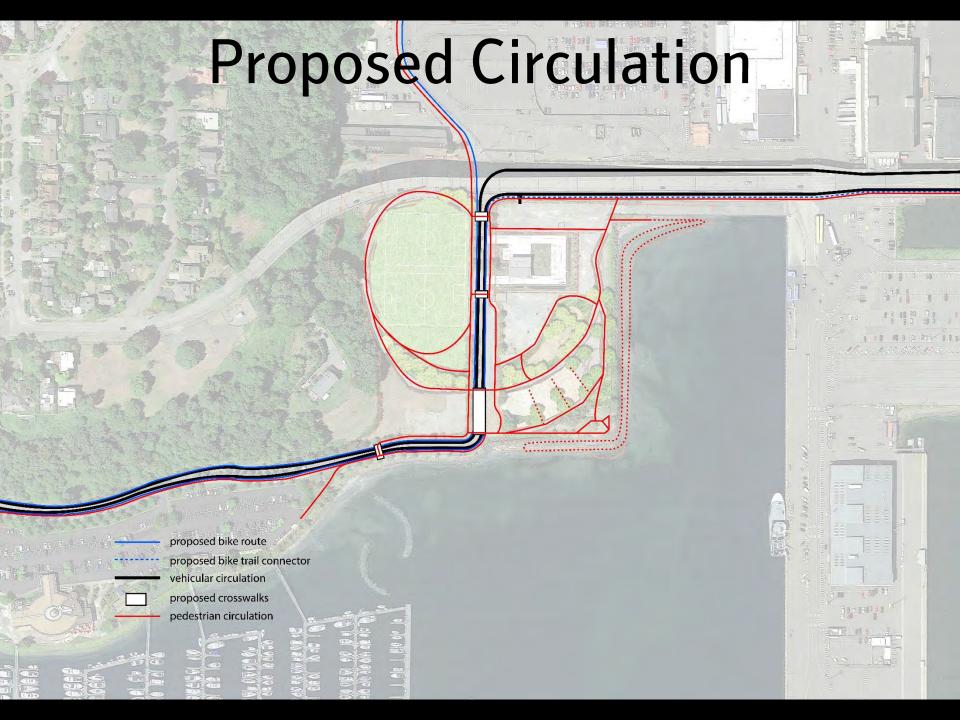






\$3.9 M Plan for Central Lawn includes:

- Natural turf field for youth soccer and all-purpose recreation
- Parking for food trucks
- Drinking fountain and utilities for future restroom
- 1/4 mile loop trail
- Painted crosswalks





What to build first?

Scenario 1: Program Spread







Scenario 2: Shore First





