MAPLE WOOD PLAYFIELD WELCOME! | Bienvenidos | 欢迎 | chào mừng | soo dhawow



PROJECT OBJECTIVES | 项目目标 | OBJETIVOS DEL PROYECTO MỤC TIÊU DỰ ÁN | UJEEDDOOYINKA MASHRUUCA

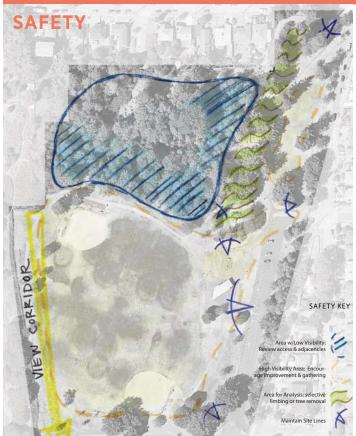








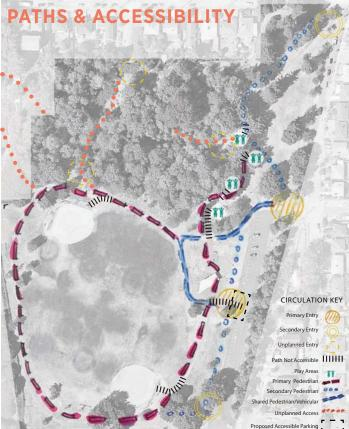
SITE ANALYSIS | 动线&出入口 | ANÁLISIS DEL LUGAR PHÂN TÍCH TRANG WEB | FALANQAYNTA GOOBTA



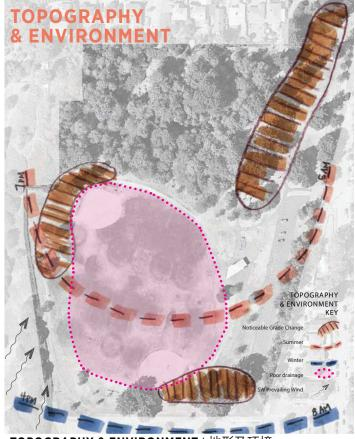
SAFETY (CPTED) I 安全 SEGURIDAD I SỰ AN TOÀN I AMMAANKA



VEGETATION I 植被 I VEGETACIÓN I THẨM THỰC VẬT DHIRTA

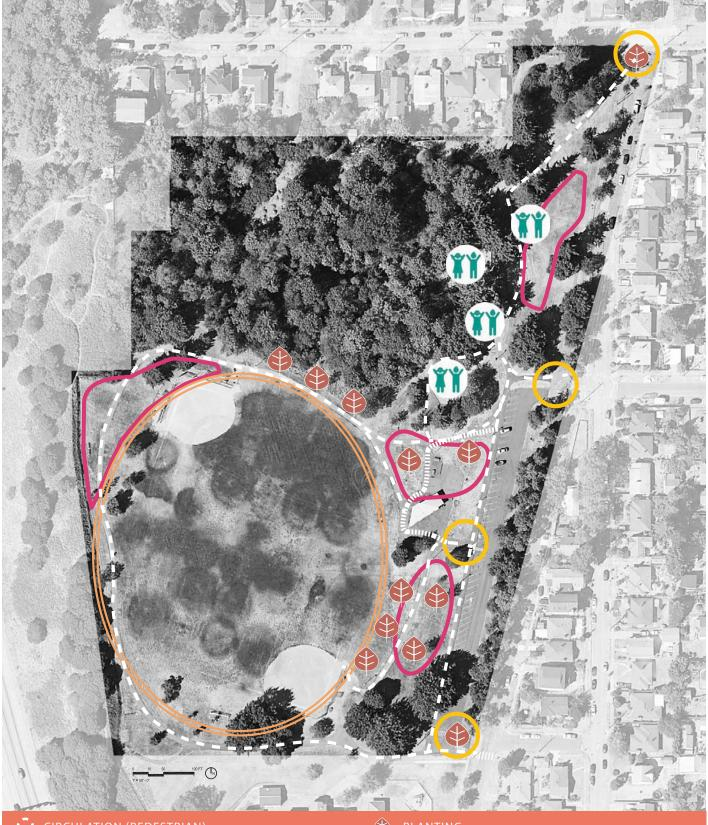


PATHS + ACCESSIBILITY | 动线&出入口 | CIRCULACIÓN VÒNG TUẦN HOÀN | XIRIIRKA



TOPOGRAPHY & ENVIRONMENT I 地形及环境
TOPOGRAFÍA Y EL MEDIO AMBIENTE
ĐỊA HÌNH VÀ MÔI TRƯỜNG

OPPORTUNITIES MAP | 机会场地图 | MAPA DE OPORTUNIDADES BẢN ĐỒ CƠ HỘI | KHARIIDADAHA FURSADAHA





SHARED CIRCULATION (VEHICULAR + PEDESTRIAN)







FIELD | 场地 | CAMPO CÁNH ĐỒNG | DUURKA


























ACTIVITY | 活动 | ACTIVIDAD HOẠT ĐỘNG | WAXQABADKA


























GATHERING | 聚会场所 | THU THẬP | REUNIÓN | URURINTA



| PLAY | JUEGO | 游乐场 | CHƠI | GELI


























⇔ PLANTING | PLANTAS | 植物 | CÂY | GEEDAHA

